June 18, 2015

Ms. Anne Wallace, AICP, Associate ASLA Project Manager City of Knoxville 400 Main Street, Suite 655 Knoxville, TN 37902

Re:

Supreme Court Building Phase I Environmental Site Assessment Report

617 Cumberland Avenue Knoxville, Tennessee 37902

Dear Ms. Wallace:

Please find enclosed the Phase I Environmental Site Assessment for the Old Supreme Court Building in Knoxville, Tennessee. Recommendations for the Phase II Investigation that is currently awaiting contract approval are included in the report.

Quantum Environmental & Engineering Services, LLC (QE2) appreciates the opportunity to perform this work for the City of Knoxville. Please feel free to contact me or Jessica Lindbom at (865) 689-1395 if you have questions or comments.

Sincerely,

Helen S. Hennon, P.E.

Vice President

c: Bob Whetsel, CoK (letter only)

QE2 Project File 501172

Phase I Environmental Site Assessment

SITE:

Old Supreme Court Building 617 Cumberland Avenue Knoxville, Knox County, Tennessee 37902 Map 94, Parcels 11, 12, 13, 14, and 15

PHASE I ENVIRONMENTAL SITE ASSESSMENT

SITE:

Old Supreme Court Building 617 Cumberland Avenue Knoxville, Tennessee 37902

Knox County, Tennessee Map 94, Parcels 11, 12, 13, 14, and 15

Prepared For:

Ms. Anne Wallace
City of Knoxville,
Office of Redevelopment
400 Main Street, Suite 655
Knoxville, Tennessee 37902

Prepared by:

Quantum Environmental & Engineering Services, LLC

126 Dante Road

Knoxville, Tennessee 37918

QE2 Project Number: 501154

TABLE OF CONTENTS

1.0	L.O EXECUTIVE SUMMARY				
2.0	INTR	ODUCTION	4		
	2.1	Purpose	4		
	2.2	Detailed Scope of Services	5		
	2.3	Significant Assumptions	5		
	2.4	Limitations and Exceptions	5		
	2.5	Special Terms and Conditions	5		
	2.6	User Reliance	5		
3.0	SITE	DESCRIPTION	5		
	3.1	Location and Legal Description	5		
	3.2	Site and Vicinity General Characteristics	6		
	3.3	Current Use of the Property	6		
	3.4	Descriptions of Structures, Roads, Other Improvements on the Site	6		
	3.5	Current Uses of the Adjoining Properties	6		
4.0	USER	PROVIDED INFORMATION	7		
	4.1	Title Records	7		
	4.2	Environmental Liens or Activity and Use Limitations	7		
	4.3	Specialized Knowledge	7		
	4.4	Commonly Known or Reasonably Ascertainable Information	7		
	4.5	Valuation Reduction for Environmental Issues	7		
	4.6	Owner, Property Manager, and Occupant Information	8		
	4.7	Reason for Performing Phase I			
	4.8	Other	8		
5.0	RECO	RDS REVIEW	8		
	5.1	Standard Environmental Records Sources	8		
	5.2	Additional Environmental Record Sources	9		
	5.3	Physical Setting Source(s)	. 10		
	5.4	Historical Use Information on the Property	. 11		
		5.4.1 Ownership Records	. 11		
		5.4.2 Aerial Photographs	. 12		
		5.4.3 City Directories	. 13		
		5.4.4 Sanborn Maps	. 15		
		5.4.5 Historic Topographical Maps	. 17		
	5.5	Historical Use Information on Adjoining Properties	. 18		

6.0	SITE R	ECONNAISSANCE	. 18
	6.1	Methodology and Limiting Conditions	. 18
	6.2	General Site Setting	. 18
	6.3	Exterior Observations	. 18
	6.4	Interior Observations	. 19
7.0	INTER	VIEWS	. 20
	7.1	Interview with Owner	. 20
	7.2	Interview with Site Manager	. 20
	7.3	Interviews with Occupants	. 20
	7.4	Interviews with Local Government Officials	. 20
	7.5	Interviews with Others	. 21
8.0	FINDIN	NGS AND OPINIONS	. 21
9.0	CONCL	USIONS	. 23
10.0	DEVIA	TIONS	. 23
11.0	ADDIT	IONAL SERVICES	. 23
12.0	REFER	ENCES	. 23
13.0	SIGNA	TURE(S) OF ENVIRONMENTAL PROFESSIONAL(S)	. 24
14.0	APPEN	IDICES	
	14.1	Site (Vicinity) Map	
	14.2	Site Plan	
	14.3	Site Photographs	
	14.4	Historical Research Documentation	
	14.5	Regulatory Records Documentation	
	14.6	FEMA Flood Map and the USDA-NRCS Web Soil Survey	
	14.7	Site Reconnaissance Checklist and Interview Documentation	
	14.8	Special Contractual Conditions between User and Environmental Professional	
	14.9	Qualification(s) of the Environmental Professional(s)	
	14.10	User Questionnaire	
	14.11	Additional Information	

1.0 EXECUTIVE SUMMARY

On June 9, 2015, Quantum Environmental & Engineering Services, LLC (QE2) conducted a site visit in support of a Phase I Environmental Site Assessment (ESA) of the Old Supreme Court Building (Site) located at 617 Cumberland Avenue in Knoxville, Knox County, Tennessee. The Site is identified as Parcels 11, 12, 13, 14, and 15 of Knox County Tax Map 94. The property owner is recorded as the State of Tennessee. Previous owners and parcels that comprise the Site are identified as: State of Tennessee Supreme Court Property, Pure Oil of Ohio, L. Burgess, C. Bentley, Church-Henley Co. Inc., P.H. McGinnis, Dr. L Caylor, and State of Tennessee (Arnold Hotel Property). Pure Oil of Ohio is indicated at the location of a gasoline filling station found in a historic Sanborn map located in the southwest corner of the Site property. The former gasoline filling station owned by Pure Oil of Ohio is considered a recognized environmental condition (REC).

This Phase I ESA was performed in accordance with QE2 proposal number 2015-048, and in general accordance with the consensus document known as ASTM E 1527-13, a guide for conducting Environmental Site Assessments and ASTM Standard E2600-10, Standard Guide for Vapor Encroachment Screening on property involved in real estate transactions.

The Site is comprised of an approximate 2.0-acre tract of land that has been improved with a six-story (plus a penthouse) approximate 68,000 square foot, cinderblock and brick building that was historically developed as the State Supreme Court facility. The Site has been vacant since approximately 2007. The Site is also improved with a small guard shack, associated asphalt-paved driveway and parking areas, and landscaping.

A cursory summary of findings is provided below. However, details are not included or fully developed in this section, and the report must be read in its entirety for a comprehensive understanding of the items contained herein.

• According to reviewed historical information, the Site was densely developed as residential from at least 1890 until sometime in the 1950s, when most of the former residential structures were replaced with large commercial buildings. The Site continued to develop until sometime prior to 1992 when it was solely the Supreme Court Building with associated parking. Based on a review of the Sanborn maps and city directories, a gasoline filling station was indicated at 716-720 Henley Street, on the southwest corner of the Site in the 1950 and 1968 Sanborn maps. The locations of any underground storage tanks (USTs) are not indicated. The presence of the filling station and the potential for underground storage tanks or groundwater/soil contamination is a REC. It is recommended that further

Page 1

investigation be conducted at the Site to evaluate the presence of remaining USTs and any potential contamination from this facility.

- The Site was identified in the Environmental Data Resources, Inc. (EDR) regulatory report on the EPA FINDS database. According to a representative with Knox County Air Quality Management, the Site was historically the location of an ambient air monitoring station. The monitoring station was moved to the new Supreme Court building when the Old Supreme Court building was closed. The Old Supreme Court building is also equipped with an incinerator in the basement. This incinerator may have historically had an air emissions permit; however, it was not listed on the EDR report and there was not one on file in the EPA Envirofacts database. According to the EPA Envirofacts database, FRS Facility Detail Report, the Site is listed as an Air Monitoring Site. The FRS Facility Detail Report is included in Appendix 14.11. The listing of the Site on the FINDS database is not considered a REC.
- A total of forty-one additional facilities were listed in the EDR report (some facility addresses were listed more than once). Based on distance, assumed groundwater flow direction in the area of the Site, current status, and/or topographic gradient from the Site, none of the identified facilities appear to be a REC or a Vapor Encroachment Concern (VEC) to the Site. A complete list of the identified facilities is located in the EDR Radius Map Report in Appendix 14.5. Additionally, EDR reported nine unmapped (orphan) facilities. None of the listed facilities were observed to be adjacent or nearby to the Site during the Site reconnaissance and are not considered a REC.
- During the review of City Directories and Sanborn maps, several filling stations were identified on adjacent properties. One facility was identified to the northwest, two facilities to the north, one facility to the south, and two facilities to the west, across Henley Street. Although no physical evidence or historical record of contamination release was noted during the current assessment, contamination may have migrated from these facilities and impacted the Site, constituting a REC. The adjacent locations have been redeveloped, and are now mostly occupied by large multi-story structures with deep foundations. During the construction of the large structures, any existing USTs and associated contamination would likely have been removed or assessed. The possibility of contamination on the Site from these former off site filling stations is low, however further investigation would be necessary to confirm or deny any impacts to the Site.
- No exterior above-ground storage tanks were observed during the Site reconnaissance.
 Based on a previous Hazardous Materials Screening Report by QE2 dated September 19, 2012; an underground storage tank (UST) of unknown capacity is located behind the building (north side) near the bay door. According to the previous report, the UST of

unknown capacity was observed with 2 feet of remaining diesel product (approximately 200-300 gallons). An unmarked access port was observed in this area and it is assumed to be the access for the UST. This is considered a REC.

QE2 has performed a *Phase I Environmental Site Assessment* in conformance with the scope and limitations of ASTM Practice E 1527-13 and ASTM Standard E2600-10, Standard Guide for Vapor Encroachment Screening for the Old Supreme Court Building located at 617 Cumberland Avenue in Knoxville, Tennessee. Any exceptions to, or deletions from, this practice are described in Section 10.0 of this report. <u>This assessment has revealed evidence of *RECs* in connection with the property.</u>

Based on the date of construction of the Site building and a review of the previous *Hazardous Materials Screening Report*, several building materials were found to contain or are assumed to be asbestos-containing materials (ACMs). It is recommended that a comprehensive hazardous materials survey and sampling event be conducted to ensure the environmentally compliant handling and disposal of all hazardous or special wastes, in accordance with all State, and Federal regulations, if renovation or demolition is planned.

2.0 INTRODUCTION

Quantum Environmental & Engineering Services, LLC (QE2) conducted a Phase I Environmental Site Assessment (ESA) of the Old Supreme Court Building (Site) located at 617 Cumberland Avenue, Knoxville, Tennessee. The work was authorized by Ms. Anne Wallace of the City of Knoxville, Office of Redevelopment, in accordance with proposal #2015-048. The Site reconnaissance for the Phase I ESA was performed on June 9, 2015.

2.1 PURPOSE

The purpose of this assessment was to identify, to the extent possible, Recognized Environmental Conditions (RECs) in connection with the Site in support of a potential real estate transaction. This Phase I ESA was prepared in accordance with American Society of Testing and Materials (ASTM) Standard E 1527-13 Standard Practice for Environmental Site Assessments: Phase I Environmental Site Assessment Process and ASTM Standard E2600-10, Standard Guide for Vapor Encroachment Screening on property involved in real estate transactions. Phase I ESAs are conducted for parcels of real estate with respect to the range of contaminants within the scope of the Comprehensive Environmental Response, Compensation and Liability Act (CERCLA), and petroleum products. The practice for conducting Phase I ESAs, defined in ASTM E 1527-13, is intended to permit a user to satisfy one of the requirements to qualify for the innocent landowner, contiguous property owner, or bona fide prospective purchaser limitations on CERCLA liability or landowner liability protections (LLPs): that is, the practices that constitute "all appropriate inquiry into the previous ownership and uses of the property consistent with good commercial or customary practice" as defined at 42 USC §9601(35)(B). An evaluation of business environmental risk associated with a parcel of commercial real estate may necessitate investigation beyond that identified in ASTM E 1527-13.

The term *recognized environmental condition* (REC) is defined in the ASTM standard as the presence or likely presence of any hazardous substances or petroleum products on a property under conditions that indicate an existing release, a past release, or a material threat of a release into structures on the property or into the ground, ground water, or surface water of the property. The term includes hazardous substances or petroleum products even under conditions in compliance with laws. The term is not intended to include *de minimis* conditions that generally do not present a threat to human health or the environment and that generally would not be the subject of an enforcement action if brought to the attention of appropriate government agencies. The term *material threat* is defined as a physically observable or obvious threat which is reasonably likely to lead to a release, such as visible damage to a petroleum storage tank.

2.2 DETAILED SCOPE-OF-SERVICES

The following activities were conducted as part of this Phase I ESA:

- review of historical Site use information,
- review of physical and environmental data sources for the Sites and surrounding areas,
- Site reconnaissance of the Site and surrounding properties,
- interviews with the owner and local government officials, and
- report preparation.

2.3 SIGNIFICANT ASSUMPTIONS

No significant assumptions are required for the Site.

2.4 LIMITATIONS AND EXCEPTIONS

This Phase I ESA details the conditions at the Site observed on June 9, 2015, the date of the Site reconnaissance, and may not represent conditions at another time.

2.5 SPECIAL TERMS AND CONDITIONS

This report presents the findings of this assessment based on items normally addressed in a Phase I ESA. Our conclusions are based on public and private information regarding the Site and adjacent properties, information obtained from owner representative interviews (assumed to be accurate but not independently verified), and on our experience. QE2 does not represent that the Sites are free of environmental degradation beyond that actually identified during this assessment.

2.6 USER RELIANCE

Use of this document is authorized for the City of Knoxville.

3.0 SITE DESCRIPTION

3.1 LOCATION AND LEGAL DESCRIPTION

The Site is located at 617 Cumberland Avenue in Knoxville, Tennessee. Appendix 14.1 contains a Site Vicinity Map. Appendix 14.2 contains a Site Plan depicting the location and approximate boundaries of the Site. The Site is identified as Parcels 11, 12, 13, 14, and 15 of Knox County Tax Map 94. Based on information researched, the property is approximately 2.0 acres in size. Copies of the current Property Map and Details Reports from KGIS.org as well as available deeds are provided in Appendix 14.4.

3.2 SITE AND VICINITY GENERAL CHARACTERISTICS

The Site is located in a predominantly commercial area of Knoxville. The Site is bordered to the north by West Church Avenue followed by the UT Conference Center and the Hilton Hotel to the northeast. The Site is bordered by Locust Street to the east followed by the Duncan Federal Building. The Site is bordered to the south by Cumberland Avenue with law offices and the Medical Arts Building (a mixed residential/commercial retail building) with the post office and the State Supreme Court to the southeast. To the west of the Site is Henley Street followed by the Knoxville Convention Center.

3.3 CURRENT USE OF THE PROPERTY

The Site is currently vacant. According to Mr. Bryan Bathon, Property Manager with Jones Lang LaSalle, the building has been vacant since 2007. Prior to that time, the Site was the State Supreme Court building and also housed the Tennessee Bureau of Investigation (TBI) and other State offices. See Section 7.1 for additional information regarding past usage at the Site.

3.4 DESCRIPTION OF STRUCTURES, ROADS, OTHER IMPROVEMENTS ON THE SITE (INCLUDING HEATING AND COOLING SYSTEM, SEWAGE DISPOSAL, SOURCE OF POTABLE WATER)

The building onsite is an approximate 2.0-acre tract of land that has been improved with one multi-story office structure built in 1952. The structure is a combination of the 2-story Supreme Court wing and a 6-story office tower (plus basement and mechanical penthouse). The building is constructed of painted cinderblock, brick, and cement walls with marble accents. A ballasted membrane roof is located on the building. The interior of the structure is finished with plaster walls, plaster ceilings, painted drywall and joint compound, and wood paneling. The floors are finished with vinyl floor tile, carpet, and painted or bare concrete. The building was heated and cooled by a boiler/chiller loop system that is no longer in service and is mounted in the basement and on the roof of the Supreme Court wing. The remainder of the property consists of concrete- and asphalt-paved parking areas and landscaping.

Utility services including water, natural gas, and sewer are available through the Knoxville Utility Board (KUB).

3.5 CURRENT USES OF THE ADJOINING PROPERTIES

The Site is located in a primarily commercial area of downtown Knoxville, Tennessee. The current use of adjacent properties is described below.

Adjacent Properties

North	West Church Avenue with the UT Conference Center further north and a Hilton Hotel to the northeast.
East	Locust Street with the Duncan Federal Building beyond.
South	Cumberland Avenue with law offices and the Medical Arts Building (mixed residential/commercial retail) with the post office and the State Supreme Court building to the southeast.
West	Henley Street followed by the City of Knoxville Convention Center.

Based on the current use of the adjoining properties, no RECs were identified.

4.0 USER PROVIDED INFORMATION

Ms. Anne Wallace of the City of Knoxville, Office of Redevelopment, completed the User Questionnaire provided in Appendix 14.7.

4.1 TITLE RECORDS

Some title history records from the Knox County Property Assessor's Office were retrieved from electronic Owner Card information available on the Knoxville GIS (KGIS) website. According to the reviewed information, the Site is currently owned by the State of Tennessee. This information is discussed further in Section 5.4.1.

4.2 ENVIRONMENTAL LIENS OR ACTIVITY AND USE LIMITATIONS

Ms. Wallace had no knowledge of any environmental liens or activity and use limitations for the Site.

4.3 SPECIALIZED KNOWLEDGE

Ms. Wallace did not have specialized knowledge or experience regarding the Site.

4.4 COMMONLY KNOWN OR REASONABLY ASCERTAINABLE INFORMATION

According to Ms. Wallace, the Site was developed for the State Supreme Court in Knoxville Tennessee and the associated offices used for state employees. The property has been vacant since the court moved into other facilities.

4.5 VALUATION REDUCTION FOR ENVIRONMENTAL ISSUES

Ms. Wallace indicated that the purchase price for the property reasonably reflects the fair market value.

4.6 OWNER, PROPERTY MANAGER, AND OCCUPANT INFORMATION

According to information reviewed though the Knox County Property Assessors office, the current owner is the State of Tennessee. The Site representative is Mr. Ron Laws, property manager with Jones Lang LaSalle.

4.7 REASON FOR PERFORMING PHASE I

This Phase I ESA was conducted to identify RECs, and to fulfill the all appropriate inquiries portion of the Code of Federal Regulations, Title 40 (40 CFR), Part 312 "Standards and Practices for All Appropriate Inquiry", as part of the requirements to qualify for the Landowner Liability Protection (LLP) offered by the Small Business Liability Relief and Brownfields Revitalization Act of 2001. This Phase I ESA is in support of a potential property purchase/loan.

4.8 OTHER

No previous Phase I ESAs for the Site were provided for review. However, a previous *Hazardous Materials Screening Report* for the Old Supreme Court Building conducted by QE2, dated September 19, 2012 was reviewed. This report is discussed further in Section 5.2.

5.0 RECORDS REVIEW

5.1 STANDARD ENVIRONMENTAL RECORD SOURCES

QE2 employed Environmental Data Resources, Inc. (EDR), located in Milford, Connecticut, to conduct an environmental record review for this Phase I ESA. This review included a search of available environmental records for the Site. A copy of the full EDR Radius Map report is located in Appendix 14.5. A description of these databases is provided in the EDR report. They include facilities that are or were known to conduct or have conducted environmentally regulated activities involving hazardous substances or petroleum products. The following databases were reviewed by EDR for listed records/properties near the Site:

•	NPL	•	AST	•	FUDS
•	Proposed NPL	•	INDIAN UST	•	CONSENT
•	NPL LIENS	•	ENG CONTROLS	•	ROD
•	Delisted NPL	•	INST CONTROL	•	UMTRA
•	CERCLIS	•	INDIAN VCP	•	MINES
•	CERC-NFRAP	•	VCP	•	TRIS
•	CORRACTS	•	BROWNFIELDS	•	TSCA
•	RCRA TSDF	•	US BROWNFIELDS	•	FTTS
•	RCRA-LQG	•	ODI	•	HIST FTTS
•	RCRA-SQG	•	Debris Region 9	•	SSTS
•	RCRA-CESQG	•	INDIAN ODI	•	ICIS
•	US ENG CONTROLS	•	US CDL	•	PADS

•	US INST CONTROL •	PRIORITYCLEANERS		MLTS
•	ERNS •	CDL	•	RADINFO
•	SHWS	HIST UST	•	FINDS
•	SWF/LF ●	LIENS 2	•	RAATS
•	LUST •	LUCIS	•	DRYCLEANERS
•	LUST TRUST •	HMIRS	•	NPDES
•	LUST_JO •	SPILLS	•	AIRS
•	HIST_LUST CO ●	RCRA-NonGen	•	INDIAN RESERV
•	INDIAN LUST •	DOT OPS	•	SCRD Drycleaners
•	UST •	DOD	•	EDR Historical Auto Stations
•	Manufactured Gas Plants ●	EDR Historical Cleaners	•	Coal Ash EPA
•	FEMA UST •	Coal Ash DOE		

The Site was identified in the Environmental Data Resources, Inc. (EDR) regulatory report on the EPA FINDS database. According to a representative with Knox County Air Quality Management, the Site was historically the location of an ambient air monitoring station. The monitoring station was moved to the new Supreme Court Building when the old Supreme Court building was closed. The old Supreme Court building is also equipped with an incinerator in the basement. This incinerator may have historically had an air emissions permit; however, it was not listed on the EDR report and there was not one on file in the EPA Envirofacts database. According to the EPA Envirofacts database, FRS Facility Detail Report, the Site is listed as an Air Monitoring Site. The listing of the Site on the FINDS database is not considered a recognized environmental condition (REC). A copy of the FRS Facility Detail Report is included in Appendix 14.11.

A total of forty-one additional facilities were listed in the EDR report (some facility addresses were listed more than once). Based on distance, assumed groundwater flow direction in the area of the Site, current status, and/or topographic gradient from the Site, none of the identified facilities appear to be a REC or a Vapor Encroachment Concern (VEC) to the Site. A complete list of the above identified facilities is located in the EDR Radius Map Report in Appendix 14.5.

EDR reported nine unmapped (orphan) facilities. None of the listed facilities were observed to be adjacent or nearby to the Site during the Site reconnaissance and are not considered a REC. The unmapped facilities are provided in the EDR Report in Appendix 14.5.

5.2 ADDITIONAL ENVIRONMENTAL RECORD SOURCES

A previous *Hazardous Materials Screening Report* for the Old Supreme Court Building conducted by QE2, dated September 19, 2012 was reviewed. According to the previous report, assumed and known asbestos containing materials were identified at the Site including thermal

system insulation (TSI) on boilers and steam/air ducting, pipes and fittings, roofing materials, and vinyl floor tile and associated mastics. Other hazardous materials that were identified in the report included small containers of oils and lubricants, electrical equipment, cleaning supplies, and Freon. The report identified an UST of unknown capacity with two feet of remaining diesel product (approximately 200-300 gallons), located behind the building near the bay door. Finally, the report stated bird droppings are common on the top floor of the Office wing and mold growth from roof leaks and water damage is widespread.

5.3 PHYSICAL SETTING SOURCE(S)

The physical setting of the Site is described in the following table:

	Physical Setting						
PHYSICAL S	PHYSICAL SETTING INFORMATION FOR SITE AND SURROUNDING AREA SOURCE						
	Topography						
Site Elevation	Approximately 920 feet above mean sea level						
Surface Runoff/ Topographic Gradient	Predominantly southeast toward the Tennessee River	Knoxville, Tennessee USGS Topographic					
Closest Surface Water	Second Creek is located approximately 0.2 mile east of the Site and continues to flow to the south toward the Tennessee River/Fort Loudon Lake.	. Map, 1978					
	FEMA Map						
Zone/Description:	Zone X: The Site is not located within a flood hazard area.	FEMA Agency Flood Insurance Rate Map Number 47093C0283G, effective August 5, 2013					
	Soil Characteristics						
Soil Type:	Urban Land	Natural Resources Conservation Service,					
Description:	Urban soils consist of nonsoil areas that have impervious ground cover of buildings, roads, streets, parking lots, and similar structures. The underlying soil is not observable.	United States Department of Agriculture, Web Soil Survey, available online at http://websoilsurvey.nr.cs.usda.gov/ .					

	Geology/Hydrogeology					
Formation:	The Valley and Ridge					
Description:	The subject site is located in the Valley and Ridge Physiographic Province. The Valley and Ridge is characterized by numerous elongated ridges and intervening valleys, all trending in a northeast-southwest direction. Streams are predominantly parallel and perpendicular to the valleys in a trellis pattern. The average elevation of the valleys is about 800 feet (244 m) above Mean Sea Level (MSL). The area is underlain by sedimentary rocks of the Cambrian and Ordovician Geologic ages. These ages are generally dated at about 550 to 480 million years before the present.	Geologic Map of Tennessee, East Sheet, 1966				
Estimated Depth to First Occurrence of Groundwater:	Based on shallow water depth information provided in the EDR Geocheck section, the depth to shallow water is approximately 5.71 feet.	EDR Radius Map Report with GeoCheck June 3, 2015				
*Hydrogeologic Gradient:	Generally south and southwest toward the Tennessee River.	Knoxville, Tennessee USGS Topographic Map, 1978				

5.4 HISTORICAL USE INFORMATION ON THE PROPERTY

QE2 personnel reviewed the following sources of historical use information: ownership records, Knox County Register of Deeds records, aerial photographs, historical city directories, Sanborn maps, and historical topographic maps.

5.4.1 Ownership Records

QE2 personnel reviewed the available property ownership information for the Site online at KGIS.org. Additionally, Ms. Wallace provided a plat map dated February 9, 1965 for the Site. Previous owners and parcels included in the Site are identified as: State of Tennessee Supreme Court Property, Pure Oil of Ohio, L. Burgess, C. Bentley, Church-Henley Co. Inc., P.H. McGinnis, Dr. L Caylor, and State of Tennessee (Arnold Hotel Property). Pure Oil of Ohio is discussed further as the location of a gasoline filling station located in the southwest corner of the Site property in Section 5.4.4. The former gasoline filling station owned by Pure Oil of Ohio is considered a REC.

5.4.2 Aerial Photographs

Aerial photographs were obtained through EDR for the years 1939, 1953, 1960, 1973, 1984, 1988, 1992, 1997, 2002, 2006, 2007, 2008, 2010, and 2012. Copies of the aerial photographs are provided in Appendix 14.4. Pertinent on-site and off-site features of the aerial photographs are summarized below.

Historical Aerial Photographs

Date	Source	Scale	On-Site	Off-Site Off-Site
1939	EDR	1"=500′	The Site appears to be fully developed with several structures on the different parcels that comprise the Site.	The surrounding areas appear to be densely developed with both residential and commercial properties.
1953	EDR	1"=500′	The Site appears as it did in the previous aerial photograph; however, due to the quality and scale of the photograph, distinctions are difficult.	The surrounding areas appear as they did in the previous aerial photograph; however, due to the quality and scale of the photograph, distinctions are difficult.
1960	EDR	1"=500′	Several of the residential structures previously located on the Site have been replaced with larger, commercial structures including the Supreme Court Building.	The surrounding properties also appear to have been renovated with large commercial structures and parking lots replacing residential homes visible to the north, south, and west.
1973	EDR	1"=500′	Several large Site structures have been removed. The only remaining structures are the Supreme Court Building and two buildings in the northwest portion of the Site property.	North of the Site, Church Avenue is visible followed by a large commercial building with parking to the northeast. East of the Site is Locust Street followed by a parking lot and commercial structures further east and southeast. South of the Site is large commercial structures including the Medical Arts Building. West of the Site is Henley Street followed by commercial structures.
1984	EDR	1"=500′	The Site appears as it did in the previous aerial photograph.	The surrounding areas appear as they did in the previous aerial photograph; however, the property to the west, across Henley Street, is vacant and undeveloped. The 1982 Worlds Fair Park is visible beyond.
1988	EDR	1"=500′	The Site has been altered and only the Supreme Court Building and one structure in the northwest corner of the Site is visible.	The surrounding properties appear as they did in the previous aerial photograph with the addition of the Duncan Federal Building to the east.
1992	EDR	1"=500′	The Site appears as it did the day of the Site visit; consisting of the Supreme Court Building and associated parking.	The surrounding areas appear as they did in the previous aerial photograph.
1997	EDR	1"=500′	The Site appears as it did in the previous photograph.	The surrounding properties appear as they did in the previous photograph.
2002	EDR	1"=500'	The Site appears as it did in the previous photograph; however, due to the quality of the photograph, distinctions are difficult.	The surrounding properties appear as they did in the previous photograph with the addition of a large building on the property across Henley Street to the west. However, due to the quality of the photograph, distinctions are difficult.
2006	EDR	1"=500′	The Site appears as it did in the previous photograph.	The surrounding areas appear as they did in the previous aerial photograph.

Historical Aerial Photographs

Date	Source	Scale	On-Site	Off-Site
2007	EDR	1"=500′	The Site appears as it did in the previous photograph.	The surrounding areas appear as they did in the previous aerial photograph.
2008	EDR	1"=500′	The Site appears as it did in the previous photograph.	The surrounding areas appear as they did in the previous aerial photograph.
2010	EDR	1"=500′	The Site appears as it did in the previous photograph.	The surrounding areas appear as they did in the previous aerial photograph.
2012	EDR	1"=500′	The Site appears as it did in the previous photograph.	The surrounding areas appear as they did in the previous aerial photograph.

Based on the review of the historic aerial photographs, the Site was densely developed as residential from at least 1939 until sometime in the 1950s, when most of the former residential structures were replaced with large commercial buildings. The Site continued to develop until sometime prior to 1992 when it was solely the Supreme Court Building with associated parking. The nearby properties to the north, east and west were also residentially developed in 1939 and, over time, were converted to commercial property during the 1950s through the 1970s. Property to the south of the Site appears to have been commercially developed from at least 1939 to the present day.

5.4.3 City Directories

City directories were provided by EDR and reviewed for the years 1965, 1969, 1974, 1978, 1983, 1988, 1992, 1995, 1999, 2003, 2008, and 2013. Occupants of the Site and surrounding properties identified in the historical city directories are summarized below. Due to the large number of listings, only adjoining and nearby properties are listed as well as those properties that might be considered a REC. Addresses with RECs, if found, are listed in the table below in bold. The City Directory Report is provided in Appendix 14.4.

Property	Address/Listings from Historical City Directories			
Site	617 Cumberland Avenue: Not listed (2013), District Attorney Gen Conference, TBI Crime Lab, Tenn Dept Veterans Affairs, Tennessee Bureau of Investigation, Tennessee Office Attorney General (2008-1992), State Office Building (1988-1965); 612 W Church Avenue: Vacant (1988), physician's office (1983), 614-616 W Church Avenue: Parking (1988-1983), physician's office (1978-1965); 614-616 W Church Avenue: Safety Park Inc. (1974-1965); 618 W Church Avenue: Boiler Inspection, Child Labor Laws, Elevator Inspection, Labor Board, Wage & Labor Complnt (1995-1992), State Office Building Annex (1988-1969), Armed Forces Induction Center, US Army Station (1965); 716 Henley Street: Torn down (1969), Joe Morris Service Station (1965).			

Property	Address/Listings from Historical City Directories
	600 Henley Street: University of Tennessee, University of Tennessee Medical Center (2013-2003), Alzheimers Disease and Related Disorders Association Knoxville (1999), University of Tenn Advisory Service (1995), Crown American, Hess's Department Str (1992), Miller's Incorporated dept Store (1988-1965)
	611 Henley Street: Miller's Tire Service (1978-1974), Henley St Esso Station (1965);
North	501 W Church Avenue: BB2 Audio Visual, Knoxville Hotel 2004 (2008), Boykin Management Co, Gold Limousine, ITA Meeting Srvc, Knoxville Hilton (2003-1983), Christenberry Infirmary (1978-1974);
	523 W Church Avenue: Allright Auto Park (1978-1969);
	600-604 W Church Avenue: Millers Inc (1983-1974), Torn down - now Miller's Inc department store (1965);
	825 W Church Avenue: Dewayne Flemming (2013).
East	521 Cumberland Avenue: Randal Franklin (2013), Arcade & Parking CPI (1983), Apartments (1974-1965).
	600 Cumberland Avenue: Charles K Franks Construction Consultants, Robert Bailey, John Walker CPA (2013), general offices (2008-1992), US District Court Judge and offices (1988); 602 Cumberland Avenue: Knox County Legislative Delegation (1983), Vacant (1978), Govs Ofc
	(1974);
South	606 Cumberland Avenue: Tenn Industrial Development Div (1983), Tenn Comptroller (1978), Tenn Dept of Education (1974-1969), Master Brake Shop (1969);
	612 Cumberland Avenue: Vacant (1974);
	620 Cumberland Avenue: Image Point (2013), Knox County Republican Party (2003-1999), Travel Professions Intl (1995-1988).
	701 Henley Street: Knoxville Convention Center (2013), Shepard Exposition Services Inc., SMG (2008), Allright Auto Park (1983-1978), Credit Thrift of Amer (1974),
	715 Henley Street: Tinsley Tire Co (1978-1965);
West	804-810 Henley Street: Allight Auto Park (1983), Rogers & Co Inc used car lot (1965);
	710 Cumberland Avenue: Karnes Parking Lot (1978-1965);
	711 Cumberland Avenue: Stand Tire Co; Division Tinsley Tire Co (1978-1965).

According to the historic city directory review the Site has been developed with state government offices, a physician's office, and parking lots from at least 1965 until 2013. On the 1965 city directory, Joe Morris service station is listed at 716 Henley Street. In the 1969 city directory, this facility is listed as "torn down". It is assumed that this facility is the same filling station identified on the Site in the Sanborn maps discussed below in Section 5.4.4. The Joe Morris service station is considered a REC.

Two additional adjacent facilities - the Stand Tire Co./Tinsley Tire Co. (and associated filling station) (west) and the Henley Street Esso Station (northwest) were listed on the city directory and are also identified on the Sanborn maps (detailed below). The possibility exists that contamination may have migrated from these facilities and impacted the Site, therefore each of these offsite facilities is a REC.

No additional RECs were identified based on the review of the available historic tenants at the Site or adjacent properties; however, the city directories were not searched earlier than 1965.

5.4.4 Sanborn Maps

In the late nineteenth century, the Sanborn Company began preparing maps of central business districts for use by fire insurance companies. These maps were updated and expanded geographically periodically through the twentieth century. The Sanborn maps often indicate construction materials of specific building structures and the location of gasoline storage tanks.

Historical fire insurance maps produced by the Sanborn Map Company were requested from EDR to evaluate past uses of the site and adjoining properties. Sanborn Maps were provided by EDR and reviewed for the years 1903, 1917, 1950, and 1968. The EDR Sanborn Maps are provided in Appendix 14.4. The table below summarizes the review of the maps provided:

Date and Source	Property	Description	
	Site	The Site appears to be six parcels, developed with six residential structures and several related garages and out buildings.	
1000	North	North of the Site, across W. Church Street, is indicated as residential dwellings.	
1890 EDR	East	East of the Site, across Locust Street, residential dwellings are indicated.	
	South	Residential dwellings are indicated across Cumberland Avenue.	
	West	Across Henley Street, residential dwellings are indicated	
	Site	The Site appears to have been subdivided into eight parcels and is still developed with six residential structures; however the previous dwelling indicated in the southeast corner of the Site is no longer indicated and that parcel has been subdivided into three parcels with a dwelling on the middle parcel.	
1903 EDR	North		
	East	The currending areas appear as they did on the previous man	
	South	The surrounding areas appear as they did on the previous map.	
	West		
1917 EDR	Site	The Site appears to have been subdivided again and now consists of nine parcels, developed with multiple residential dwellings and flats with several related auto garages and outbuildings.	

Date and Source	Property	Description
	North East South West	The areas surrounding the Site appear to still be developed as residential dwellings.
1950 EDR	Site	Along West Church Avenue, the Site is now developed with offices, a boarding house, and the Hotel Arnold, which is indicated to have been built in 1922 and expanded in 1946. Along Cumberland Avenue, the Site is developed with a dance studio, apartments, and a large parking lot in the southeast corner. Along Henley Street, the Site is developed with two residential dwellings and a concrete construction, gasoline filling station.
	North	A dance studio, parking lot, apartment complex, and store with a gasoline filling station are indicated to the north, across W. Church Avenue with another gasoline filling station indicated to the northeast at 521 W. Church Avenue.
	East	Offices, a store, and two dwellings are indicated to the east across Locust Street.
	South	An auto repair facility and parking lot are indicated to the south of the Site, across Cumberland Avenue with a gasoline filling station located to the southeast at 801 Locust Street.
	West	A parking lot, restaurant, and tire sales and service facility with several gas tanks indicated is located to the west of the Site, across Henley Street.
1968 EDR	Site	Along West Church Avenue, the Site is now developed with two office structures and two parking lots. Along Cumberland Avenue, the Site is developed with the State Office and Supreme Court Building that is indicated to have been built in 1952. Along Henley Street, the Site is developed with three residential dwellings and a gasoline filling station in the southwest corner
	North	A filling station is indicated to the northwest of the Site at 611 Henley Street. North of the Site, Miller's Department Store is indicated to have been constructed in 1955 and the previously identified filling station at 603 West Church Avenue is no longer apparent. The filling station located at 521 West Church Avenue, northeast of the Site and identified on the 1950 Sanborn map, is no longer apparent and the property is now a parking lot.
	East	East of the Site, across Locust Street, appears developed with three office buildings, a store and a parking lot.
	South	Across Cumberland Avenue, a large auto sales and service facility is indicated with a private garage and filling station indicated at 801 Locust Street.
	West	Across Henley Street, a large tire sales & service facility is indicated with four gas tanks.

A gasoline filling station was indicated at 720 Henley Street, on the southwest corner of the Site in the 1950 and 1968 Sanborn maps. The location of any underground storage tanks (USTs) are not indicated. The presence of the filling station and the potential for underground storage tanks or groundwater/soil contamination to be located on the Site is a REC. It is recommended

that further investigation be conducted at the Site to evaluate the presence of remaining USTs and any potential contamination from this facility.

During the review of historic Sanborn maps, several adjacent filling stations were identified on surrounding properties in the 1950 and 1968 Sanborn maps. One filling station is indicated to the northwest, across the intersection of Henley Street and W. Church. Two facilities were identified north of the Site, one facility was identified on the adjacent property to the south of the Site and one facility with gasoline tanks was identified to the west, across Henley Street. The possibility exists that contamination may have migrated from these facilities and impacted the Site, therefore each facility constitutes a REC.

5.4.5 Historical Topographical Maps

Historical topographic maps from 1901, 1936, 1942, 1953, 1968 and 1978 were reviewed for this ESA. Pertinent details of the maps are described below. Copies of the maps are provided in Appendix 14.4.

Historical Topographic Maps

USGS Map/Date	Description	
Knoxville, 1901, 1:125,000	The Site and surrounding areas are depicted as developed, part of the downtown city of Knoxville. The scale of the map does not provide details of the Site area.	
Knoxville, 1936, 1:24,000	The Site appears developed on the northwest, south and west side with residential property. A larger building (the hotel) is indicated in the northeast corner of the Site. The surrounding properties appear developed with a mixture of residential and commercial properties.	
Knoxville, 1942, 1:24,000	The Site and surrounding properties are shaded in, indicating dense, historic development. The post office is indicated to the southeast.	
Knoxville, 1953, 1:24,000	The Site and surrounding properties are shaded in, indicating dense, historic development. The State Supreme Court Building is indicated on the Site.	
Knoxville, 1968, 1:24,000	The Site appears as it did on the previous maps. The surrounding areas also appear as they did on the previous map.	
Knoxville, 1978, 1:24,000	The Site appears as it did on the previous maps. The surrounding areas also appear as they did on the previous map.	

No RECs were identified based on a review of the historical topographic maps.

5.5 HISTORICAL USE INFORMATION ON ADJOINING PROPERTIES

The historical uses of the adjoining properties appear to have been primarily residential from at least 1890 until sometime prior to 1939, when commercial development began. By 1968, both the Site and the adjacent properties were commercially developed. During the review of the Sanborn maps and City Directories, adjacent filling stations and facilities identified with gasoline tanks were located on adjacent properties, and are considered RECs.

6.0 SITE RECONNAISSANCE

6.1 METHODOLOGY AND LIMITING CONDITIONS

During the reconnaissance, the Site was traversed on foot to assess the potential for RECs. The Site visit was conducted by Ms. Jessica Lindbom, an Environmental Specialist of QE2 on June 9, 2015. See Section 3.0 for a detailed description of the Site and surrounding areas. Site sketches and a recent aerial photograph depicting the Site and surrounding properties are provided in Appendix 14.2. The Site Visit Checklists and photos documenting the reconnaissance are provided in Appendix 14.3.

6.2 GENERAL SITE SETTING

The Site is located at 617 Cumberland Avenue in Knoxville, Tennessee. Property use in the vicinity is primarily commercial. The Site is bordered to the north by W. Church Avenue with the UT Conference Center followed by the Hilton Hotel to the northeast. The Site is bordered to the east by Locust Street with the Duncan Federal Building and additional commercial property further east. The Site is bordered to the south by Cumberland Avenue with an attorney's office and the Medical Arts Building, a mixed use residential-commercial building. To the west of the Site is Henley Street with the Convention Center beyond.

6.3 EXTERIOR OBSERVATIONS

The following is a list of exterior observations made during the Site visit:

- A. <u>Hazardous Substances or Petroleum Products</u> No hazardous substances or petroleum products were observed at the Site during the exterior assessment; however, as noted below, the potential exists for petroleum product in or from an old UST.
- B. <u>Storage Tanks</u> No exterior above-ground storage tanks were observed during the Site reconnaissance. Based on a previous *Hazardous Materials Screening Report* by QE2 dated September 19, 2012; an underground storage tank of unknown capacity is located behind the building near the bay door. According to the previous report, during the assessment, the UST of unknown capacity was observed with 2 feet of remaining diesel product (approximately 200-300 gallons). An unmarked access port was observed in this area and it is assumed to be the access for the UST. This is considered a REC.

- C. <u>Air Emissions or Odors</u> No air emissions or odors were observed during the Site reconnaissance.
- D. <u>Pools of Liquid</u> No pools of liquid that would be considered hazardous were observed during the Site reconnaissance.
- E. Drums No drums or containers were observed during the exterior assessment.
- F. <u>Polychlorinated Biphenyls (PCBs)</u> No transformers were observed during the Site assessment.
- G. <u>Pits, Ponds, Lagoons, or Standing Surface Waters</u> No pits, ponds, lagoons or standing surface waters were observed on the Site. Several storm water drains were observed in the parking lot, predominantly on the west side. No issues or concerns were identified with the storm water drains.
- H. <u>Stained Soil or Pavement</u>—Minor staining was observed in the parking lot, a result of leaking parked cars. The observed *de minimis* areas of staining do not appear to constitute a REC at this time.
- I. Stressed Vegetation No stressed vegetation was observed.
- J. <u>Solid Waste</u> Since the building is currently vacant, there were no solid waste dumpsters located on the Site property.
- K. <u>Waste Water</u> Waste water service is provided to the Site by the Knoxville Utilities Board.
- L. Wells No wells were observed onsite.
- M. <u>Septic Systems</u> There is not a septic system connected to the Site.

6.4 INTERIOR OBSERVATIONS

The following is a list of interior observations made during the Site visit:

- A. <u>Hazardous Substances or Petroleum Products</u> Small, individually labeled containers of cleaning solution were observed in several janitorial closets on each floor and in the maintenance area. Small containers of oils and lubricants, electrical equipment, and Freon are also present in the maintenance area and in the elevator equipment room. Fire extinguishers are stored in the Court wing warehouse. These containers were labeled and no stains or leaks were observed; therefore, they are not considered a REC.
- B. <u>Storage Tanks</u> Several, approximate 30-gallon containers of additive for the water system was observed in the basement and maintenance area. These containers were labeled and no stains or leaks were noted.
- C. <u>Air Emissions or Odors</u> No emissions or odors were noted in the building.
- D. <u>Pools of Liquid</u> No pools of liquid were present during the reconnaissance. A sump pump was observed within the basement area of the building.
- E. Storage Drums No storage drums were observed during the interior assessment.

- F. <u>Polychlorinated Biphenyls (PCBs)</u> No PCB-containing equipment was observed other than fluorescent light fixtures with potentially PCB-containing ballasts.
- G. <u>Stained Building Materials</u> Several compressors, generators and elevator equipment was observed with minor leaks or stains. None of the equipment was in operation at the time and floor drains were not noted in the vicinity of the equipment. Based on the Site observations, the stained and leaking equipment is not a REC; however, they should be repaired and properly cleaned prior to use.
- H. Floor Drains Floor drains were not observed at the Site.
- I. <u>Heating/Cooling</u> Based on observation, the Site used a boiler/chiller loop system as well as natural gas to heat/cool the on-Site building. The boiler system was observed in the basement area and a roof-mounted chiller was noted over the Supreme Court area.

7.0 INTERVIEWS

Mr. Bryan Bathon, the property manager with Jones Lang LaSalle was interviewed during the Site reconnaissance. Mr. David Bokenkamp of the Knoxville Fire Department was contacted to determine if the Knoxville Fire Department has had any emergency calls or environmental issues at the Site. A summary of the interviews is provided below. An Interview Checklist is provided in Appendix 14.7.

7.1 INTERVIEW WITH OWNER

The current Site owner is listed as the State of Tennessee. Jones Lang LaSalle manages the Site and interview information is provided below. The Site owner was not interviewed.

7.2 INTERVIEW WITH SITE MANAGER

Mr. Bryan Bathon, the property manager with Jones Lang LaSalle was interviewed during the Site reconnaissance. According to Mr. Bathon, the approximately 68,000 square foot building was built in 1952 and was historically used as the State Supreme Court building as well as offices for State of Tennessee departments including the TBI. He stated that the Site has been vacant for approximately seven (7) years and has been utilized as a monitored parking for State employees since that time. He stated that he knew of no previous issues or concerns with the Site.

7.3 INTERVIEW WITH OCCUPANTS

The Site building is currently vacant and there were no occupants to interview.

7.4 INTERVIEWS WITH LOCAL GOVERNMENT OFFICIALS

Mr. David Bokenkamp, with the City of Knoxville Fire Department, was contacted to determine if there have been any emergency responses or environmental concerns related to the Site. An

official Site assessment request was filled out and sent via email to Mr. Bokenkamp. According to his response there are no aboveground or underground tank permits on file with the Knoxville Fire Department. Additionally, there are no outstanding fire code violations, hazardous materials response or fire response activities listed on their database. Mr. Bokenkamp stated that being a Federal building, the State has the jurisdiction to conduct inspections, not the City of Knoxville. The interview checklist is provided in Appendix 14.10. The City of Knoxville Fire Department Site Assessment is provided in Appendix 14.11

7.5 INTERVIEWS WITH OTHERS

No additional interviews were conducted.

8.0 FINDINGS AND OPINIONS

This Phase I ESA was performed in accordance with QE2 proposal number 2015-048, and in general accordance with the consensus document known as ASTM E 1527-13, a guide for conducting Environmental Site Assessments and ASTM Standard E2600-10, Standard Guide for Vapor Encroachment Screening on property involved in real estate transactions.

The Site is comprised of an approximate 2.0-acre tract of land that has been improved with a six-story plus a penthouse, approximate 68,000 square feet, cinderblock building that was historically developed as the State Supreme Court facility. The building onsite has been vacant since approximately 2007. The Site is also improved with a small guard shack, associated asphalt-paved driveway and parking areas, and landscaping.

On June 9, 2015, QE2 conducted a site visit in support of a Phase I ESA of the Old Supreme Court Building located at 617 Cumberland Avenue in Knoxville, Knox County, Tennessee. The Site is identified as Parcels 11, 12, 13, 14, and 15 of Knox County Tax Map 94. The property owner is recorded as the State of Tennessee. Previous owners and parcels that comprise the Site are identified as: State of Tennessee Supreme Court Property, Pure Oil of Ohio, L. Burgess, C. Bentley, Church-Henley Co. Inc., P.H. McGinnis, Dr. L Caylor, and State of Tennessee (Arnold Hotel Property). Pure Oil of Ohio is indicated at the location of a gasoline filling station in a historic Sanborn map located in the southwest corner of the Site property. The former gasoline filling station owned by Pure Oil of Ohio is considered a REC. According to reviewed historical information, the Site was densely developed as residential from at least 1890 until sometime in the 1950s, when most of the former residential structures were replaced with large commercial buildings. The Site continued to develop until sometime prior to 1992 when it was solely the Supreme Court Building with associated parking. Based on review of historic city directories and Sanborn maps, a gasoline filling station was indicated at 716-720 Henley Street, on the southwest corner of the Site in the 1965 city directory and on the 1950 and 1968 Sanborn

maps. In QE2's professional opinion, this is the same facility as the Pure Oil facility. It is recommended that further investigation be conducted at the Site to evaluate the presence of remaining USTs and any potential contamination from this facility.

No exterior above-ground storage tanks were observed during the Site reconnaissance. Based on a previous *Hazardous Materials Screening Report* by QE2 dated September 19, 2012; an underground storage tank (UST) of unknown capacity is located behind the building near the bay door. According to the previous report, the UST of unknown capacity was observed with two (2) feet of remaining diesel product (approximately 200-300 gallons). An unmarked access port was observed in this area and it is assumed to be the access for the UST. This is considered a REC.

The Site was identified in the Environmental Data Resources, Inc. (EDR) regulatory report on the EPA FINDS database. According to a representative with the Knox County Air Quality Management office, the Site was historically the location of an ambient air monitoring station. The monitoring station was moved to the new Supreme Court Building when the Site building was closed. The Site building is also equipped with an incinerator in the basement. This incinerator may have historically had an air emissions permit; however, it was not listed on the EDR report, and there was not one on file in the EPA Envirofacts database. According to the EPA Envirofacts database, FRS Facility Detail Report, the Site is listed as an Air Monitoring Site. The listing of the Site on the FINDS database is not considered a recognized environmental condition (REC).

A total of forty-one additional facilities were listed in the EDR report (some facility addresses were listed more than once). Based on distance, current status, and/or topographic gradient from the Site, none of the identified facilities appear to be a REC or a VEC to the Site. Additionally, EDR reported nine unmapped (orphan) facilities. None of the listed facilities were observed to be adjacent or nearby to the Site during the Site reconnaissance and are not considered a REC.

During the review of City Directories and Sanborn maps, several filling stations were identified on adjacent properties. One facility was identified to the northwest, two facilities to the north, one facility to the south, and two facilities to the west, across Henley Street. Although no physical evidence or historical record of contamination release was noted during the current assessment, contamination may have migrated from these facilities and impacted the Site, constituting a REC. The adjacent locations have been redeveloped, and are now mostly occupied by large multi-story structures with deep foundations. During the construction of the large structures, any existing USTs and associated contamination would likely have been

removed or assessed. The possibility of contamination on the Site from these former off site filling stations is low, however further investigation would be necessary to confirm or deny any impacts to the Site.

9.0 CONCLUSIONS

QE2 has performed a *Phase I Environmental Site Assessment* in conformance with the scope and limitations of ASTM Practice E 1527-13 and ASTM Standard E2600-10, Standard Guide for Vapor Encroachment Screening for the Old Supreme Court Building located at 617 Cumberland Avenue in Knoxville, Tennessee. Any exceptions to, or deletions from, this practice are described in Section 10.0 of this report. <u>This assessment has revealed evidence of *recognized environmental conditions (RECs)* in connection with the property.</u>

QE2 recommends preforming a Phase II investigation to access the potential for subsurface contamination on the Site. The assessment should be designed to investigate possible contamination from onsite and offsite sources.

Based on the date of construction of the building and a review of the previous *Hazardous Materials Screening Report*, several building materials were found to contain or are assumed to be asbestos-containing materials (ACMs). It is recommended that a comprehensive hazardous materials survey and sampling event be conducted to ensure the environmentally compliant handling and disposal of all hazardous or special wastes, in accordance with all State, and Federal regulations, if renovation or demolition is planned.

10.0 DEVIATIONS

No significant deviations or data gaps were noted which would affect the ability of the environmental professional to identify RECs.

11.0 ADDITIONAL SERVICES

No additional services were performed in conjunction with this report.

12.0 REFERENCES

ASTM E1527-13 Standard Practice for Environmental Site Assessments: Phase I Environmental Site Assessment Process.

ASTM Standard E2600-10, Standard Guide for Vapor Encroachment Screening.

13.0 SIGNATURE OF ENVIRONMENTAL PROFESSIONALS

I declare that, to the best of my professional knowledge and belief, I meet the definition of Environmental Professional as defined in §312.10 of 40 CFR 312. I have the specific qualifications based on education, training, and experience to assess a property of the nature, history, and setting of the subject properties. I have developed and performed or provided oversight of the all appropriate inquiries in conformance with the standards and practices set forth in 40 CFR Part 312. A copy of my resume with proof of qualifications is provided in Appendix 14.9.


Jessica Lindbom

Senior Environmental Technologist

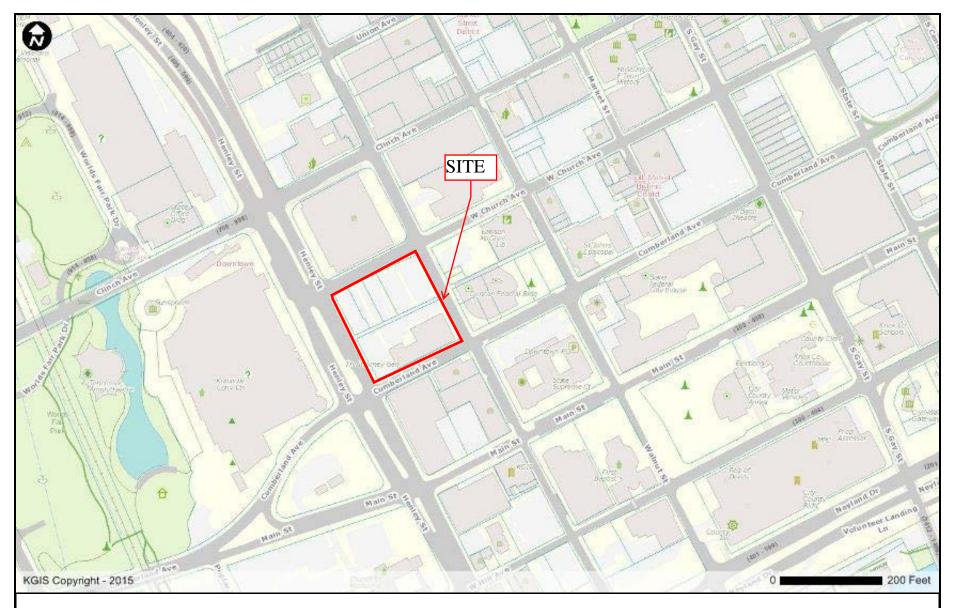
Helen S. Ile

Helen S. Hennon, P.E.

Vice President



APPENDIX 14.1 SITE VICINITY MAP



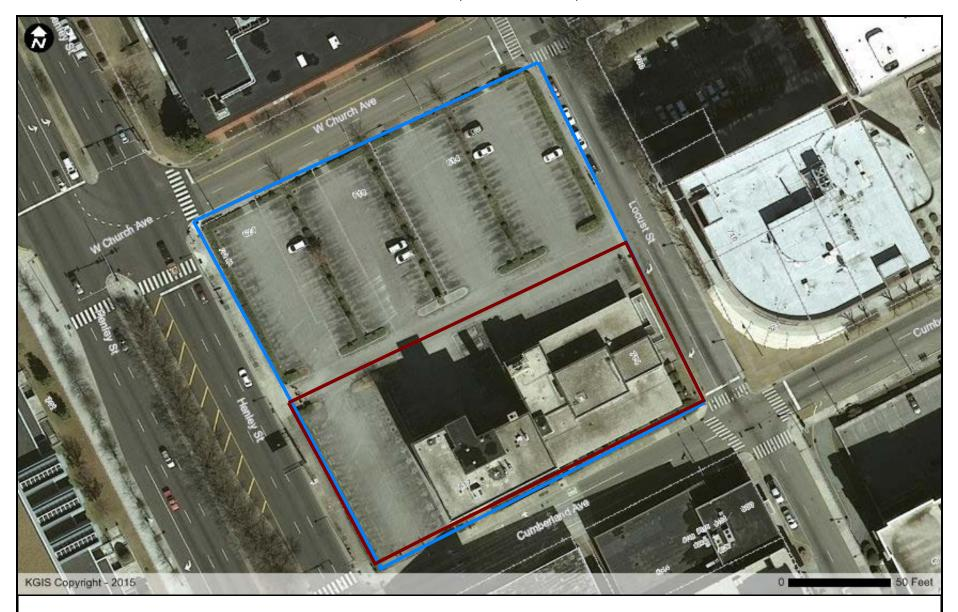
Site Vicinity Map

KGIS - 606 Main St - Suite 150 - Knoxville, TN 37902 - www.kgis.org

Printed: 6/8/2015 at 11:01 AM

Disclaimer: KGIS makes no representation or warranty as to the accuracy of this map and its information nor to its fitness for use. Any user of this map product accepts the same AS IS,WITH ALL FAULTS, and assumes all responsibility for the use thereof, and futher covenants and agrees to hold KGIS harmless from any and all damage, loss, or liability arising from any use of this map product.

APPENDIX 14.2 SITE PLAN



Site Plan aerial

KGIS - 606 Main St - Suite 150 - Knoxville, TN 37902 - www.kgis.org

Printed: 6/8/2015 at 11:11 AM

Disclaimer: KGIS makes no representation or warranty as to the accuracy of this map and its information nor to its fitness for use. Any user of this map product accepts the same AS IS,WITH ALL FAULTS, and assumes all responsibility for the use thereof, and futher covenants and agrees to hold KGIS harmless from any and all damage, loss, or liability arising from any use of this map product.



Site Plan

KGIS - 606 Main St - Suite 150 - Knoxville, TN 37902 - www.kgis.org

Printed: 6/3/2015 at 2:07 PM

Disclaimer: KGIS makes no representation or warranty as to the accuracy of this map and its information nor to its fitness for use. Any user of this map product accepts the same AS IS,WITH ALL FAULTS, and assumes all responsibility for the use thereof, and futher covenants and agrees to hold KGIS harmless from any and all damage, loss, or liability arising from any use of this map product.

APPENDIX 14.3 SITE PHOTOGRAPHS



North side of the building



North side of the building looking southeast



Site parking lot and the adjacent property to the north



Site parking lot and the adjacent property to the east



Site parking lot and the adjacent property to the northeast



The Site roof and adjacent property to the southeast



West side of the Site property looking south



Site and adjacent property looking northwest



Cumberland Street entrance



Southwest corner of the building looking north



Elevator equipment



Lubricant and oil stored in the elevator penthouse



The chiller mounted on top of the building



Former library area



Typical interior room



Stored fire extinguishers





Leaking compressor



Leaking equipment in the basement



Water treatment container



Old incinerator



Boiler with degraded insulation blocks



Doors to the dumb waiter




Water treatment chemicals



Sump pump in the basement



Boiler with asbestos labeling in the basement



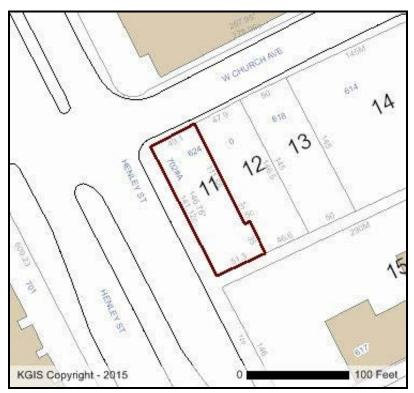
Exterior entrance to the basement

APPENDIX 14.4

HISTORICAL RESEARCH DOCUMENTATION

Property Report
Ownership Records
Historical Aerial Photographs
City Directory Report
Sanborn Maps
Historical Topographic Maps

Parcel 094MC011 - Property Map and Details Report



Property Information

Location Address: 624 W CHURCH AVE

94 CLT Map: Insert: Μ Group: C

Condo Letter:

Parcel: 11

Parcel ID: 094MC011

Parcel Type:

District: 06 Ward: City Block: 04043

Subdivision:

Rec. Acreage: 0 Calc. Acreage: 0 Recorded Plat:

Recorded Deed: 20080222 - 0062770 Deed Type: Legal Document:

Deed Date: 2/22/2008

Address Information

624 W CHURCH AVE Site Address: KNOXVILLE - 37902

Address Type: **PARKING**

Site Name:

Owner Information

STATE OF TENNESSEE WILLIAM F SNODGRASS

TENNESSEE TOWER 321 8TH AVE NORTH

22ND FLOOR

NASHVILLE, TN 37243

The owner information shown in this section does ${f not}$ necessarily reflect the person(s) responsible for Last Year's property taxes. Report any errors to the Knox County Property Assessor's office at (865) 215-2365.

Jurisdiction Information

KNOX COUNTY County:

City / Township: Knoxville

MPC Information

Census Tract: 1

Planning Sector: Central City

Please contact Knox County Metropolitan Planning Commission (MPC) at (865) 215-2500 if you have questions.

Political Districts

Voting Precinct: 06

County Commission: 1

Voting Location: Green School

801 TOWN VIEW DR

TN State House: 15 Joe Armstrong TN State Senate: 7 Richard Briggs

> Samuel McKenzie **Bob Thomas**

Ed Brantley

Daniel T. Brown City Council: 6 School Board: 1 Gloria Deathridge

Please contact Knox County Election Commission at (865) 215-2480 if you have questions.

School Zones

Elementary: SEQUOYAH ELEMENTARY

Intermediate:

SOUTH-DOYLE MIDDLE Middle:

AUSTIN-EAST HIGH MAGNET High:

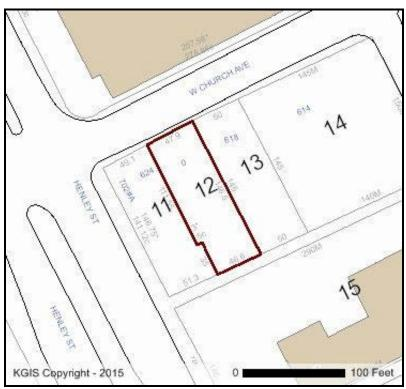
Please contact Knox County Schools Transportation and Zoning

Department at (865) 594-1550 if you have questions.

Disclaimer: KGIS makes no representation or warranty as to the accuracy of this map and its information nor to its fitness for use. Any user of this map product accepts the same AS IS, WITH ALL FAULTS, and assumes all responsibility for the use thereof, and further covenants and agrees to hold KGIS harmless from any damage, loss, or liability arising from any use of the map product. Independent verification of all information contained on this map should be obtained by any user.

Proprietary Info: The map products and databases on this Web Site have been copyrighted by the KGIS Policy Board. The KGIS Policy Board hereby reserves all rights thereto, and no portion of the products or databases on this Web Site may be reproduced in any form or by any means without the express written authorization of the KGIS Policy Board or its authorized agents.

Parcel 094MC012 - Property Map and Details Report



Property Information

Location Address: 0 W CHURCH AVE

CLT Map: 94
Insert: M
Group: C

Condo Letter:

Parcel: 12

Parcel ID: 094MC012

Parcel Type:

District: 06
Ward: 6
City Block: 04043

Subdivision:

Rec. Acreage: 0
Calc. Acreage: 0
Recorded Plat: -

Recorded Deed: 1880 - 623

Deed Type: Deed:Special Wa

Deed Date: 4/21/1986

Address Information

Site Address: 0 W CHURCH AVE KNOXVILLE - 37902

Address Type: PARKING

Site Name:

County:

Owner Information

TENNESSEE STATE OF 2700 MIDDLEBROOK PIKE KNOXVILLE, TN 37919

The owner information shown in this section does ${\bf not}$ necessarily reflect the person(s) responsible for Last Year's property taxes. Report any errors to the Knox County Property Assessor's office at (865) 215-2365.

MPC Information

Census Tract: 1

Planning Sector: Central City

Please contact Knox County Metropolitan Planning Commission (MPC) at (865) 215-2500 if you have questions.

City / Township: Political Districts

Voting Precinct: 06

Jurisdiction Information

Voting Location: Green School

KNOX COUNTY

Knoxville

801 TOWN VIEW DR

TN State House: 15 Joe Armstrong
TN State Senate: 7 Richard Briggs
County Commission: 1 Samuel McKenz

Samuel McKenzie Bob Thomas

Ed Brantley

City Council: 6 Daniel T. Brown School Board: 1 Gloria Deathridge

Please contact Knox County Election Commission at (865) 215-2480 if you have questions.

School Zones

Elementary: SEQUOYAH ELEMENTARY

Intermediate:

Middle: SOUTH-DOYLE MIDDLE

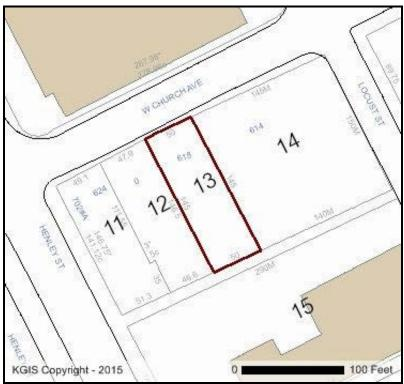
High: AUSTIN-EAST HIGH MAGNET

Please contact Knox County Schools Transportation and Zoning Department at (865) 594-1550 if you have questions.

Disclaimer: KGIS makes no representation or warranty as to the accuracy of this map and its information nor to its fitness for use. Any user of this map product accepts the same AS IS, WITH ALL FAULTS, and assumes all responsibility for the use thereof, and further covenants and agrees to hold KGIS harmless from any damage, loss, or liability arising from any use of the map product. Independent verification of all information contained on this map should be obtained by any user.

Proprietary Info: The map products and databases on this Web Site have been copyrighted by the KGIS Policy Board. The KGIS Policy Board hereby reserves all rights thereto, and no portion of the products or databases on this Web Site may be reproduced in any form or by any means without the express written authorization of the KGIS Policy Board or its authorized agents.

Parcel 094MC013 - Property Map and Details Report



Property Information

Location Address: 618 W CHURCH AVE

CLT Map: 94
Insert: M
Group: C

Condo Letter:

Parcel: 13

Parcel ID: 094MC013

Parcel Type:

District: 06
Ward: 6
City Block: 04043

Subdivision:

Rec. Acreage: 0
Calc. Acreage: 0
Recorded Plat: -

Recorded Deed: 1903 - 264

Deed Type: Deed:Special Wa Deed Date: 12/30/1986

Address Information

Site Address: 618 W CHURCH AVE KNOXVILLE - 37902

Address Type: PARKING

Site Name:

Owner Information

TENNESSEE STATE OF 2700 MIDDLEBROOK PIKE KNOXVILLE, TN 37919

The owner information shown in this section does ${\bf not}$ necessarily reflect the person(s) responsible for Last Year's property taxes. Report any errors to the Knox County Property Assessor's office at (865) 215-2365.

Jurisdiction Information

County: KNOX COUNTY

City / Township: Knoxville

MPC Information

Census Tract: 1

Planning Sector: Central City

Please contact Knox County Metropolitan Planning Commission (MPC) at (865) 215-2500 if you have questions.

Political Districts

Voting Precinct: 06

Voting Location: Green School

801 TOWN VIEW DR

TN State House: 15 Joe Armstrong
TN State Senate: 7 Richard Briggs
County Commission: 1 Samuel McKenzie

Bob Thomas Ed Brantley

City Council: 6 Daniel T. Brown School Board: 1 Gloria Deathridge

Please contact Knox County Election Commission at (865) 215-2480 if you have questions.

School Zones

Elementary: SEQUOYAH ELEMENTARY

Intermediate:

Middle: SOUTH-DOYLE MIDDLE

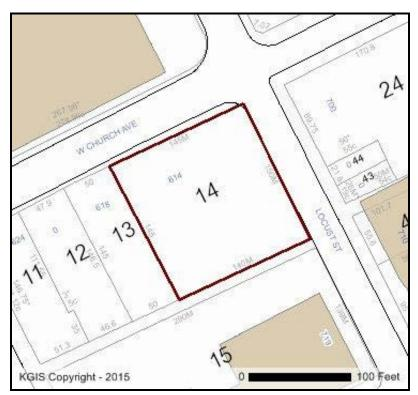
High: AUSTIN-EAST HIGH MAGNET

Please contact Knox County Schools Transportation and Zoning Department at (865) 594-1550 if you have questions.

Disclaimer: KGIS makes no representation or warranty as to the accuracy of this map and its information nor to its fitness for use. Any user of this map product accepts the same AS IS, WITH ALL FAULTS, and assumes all responsibility for the use thereof, and further covenants and agrees to hold KGIS harmless from any damage, loss, or liability arising from any use of the map product. Independent verification of all information contained on this map should be obtained by any user.

Proprietary Info: The map products and databases on this Web Site have been copyrighted by the KGIS Policy Board. The KGIS Policy Board hereby reserves all rights thereto, and no portion of the products or databases on this Web Site may be reproduced in any form or by any means without the express written authorization of the KGIS Policy Board or its authorized agents.

Parcel 094MC014 - Property Map and Details Report



Property Information

Location Address: 614 W CHURCH AVE

CLT Map: 94
Insert: M
Group: C

Condo Letter:

Parcel: 14

Parcel ID: 094MC014

Parcel Type:

District: 06
Ward: 6
City Block: 04043

Subdivision:

Rec. Acreage: 0
Calc. Acreage: 0
Recorded Plat: -

Recorded Deed: 867 - 271

Deed Type: Deed:Special Wa

Deed Date: 7/3/1953

Address Information

Site Address: 614 W CHURCH AVE KNOXVILLE - 37902

Address Type: PARKING

Site Name:

Owner Information

STATE OF TENN

400 MAIN

KNOXVILLE, TN 37902

The owner information shown in this section does ${\bf not}$ necessarily reflect the person(s) responsible for Last Year's property taxes. Report any errors to the Knox County Property Assessor's office at (865) 215-2365.

Jurisdiction Information

County: KNOX COUNTY

City / Township: Knoxville

MPC Information

Census Tract: 1

Planning Sector: Central City

Please contact Knox County Metropolitan Planning Commission (MPC) at (865) 215-2500 if you have questions.

Political Districts

Voting Precinct: 06

Voting Location: Green School

801 TOWN VIEW DR

TN State House: 15 Joe Armstrong
TN State Senate: 7 Richard Briggs
County Commission: 1 Samuel McKenzie

Bob Thomas Ed Brantley

City Council: 6 Daniel T. Brown School Board: 1 Gloria Deathridge

Please contact Knox County Election Commission at (865) 215-2480 if you have questions.

School Zones

Elementary: SEQUOYAH ELEMENTARY

Intermediate:

Middle: SOUTH-DOYLE MIDDLE

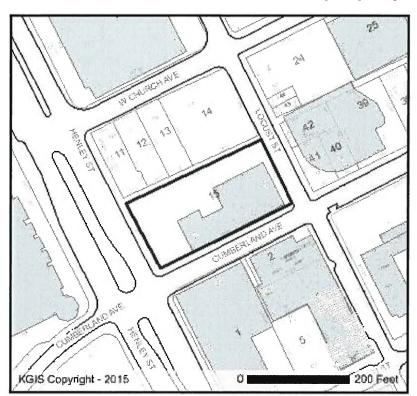
High: AUSTIN-EAST HIGH MAGNET

Please contact Knox County Schools Transportation and Zoning Department at (865) 594-1550 if you have questions.

Disclaimer: KGIS makes no representation or warranty as to the accuracy of this map and its information nor to its fitness for use. Any user of this map product accepts the same AS IS, WITH ALL FAULTS, and assumes all responsibility for the use thereof, and further covenants and agrees to hold KGIS harmless from any damage, loss, or liability arising from any use of the map product. Independent verification of all information contained on this map should be obtained by any user.

Proprietary Info: The map products and databases on this Web Site have been copyrighted by the KGIS Policy Board. The KGIS Policy Board hereby reserves all rights thereto, and no portion of the products or databases on this Web Site may be reproduced in any form or by any means without the express written authorization of the KGIS Policy Board or its authorized agents.

Parcel 094MC015 - Property Map and Details Report



Property Information

617 CUMBERLAND Location Address:

AVE

CLT Map: 94 Insert: М Group: C

Condo Letter:

Parcel: 15

094MC015 Parcel ID:

Parcel Type:

District: 06 Ward: City Block: 04043

Subdivision:

Rec. Acreage: 0 Calc. Acreage: 0 Recorded Plat:

Recorded Deed: 1306 - 369

Deed Type: Deed:Special Wa

Deed Date: 9/23/1965

Address Information

617 CUMBERLAND AVE Site Address: KNOXVILLE - 37902

Address Type:

GOVT SERVICES

Site Name:

Owner Information

STATE OF TENN 400 MAIN ST

KNOXVILLE, TN 37902

The owner information shown in this section does not necessarily reflect the person(s) responsible for Last Year's property taxes. Report any errors to the Knox County Property Assessor's office at (865) 215-2365.

Jurisdiction Information

County: KNOX COUNTY

City / Township: Knoxville

MPC Information

Census Tract: 1

Planning Sector: Central City

Please contact Knox County Metropolitan Planning Commission (MPC) at (865) 215-2500 if you have questions.

Political Districts

Voting Precinct: 06

Voting Location: Green School

801 TOWN VIEW DR

TN State House: Joe Armstrong TN State Senate: 7 Richard Briggs County Commission: 1 Samuel McKenzie

Bob Thomas Ed Brantley

Daniel T. Brown

City Council: 6 School Board: 1 Gloria Deathridge

Please contact Knox County Election Commission at (865) 215-2480 if you have questions.

School Zones

Elementary: SEQUOYAH ELEMENTARY

Intermediate:

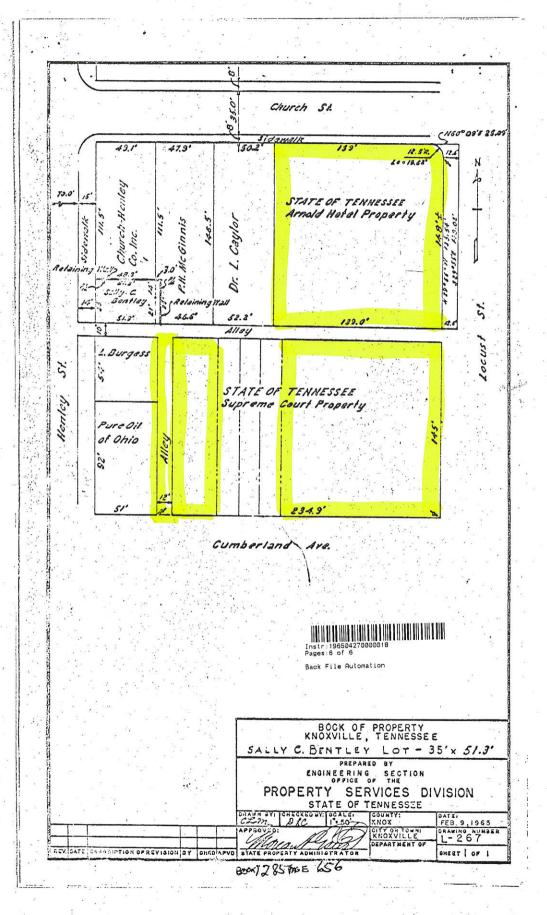
Middle: SOUTH-DOYLE MIDDLE

High: **AUSTIN-EAST HIGH MAGNET**

Please contact Knox County Schools Transportation and Zoning Department at (865) 594-1550 if you have questions.

Disclaimer: KGIS makes no representation or warranty as to the accuracy of this map and its information nor to its fitness for use. Any user of this map product accepts the same AS IS, WITH ALL FAULTS, and assumes all responsibility for the use thereof, and further covenants and agrees to hold KGIS harmless from any damage, loss, or liability arising from any use of the map product. Independent verification of all information contained on this map should be obtained by any user.

Proprietary Info: The map products and databases on this Web Site have been copyrighted by the KGIS Policy Board. The KGIS Policy Board hereby reserves all rights thereto, and no portion of the products or databases on this Web Site may be reproduced in any form or by any means without the express written authorization of the KGIS Policy Board or its authorized agents.



140.4

Welcome

Property Lookup

LOGIN

YOU ARE HERE:

Property Lookup

Property Details

Go Back

Recent Sales

Property Report

GIS Maps Map Aerial Topo FEMA

GENERAL INFORMATION

STATE OF TENN 400 MAIN ST KNOXVILLE TN 37902	Property ID	094MC015
	Alternate ID	110804
	Address	617 CUMBERLAND AVE
	Property Class	504 STATE
	Neighborhood	100 CENTER CITY GENERAL
	Deed Acres	0.0000

VALUE HISTORY

Year	2013	2012	2011	
Reason	Reappraisal - Countywide	Conversion		
Land Val	\$0	\$0	\$0	
Imp Val	\$0	\$0	\$0	
Total Appr	\$0	\$0	\$0	
Land Use	\$0	\$0	\$0	
Imp Assd	\$0	\$0	\$0	

SALES HISTORY

Book	Page	Date	Owner	Grantee	Deed	Туре	Vacant Land	Sale Price
00001306	0000369	9/23/1965 12:00:20 AM	STATE OF TENN	STATE OF TENN	WD	A - Ac	Yes	\$0
00001291	0000144	5/31/1965 12:00:10 AM	STATE OF TENN	STATE OF TENN	WD	A - Ac	Yes	\$0

IMPROVEMENTS =

Improvements do not exist for this account.

LAND DETAILS =

Primary Use	Land Type	Acres	Eff. Frontage	Eff. Depth	Appr. Value
	GR-SITE-VAL	0.00	0	0	0

LEGAL DESCRIPTION

Line	Description
0	Dimensions 290M X 146 X IRR

Copyright 2015 by Thomson Reuters

Privacy Statement Terms Of Use

(-00-0101

COUNTERSIGNED

This instrument prepared by: Morris Kizer City of Knoxville Law Department 400 Main Street Suite 699 Knoxville, Tennessee 37902

FEB 2 2 2008

SHERRY WITT
REGISTER OF DEEDS
KNOX COUNTY

JUHN R. WHITEHEAD KNOX COUNTY PROPERTY ASSESSOR BY (V L)

QUITCLAIM DEED

THIS INDENTURE is made this 19 day of February, 2008, by and between the CITY OF KNOXVILLE, a municipal corporation created under the laws of the State of Tennessee, hereinafter referred to as "Grantor," and THE STATE OF TENNESSEE, hereinafter referred to as "Grantee."

WITNESSETH:

Grantor, for and in consideration of the sum of Ten Dollars (\$10.00) to it in hand paid by Grantee, the receipt of which is hereby acknowledged, has bargained, sold, remised, released and quit claimed and does hereby bargain, sell, remise, release and quit claim unto Grantee the following described premises, to wit:

Situated, lying and being in the First Civil District of Knox County, Tennessee, and within the 6th Ward of the City of Knoxville, Tennessee, and being more particularly described as follows:

BEGINNING at the point of intersection of the northeast right-of-way line of Henley Street and the northwest right-of-way line of a nameless alley in City Block 04043, said beginning point being located approximately 147 feet southeast of the point of intersection of the southeast right-of-way line of Church Avenue and the northeast right-of-way line of Henley Street, and said beginning point also being the southwest corner of County Tax Parcel 94-M, C-11; thence northeasterly along the northwest right-of-way line of the aforesaid alley approximately 286 feet to the point of intersection of said line and the southwest right-of-way line of Locust Street; thence southeasterly along the southwest right-of-way line of the alley described herein; thence southwesterly along the southeast right-of-way line of said alley approximately 286 feet to the point of intersection of said line and the northeast right-of-way line of Henley Street; thence northwesterly along the northeast right-of-way line of Henley Street approximately 10 feet to the point of beginning.

Instr:200802220062770 Page: 1 OF 3 REC'D FOR REC 02/22/2008 1:07:21PM RECORD FEE: \$17.00 M. TAX: \$0.00 T. TAX: \$0.00

Being an unnamed alley closed by Ordinance No. O-108-88, duly enacted by the Council of the City of Knoxville on June 28, 1988.

This conveyance is subject to all applicable easements, right-of-ways, restrictions and any other applicable encumbrances.

This conveyance was approved on February 12, 2008, by the Knoxville City Council by Resolution No. R-54-08.

The preparer of this deed and the City make no representations as to the status of title or ownership of this property.

IN WITNESS WHEREOF, the City has caused this instrument to be executed on the date first above written.

CITY OF KNOXVILLE

APPROVED AS TO FORM:

Debra C. Poplin, Law Director

ACKNOWLEDGEMENTS APPEAR ON THE FOLLOWING PAGE

STATE OF TENNESSEE COUNTY OF KNOX

Before me, the undersigned authority, of the state and county aforesaid, personally appeared Bill Haslam with whom I am personally acquainted (or proved to me on the basis of satisfactory evidence), and who, upon oath, acknowledged himself to be the Mayor of Knoxville, Tennessee, a municipal corporation, the within named bargainor, and that he as such Mayor, being authorized so to do, executed the foregoing instrument for the purposes therein contained by signing the name of the corporation by himself as such officer.

•	
WITNESS my hand and seal, February, 2008.	at office, this day of
, 2000	Sauce Cook SEN COM
My commission expires: 2-8-09	Notary Public STATE OF TENNESSEE NOTARY PUBLIC
	FOBIAC POBLIC
I hereby swear or affirm that the actual cons	sideration or true value of this transfer,
whichever is greater, is \$_\(\int_{\cdot 0}\). \(\int_{\cdot 0}\)	Neena Grade
	Affiant
Subscribed and sworn to before me this	day of February, 2008.
	Notary Public No
	Notary Public STATE OF HOTARY PUBLIC
Name and Address of Bronarty Owner	PUBLIC A PUB
Name and Address of Property Owner:	11/1/1939/0000

State of Tennessee William R. Snodgrass Tennessee Tower 22nd Floor, 312 8th Ave. North Nashville, Tennessee 37243

Instr:200802220062770

PAGE: 3 OF 3

Knoxville, Tennessee 37902

WARRANTY DEED

INSTRUMENT NO.

26032

(CORPORATION)

THIS INDENTURE, made this 2/1 day of April REFORMED THEOLOGICAL SEMINARY, a non-profit Mississippi

organized and existing under the laws of the State of Tebacesee with its principal place of business in Knox County, Tennessee, First Party, and

SAFETY-PARK. INC.

of Knox County, Tennessee, Second Parties,

WITNESSETH: that said First Party, for and in consideration of the sum of One and 00/100----and other good and valuable considerations to it in hand paid by said Second Parties, the receipt of which is hereby acknowledged, and the

> * 6'0 C +1 360C * C 5 C

*16850 to

*16826E

has granted, bargained, sold, and conveyed and does hereby grant, bargain, sell and convey to be unto the said Second Parties the following described premises, to-wit: Situated in District No. 850 =

..... of Knox County, Tennessee,

SITUATE in District No. One (1) of Knox County, Tennessee, and in the Fourth Ward of the City of Knoxville, Tennessee, and more Thully described as follows: 05-09-86

BEGINNING at the west side of a stone corner located on the South 31de of West Church Avenue in said City, 48 feet 8 inches East from the original Southeast corner of Church Avenue and Henley Street; thence, Eastwardly along the South line of Church Avenue, 48 feet, more or less, to the corner of a lot now or formerly owned by R. W. Austin; thence, Southwardly with Austin's line 145.5 feet, more or less, to a stake in the North line of an alley; thence, Westwardly with the North line of said alley, 46 feet 5 inches, more or less, to the West side of a stone corner located at the Southeast corner of a building; thence, Northwardly along the East line of said building, 21 feet, more or less, to the Northeast corner of said building; thence, Westerly with the North line of said building 2 feet 9 inches, more or less, to the West side of another stone corner; thence, Northerly on a line with the West side fo two stones standing on the East of this line, 124.2 feet to the place of BEGINNING: but excluding from the above described tract that certain strip conveyed to S. G. Heiskell by J. W. Brownlee and wife, Glen Walker Brownlee by deed, dated the 6th day of May, 1912, recorded in Deed Book 263, page 189 as follows: BEGINNING at a point in the West line of Mrs. Glen Walker Brownlee's lot, 35 feet Northerly on said line from the North line of an alley; thence, with said West line Southerly 12 feet 8 inches to the Southwest corner of a square stone market set in the ground; thence, Eastwardly with Mrs. Brownlee's line 2 feet 6 inches to the Northeast corner of a frame building; thence, Northerly, parallel with the first line 12 feet 8 inches to a point located 49 feet 10 inches Eastwardly from the East line of Henley Street, thence, Westwardly 2 feet 6 inches to the place of BEGINNING.

BEING the same property conveyed to the Reformed Theological Seminary by deed dated December 31, 1981, of record in Deed Book 1750, page 685 in the Register's Office of Knox County, Tennessee.

with the hereditaments and appurtenances thereto appertaining, TO HAVE AND TO HOLD the said premises to the said Second Parties, their heirs and assigns forever.

And said First Party, for its ilf and for its successors and assigns does hereby covenant with said Second Parties, their heirs and assigns, that it is lawfully seized in fee simple of the premises above conveyed and has full power, authority and right to convey the same, and that said premises are free from all encumbrances except

and that it will forever warrant and defend the said premises and the title thereto against the lawful claims of all persons whomsoever.

Whenever in this instrument a pronoun is used it shall be construed to represent either singular or plural, as the case may demand.

IN WITNESS WHEREOF the said First Party has caused this instrument to be executed and its name to be signed hereto by its President and attested by its Secretary by authority of its Board of Directors the day and year first above written.
Attest
Secretary REFORMED THEOLOGICAL SEMINARY S.)
/ President
Mississippi By Titte Diffe
STATE OF TENEXESSEE, Secretary KNXX COUNTY Sss. Hinds
Before me, the undersigned authority, a Notary Public in and for said County and State
aforesaid, personally appeared.Luder.GWhitlock.& Frank.CHortowith whom I am
themselves personally acquainted, and who, upon oath, acknowledged whoself to be the President & Secretary
of the Reformed Theological Seminary, respectively , the within named
bargainor, a corporation, and that we as such
hame of the corporation by signing the
Witness my hand and seal, at office in Sackson, Miss, this 2/24 day of
My Commission expires MY COMMISSION EXPOSES MARCH AS A COLOR
O Social Administration of the Control of the Contr
Person or Agency Responsible for Payment of Taxes:
vome Tax Exempt Institution (1) 100 15600
Address 50
156) (S6)
BOOK 1880 PAGE 624 Back File Automation
I hereby swear or affirm that the actual consideration or true value of this transfer, which-
ever is greater, is \$60,000 = Affint Mill Ales of the Make Col

* 6 0 0

* 600

F01

WARRANTY DEED

KNOW ALL MEN BY THESE PRESENTS; that

LLOYD G. CAYLOR, surviving tenant by the entirety has bargained and sold, and by these presents does hereby transfer and convey unto the STATE OF TENNESSEE, its successors and assigns, the following described property, to-wit:

> SITUATED, LYING AND BEING in the First Civil District of Knox County, Tennessee, and within the Fourth Ward of the City of Knoxville, Tennessee, said premises lying and being situated on the South side of West Church Avenue in the City of Knoxville, Tennessee. and having a frontage of 50 feet, more or less, thereon and running back between parallel lines in a Southerly direction 145 feet, more or less, to the Northern line of an alley, and being more particularly bounded and described as follows:

BEGINNING at a point in the Southern line of BEGINNING at a point in the Southern line of Church Avenue, distant in a Westerly direction 150 feet, more or less, from the Southwest 01* corner of West Church Avenue and Locust Street, said beginning point being the Northwest corner of Arnold Hotel Properties, Inc. property; running thence in a Southerly direction and approximately at right angles to the Southern line of West Church Avenue, and along the Western line of Arnold Hotel Properties, Inc., 145 feet, more or less, to a point in the Northern 1420129 of an alley; thence in a Westerly direction with the Northern line of said alley and on a 12-30-86 line approximately parallel with the Southern line of West Church Avenue 50 feet, more or less, to a point, formerly the Southeast corner of G. W. Brownlee; thence in a Northerly direction and along the said Brownlee line and approximately parallel with the first line

D1313 3 1535 PARK M (cy) STRAD; herein 145 feet, more or less, to a point in COUNTY

Y ASSESSOR

BEING the same property conveyed to Lloyd G. Caylor and wife, Vianna H. Caylor by deed from Juliette Boyd Zenner, Iva Boyd Franklin and Lelia Boyd O'Neil, heirs of Sallie Rebecca Boyd of record in Deed Book 820, page 411, Register's Office of Knox County, Tennessee.

the Southern line of West Church Avenue,

less to the point of BEGINNING.

Brownlee's northeast corner; thence in an Easterly direction and along the Southern line of West Church Avenue, 50 feet more or

THIS INSTRUMENT PREPARED BY: WILLIAM W. WEEMS, ATTORNEY P. O. BOX 676 HENDERSONVILLE, TN. 37077-0676 ADDRESS NEW OWNERS AS FOLLOWS: STATE OF TENNESSEE . 505 DEADERICK ST., SUITE 1700 NASHVILLE, TN. 37219

This comveyance is made for and in consideration of the sum of ONE HUNDRED FORTY FIVE THOUSAND AND NO/100 (\$145,000.00) DOLLARS, cash in hand paid, receipt of which is hereby acknowledged.

TO HAVE AND TO HOLD the said tract or parcel of land to the STATE OF TENNESSEE that he lawfully seized and possessed of said land in fee simple, has a good right to convey it, and the same is unencumbered.

And LLOYD G. CAYLOR does further covenant and bind himself, his heirs and assigns, to warrant and forever defend the title to the said tract or parcel of land to the said STATE OF TENNESSEE, its successors and assigns, against the lawful claims of all persons whomsoever.

EMC. EVA MAE CAYLOR, wife of LLOYD G. CAYLOR, joins in the conveyance to transfer any right, title or interest she may have in the above described property.

WITNESS OUR HANDS, this 30m day of UttemBen , 1986.

EMIC EVA MAE CAYLOR

Slight B Color man

STATE OF TENNESSEE COUNTY OF KNOX

Personally appeared before me, the undersigned, a Notary Public in and for the above State and County, the within named Lloyd G. Caylor and wife, Eva Mae Caylor, the bargainors, with whom I am personally acquainted, (or proved to me on the basis of satisfactory evidence) and who acknowledged that they executed the foregoing intrument for the purposes therein contained.

WITNESS my hand and official seal, at office in , Tennessee, this 30th day of December 1986.

JULY 18, 1987

Notary Public



Old Supreme Court Building

617 Cumberland Avenue Knoxville, TN 37902

Inquiry Number: 4314471.9

June 04, 2015

The EDR Aerial Photo Decade Package



EDR Aerial Photo Decade Package

Environmental Data Resources, Inc. (EDR) Aerial Photo Decade Package is a screening tool designed to assist environmental professionals in evaluating potential liability on a target property resulting from past activities. EDR's professional researchers provide digitally reproduced historical aerial photographs, and when available, provide one photo per decade.

When delivered electronically by EDR, the aerial photo images included with this report are for ONE TIME USE ONLY. Further reproduction of these aerial photo images is prohibited without permission from EDR. For more information contact your EDR Account Executive.

Thank you for your business.
Please contact EDR at 1-800-352-0050
with any questions or comments.

Disclaimer - Copyright and Trademark Notice

This Report contains certain information obtained from a variety of public and other sources reasonably available to Environmental Data Resources, Inc. It cannot be concluded from this Report that coverage information for the target and surrounding properties does not exist from other sources. NO WARRANTY EXPRESSED OR IMPLIED, IS MADE WHATSOEVER IN CONNECTION WITH THIS REPORT. ENVIRONMENTAL DATA RESOURCES, INC. SPECIFICALLY DISCLAIMS THE MAKING OF ANY SUCH WARRANTIES, INCLUDING WITHOUT LIMITATION, MERCHANTABILITY OR FITNESS FOR A PARTICULAR USE OR PURPOSE. ALL RISK IS ASSUMED BY THE USER. IN NO EVENT SHALL ENVIRONMENTAL DATA RESOURCES, INC. BE LIABLE TO ANYONE, WHETHER ARISING OUT OF ERRORS OR OMISSIONS, NEGLIGENCE, ACCIDENT OR ANY OTHER CAUSE, FOR ANY LOSS OF DAMAGE, INCLUDING, WITHOUT LIMITATION, SPECIAL, INCIDENTAL, CONSEQUENTIAL, OR EXEMPLARY DAMAGES. ANY LIABILITY ON THE PART OF ENVIRONMENTAL DATA RESOURCES, INC. IS STRICTLY LIMITED TO A REFUND OF THE AMOUNT PAID FOR THIS REPORT. Purchaser accepts this Report AS IS. Any analyses, estimates, ratings, environmental risk levels or risk codes provided in this Report are provided for illustrative purposes only, and are not intended to provide, nor should they be interpreted as providing any facts regarding, or prediction or forecast of, any environmental risk for any property. Only a Phase I Environmental Site Assessment performed by an environmental professional can provide information regarding the environmental risk for any property. Additionally, the information provided in this Report is not to be construed as legal advice.

Copyright 2015 by Environmental Data Resources, Inc., All rights reserved. Reproduction in any media or format, in whole or in part, of any report or map of Environmental Data Resources, Inc., or its affiliates, is prohibited without prior written permission.

EDR and its logos (including Sanborn and Sanborn Map) are trademarks of Environmental Data Resources, Inc. or its affiliates. All other trademarks used herein are the property of their respective owners.


Date EDR Searched Historical Sources:


Aerial Photography June 04, 2015

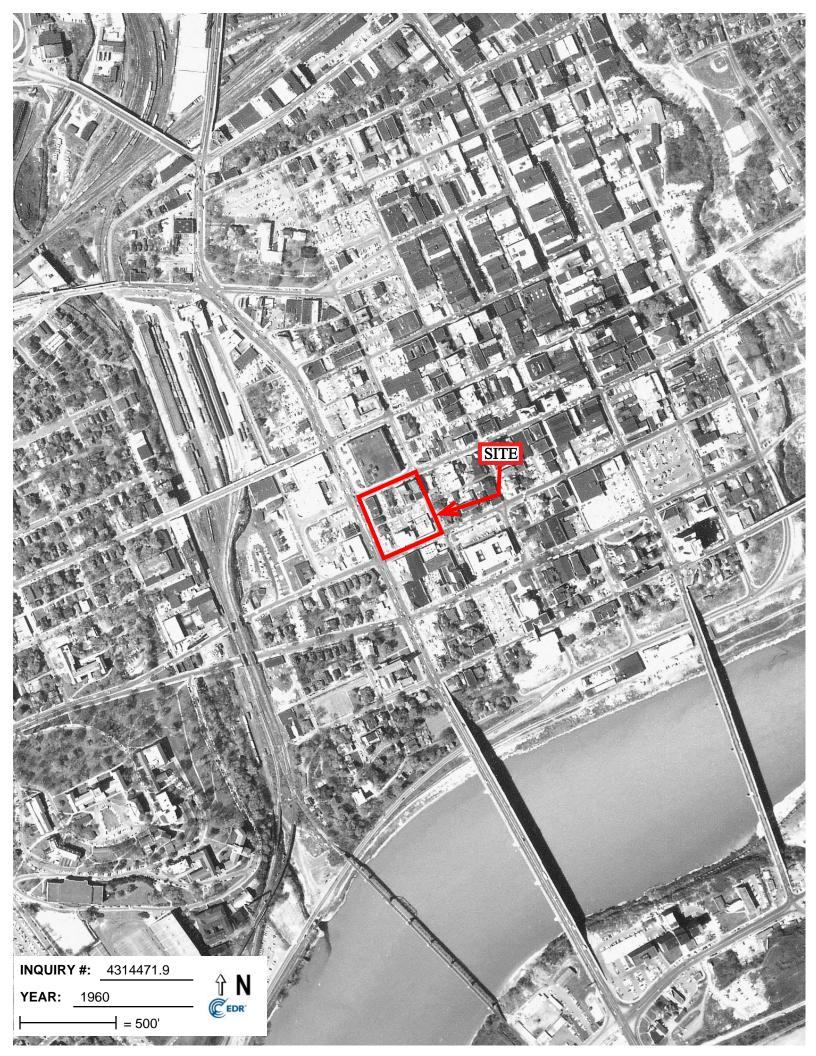
Target Property:


617 Cumberland Avenue Knoxville, TN 37902

<u>Year</u>	<u>Scale</u>	<u>Details</u>	<u>Source</u>
1939	Aerial Photograph. Scale: 1"=500'	Flight Date: March 07, 1939	USGS
1953	Aerial Photograph. Scale: 1"=500'	Flight Date: April 14, 1953	USDA
1960	Aerial Photograph. Scale: 1"=500'	Flight Date: April 18, 1960	USDA
1973	Aerial Photograph. Scale: 1"=500'	Flight Date: April 14, 1973	EDR
1984	Aerial Photograph. Scale: 1"=500'	Flight Date: April 26, 1984	USGS
1988	Aerial Photograph. Scale: 1"=500'	Flight Date: May 27, 1988	USGS
1992	Aerial Photograph. Scale: 1"=500'	Flight Date: March 16, 1992	USGS
1997	Aerial Photograph. Scale: 1"=500'	DOQQ - acquisition dates: March 07, 1997	USGS/DOQQ
2002	Aerial Photograph. Scale: 1"=500'	Flight Date: March 28, 2002	EDR
2006	Aerial Photograph. Scale: 1"=500'	Flight Year: 2006	USDA/NAIP
2007	Aerial Photograph. Scale: 1"=500'	Flight Year: 2007	USDA/NAIP
2008	Aerial Photograph. Scale: 1"=500'	Flight Year: 2008	USDA/NAIP
2010	Aerial Photograph. Scale: 1"=500'	Flight Year: 2010	USDA/NAIP
2012	Aerial Photograph. Scale: 1"=500'	Flight Year: 2012	USDA/NAIP



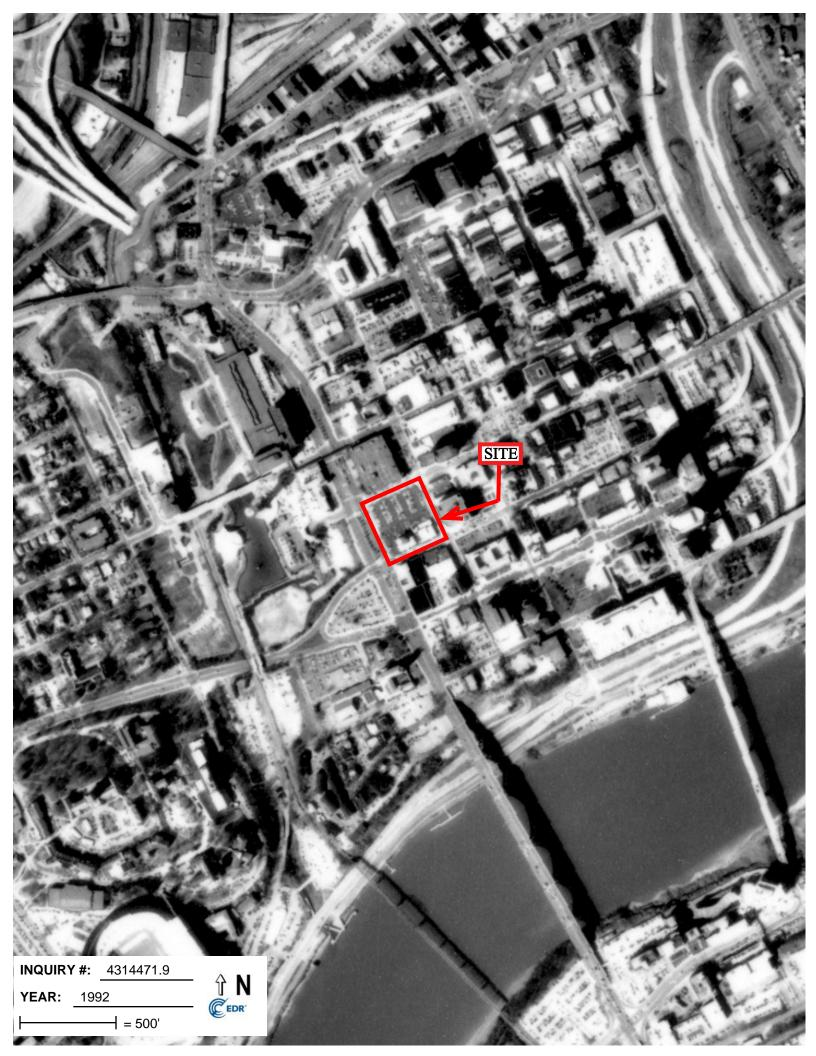


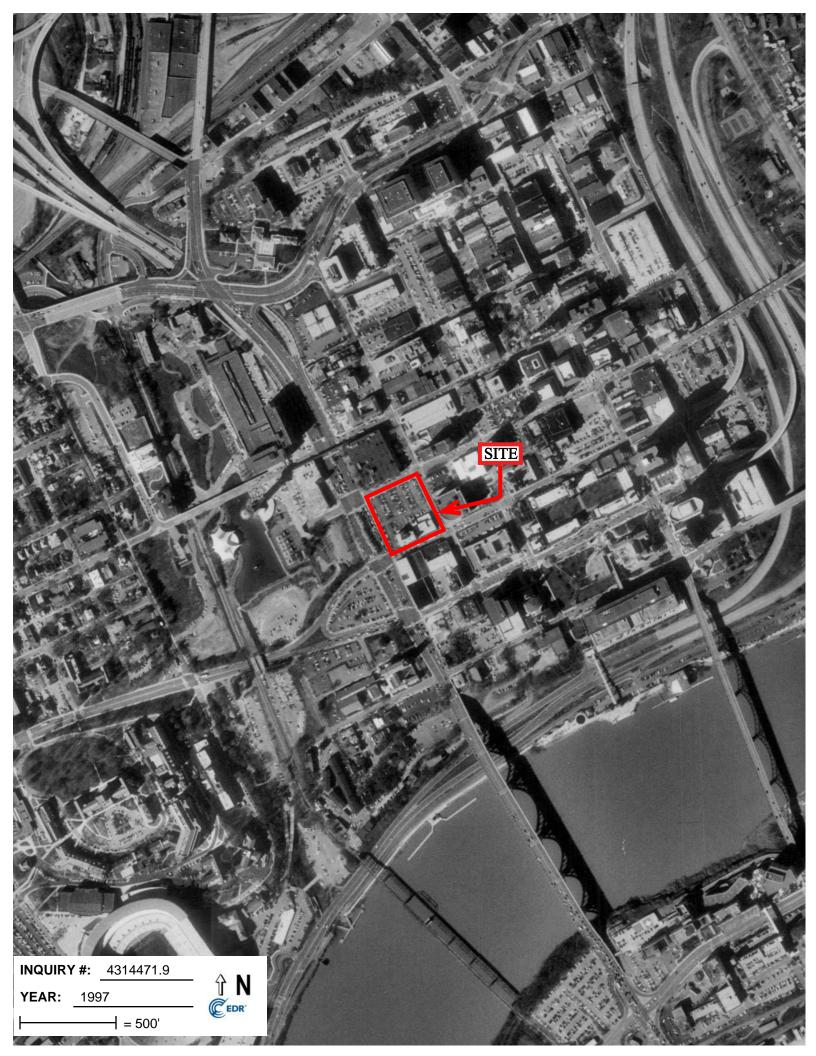


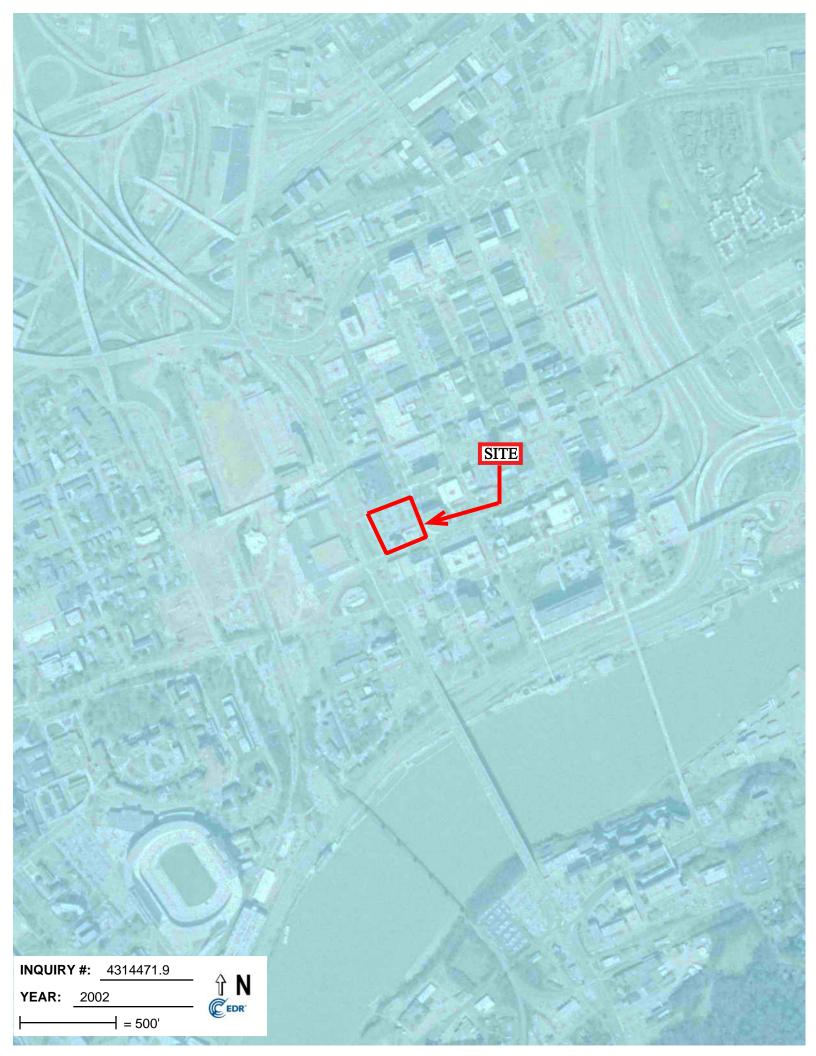


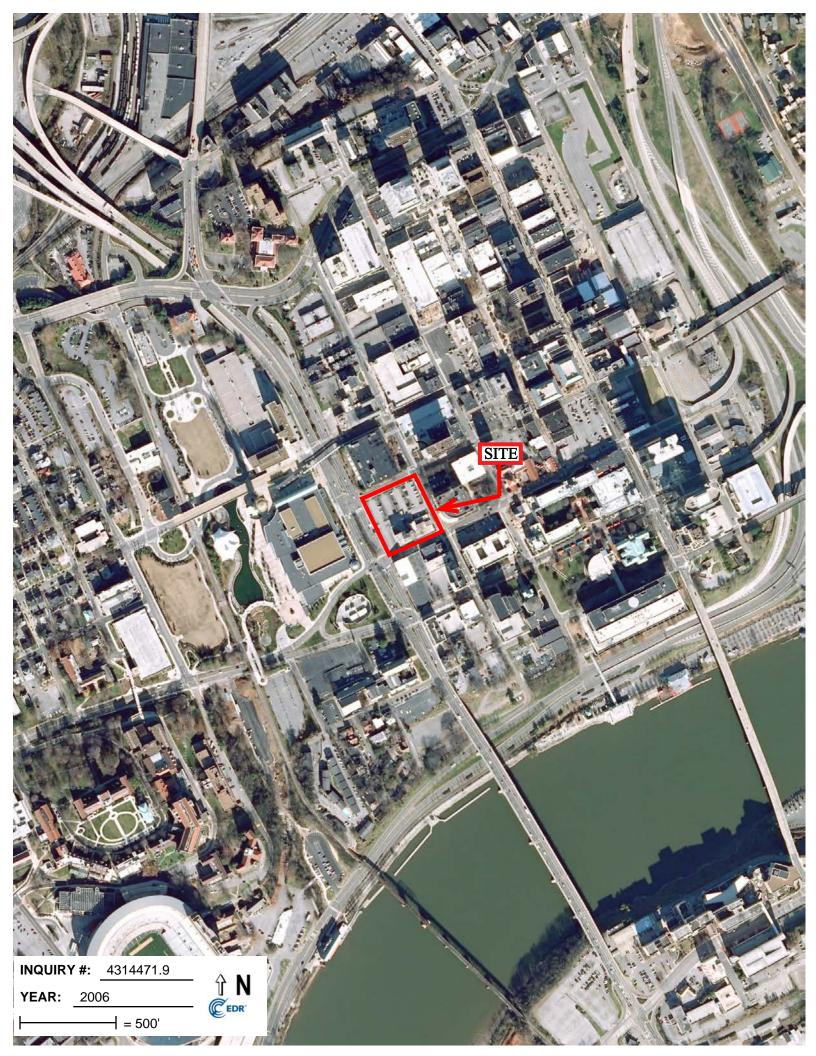


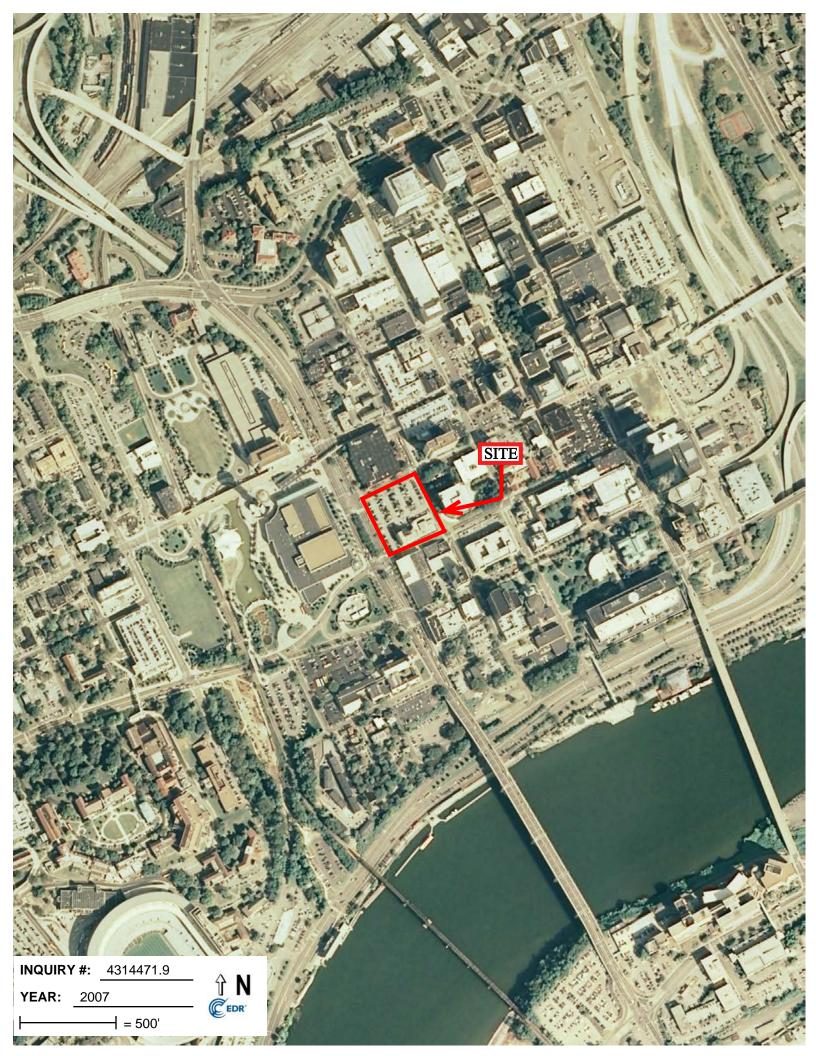


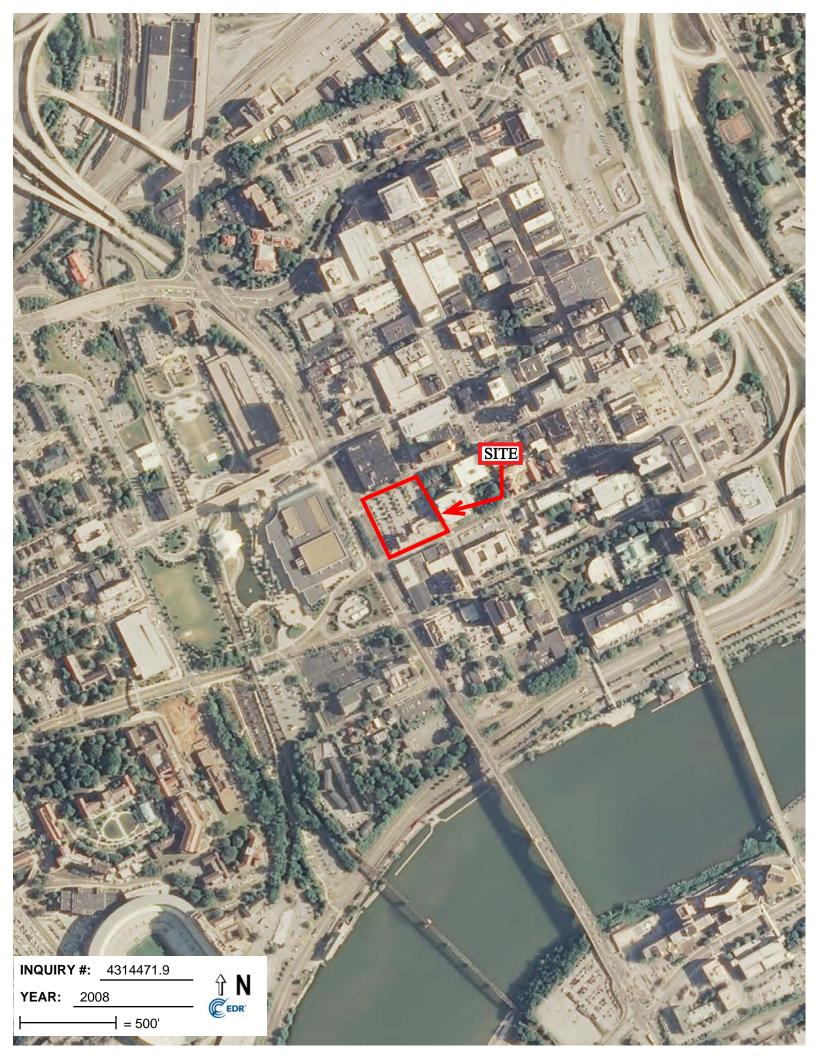




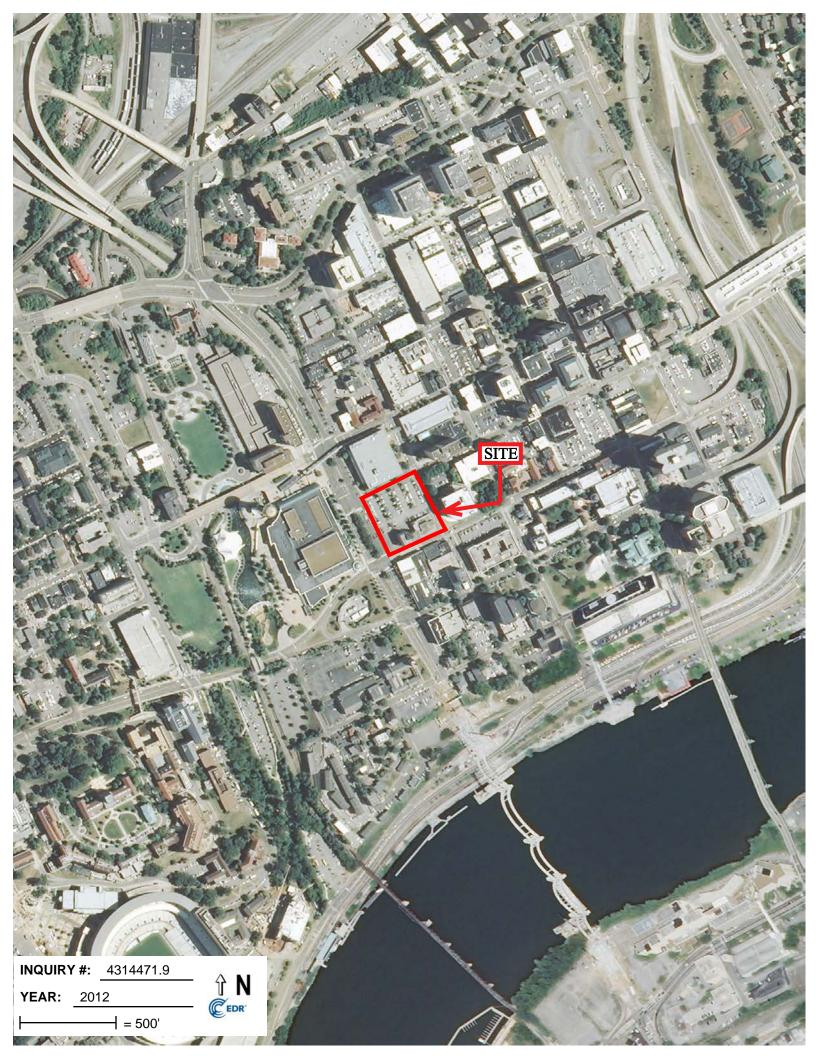












Old Supreme Court Building

617 Cumberland Avenue Knoxville, TN 37902

Inquiry Number: 4314471.5

June 09, 2015

The EDR-City Directory Image Report



TABLE OF CONTENTS

SECTION

Executive Summary

Findings

City Directory Images

Thank you for your business.Please contact EDR at 1-800-352-0050 with any questions or comments.

Disclaimer - Copyright and Trademark Notice

This Report contains certain information obtained from a variety of public and other sources reasonably available to Environmental Data Resources, Inc. It cannot be concluded from this Report that coverage information for the target and surrounding properties does not exist from other sources. NO WARRANTY EXPRESSED OR IMPLIED, IS MADE WHATSOEVER IN CONNECTION WITH THIS REPORT. ENVIRONMENTAL DATA RESOURCES, INC. SPECIFICALLY DISCLAIMS THE MAKING OF ANY SUCH WARRANTIES, INCLUDING WITHOUT LIMITATION, MERCHANTABILITY OR FITNESS FOR A PARTICULAR USE OR PURPOSE. ALL RISK IS ASSUMED BY THE USER. IN NO EVENT SHALL ENVIRONMENTAL DATA RESOURCES, INC. BE LIABLE TO ANYONE, WHETHER ARISING OUT OF ERRORS OR OMISSIONS, NEGLIGENCE, ACCIDENT OR ANY OTHER CAUSE, FOR ANY LOSS OR DAMAGE, INCLUDING. WITHOUT LIMITATION, SPECIAL, INCIDENTAL, CONSEQUENTIAL, OR EXEMPLARY DAMAGES. ANY LIABILITY ON THE PART OF ENVIRONMENTAL DATA RESOURCES, INC. IS STRICTLY LIMITED TO A REFUND OF THE AMOUNT PAID FOR THIS REPORT. Purchaser accepts this Report "AS IS". Any analyses, estimates, ratings, environmental risk levels or risk codes provided in this Report are provided for illustrative purposes only, and are not intended to provide, nor should they be interpreted as providing any facts regarding, or prediction orforecast of, any environmental risk for any property. Only a Phase I Environmental Site Assessment performed by an environmental professional can provide information regarding the environmental risk for any property. Additionally, the information provided in this Report is not to be construed as legal advice.

Copyright 2015 by Environmental Data Resources, Inc. All rights reserved. Reproduction in any media or format, in whole or in part, of any report or map of Environmental Data Resources, Inc. or its affiliates is prohibited without prior written permission.

EDR and its logos (including Sanborn and Sanborn Map) are trademarks of Environmental Data Resources, Inc. or its affiliates. All other trademarks used herein are the property of their respective owners.

EXECUTIVE SUMMARY

DESCRIPTION

Environmental Data Resources, Inc.'s (EDR) City Directory Report is a screening tool designed to assist environmental professionals in evaluating potential liability on a target property resulting from past activities. EDR's City Directory Report includes a search of available city directory data at 5 year intervals.

RESEARCH SUMMARY

The following research sources were consulted in the preparation of this report. A check mark indicates where information was identified in the source and provided in this report.

<u>Year</u>	Target Street	Cross Street	<u>Source</u>
2013	$\overline{\checkmark}$		Cole Information Services
2008	$\overline{\checkmark}$		Cole Information Services
2003	$\overline{\checkmark}$		Cole Information Services
1999	$\overline{\checkmark}$		Cole Information Services
1995	$\overline{\checkmark}$	$\overline{\checkmark}$	Cole Information Services
1992	$\overline{\checkmark}$	$\overline{\checkmark}$	Cole Information Services
1988	$\overline{\checkmark}$		City Directory Co Of Knoxville
1983	$\overline{\checkmark}$		City Directory Co Of Knoxville
1978	$\overline{\checkmark}$	$\overline{\checkmark}$	City Directory Co Of Knoxville
1974	$\overline{\checkmark}$		City Directory Co Of Knoxville
1969	$\overline{\checkmark}$		City Directory Co Of Knoxville
1965			City Directory Co Of Knoxville

RECORD SOURCES

EDR is licensed to reproduce certain City Directory works by the copyright holders of those works. The purchaser of this EDR City Directory Report may include it in report(s) delivered to a customer. Reproduction of City Directories without permission of the publisher or licensed vendor may be a violation of copyright.

FINDINGS

TARGET PROPERTY STREET

617 Cumberland Avenue Knoxville, TN 37902

<u>Year</u>	<u>CD Image</u>	<u>Source</u>
CUMBER	LAND AVE	
2013	pg A1	Cole Information Services
2008	pg A3	Cole Information Services
2003	pg A5	Cole Information Services
1999	pg A7	Cole Information Services
1995	pg A9	Cole Information Services
1992	pg A17	Cole Information Services
1988	pg A20	City Directory Co Of Knoxville
1983	pg A22	City Directory Co Of Knoxville
1978	pg A24	City Directory Co Of Knoxville
1974	pg A26	City Directory Co Of Knoxville
1974	pg A27	City Directory Co Of Knoxville
1969	pg A30	City Directory Co Of Knoxville
1965	pg A32	City Directory Co Of Knoxville

4314471-5 Page 2

FINDINGS

CROSS STREETS

ource

W CHURCH AVE

2013	pg. A2	Cole Information Services
2008	pg. A4	Cole Information Services
2003	pg. A6	Cole Information Services
1999	pg. A8	Cole Information Services
1995	pg. A16	Cole Information Services
1992	pg. A19	Cole Information Services
1988	pg. A21	City Directory Co Of Knoxville
1983	pg. A23	City Directory Co Of Knoxville
1978	pg. A25	City Directory Co Of Knoxville
1974	pg. A28	City Directory Co Of Knoxville
1974	pg. A29	City Directory Co Of Knoxville
1969	pg. A31	City Directory Co Of Knoxville
1965	pg. A33	City Directory Co Of Knoxville

4314471-5 Page 3



CUMBERLAND AVE 2013

	CUMBERLAND AVE 2013
233 401 413 422 521 600 620 1502 1505	JOHN WALLER ST JOHNS CATHEDRAL ST JOHNS CATHEDRAL GULF & OHIO RAILWAYS INC RANDALL FRANKLIN FRANKS CHARLES K CONSTRUCTION CONSUL ROBERT BAILEY WALKER JOHN E C P A IMAGE POINT STA TRAVEL UNIVERSITY OF TENNESSEE

W CHURCH AVE 2013

209	KEYSTONE PLACE CONDIMINIUMS	
314	OCCUPANT UNKNOWN	
314	REPUBLIC PARKING SYSTEM	
320	DOWNTOWN COPY CENTER	
322	EXCEL TRAVEL INC	
400	BART MITCHELL	
100	BLAKNEY TASHA C ATTORNEY	
	CHEROKEE LOFT	
	CRAVENS LORETTA G	
	CYNTHIA MOXLEY	
	ELDRIDGE BLAKNEY & TRANT PC	
	ELDRIDGE DAVID M	
	KEVIN MCHALE	
	TED STALLINGS	
	TODD SPARKS	
	WESTON TROY S	
402	ELPIDIO FELIPE	
	THOMAS STEGALL	
500	COOK MATTHEW ATTY	
	FRIENDS OF THE KNOX COUNTY PUBLIC LI	
	KNOX COUNTY GOVERNMENT	
	KNOX COUNTY PUBLIC LIBRARY SYSTEM	
	KNOXVILLE CITY GOVERNMENT	
	THE KNOXVILLE SPEED	
501	ASPEN DENTAL	
	AUDIO VISUAL	
	STARBUCKS COFFEE	
825	DEWAYNE FLEMMING	

Target Street

Cross Street

Source

Cole Information Services

HENLEY ST 2013

401	FLOOD CONTROL
	HOOVER JOE ATTORNEY AT LAW LAW OFFICE OF M J HOOVER III
500	CHESAPEAKES
500	
	HST INTERIOR ELEMENTS
525	A VIDEO COMPANY
	HOLIDAY INN SELECT DOWNTOWN
	HOLIDAY INN WORLDS FAIR PARK
	WORLDS FAIR PARK & FESTIVAL CENTER
531	STATE DEPARTMENT OF REVENUE
	TENNESSEE STATE GOVERNMENT
600	UNIVERSITY OF TENNESSEE
	UNIVERSITY OF TENNESSEE MEDICAL CENT
701	KNOXVILLE CONVENTION CENTER
810	CREMINS WILLIAM C
	LAW OFFICES OF EDWARD G WHITE M
900	CHURCH STREET UNITED METHODIST PRE S

Target Street **Cross Street** <u>Source</u> Cole Information Services

	CUMBERLAND AVE	2008
000	IOLINI WALLED	
233	JOHN WALLER	
413	SAINT JOHNS CATHEDRAL	
416	STEPHEN DAVES ATTORNEY	
	STIVERS ROBERT M JR	
600	DAVID ROBERTS	
	DON G FRANKS CPA	
	JOHN E WALKER CPA	
	JOHN WALKER	
617	DISTRICT ATTORNEY GEN CONFER	
	TBI CRIME LAB	
	TENN DEPT VETERANS AFFAIRS	
	TENNESSEE BUREAU OF INVESTIGATION	
	TENNESSEE OFFICE ATTORNEY GENERAL	
1107	UNIVERSITY OF TENNESSEE	
1414	BRUCE MCKEE	
	ELIAS J FERNANDEZ	
1502	BURGER KING	
	CAROLYN P BROWN MEM UNV CENTER	
	U T DINING	
	UNIVERSITY OF TENNES DINING SERVICES	
1505	UNIVERSITY OF TENNESSEE COLLEGE OF L	
	UNIVERSITYTENNES	
	511172116111125	

W CHURCH AVE 2008

	W CHURCH AVE	2008
316	ALPHA OMEGA HAIR DESIGN	
320	DOWNTOWN COPY CENTER	
322	EXCEL TRAVEL INC	
400	BART MITCHELL	
	JOHN WOODWARD	
	SARA HEDSTROM	
500	COUNTY OF KNOX	
	KNOX COUNTY PUBLIC LIBRARY SYSTEM	
501	SONS OF REVOLUTION BB2 AUDIO VISUAL	
501	KNOXVILLE HOTEL 2004 LLC	
	MNOXVILLE HOTEL 2004 LLC	

Cole Information Services

HENLEY ST 2008

401	ALLIANCE FOR THE CUMBERLAND
	BREWER INGRAM FULLER ARCHITECTS INC
	C & O PROJECT 231 INC
	CITYVIEW PUBLISHING INC
	JOHN HANCOCK LIFE INSURANCE CO INC
	MORRIS CREATIVE GROUP
	PETER CLAUSSEN RAILROAD OFFICE
	PREMIERE BUILDING MAINTENANCE CORP
	THREE RIVERS RAMBLER
500	AZUR US INC
	BUSINESS BROKER SERVICES LLC
	CHESAPEAKE RESTAURANT
	COM PAC PROPERTIES CORP
	COMMONWEALTH MEBANE LLC
	DOMINION REAL ESTATE
	THE COMMONWEALTH CO
525	COOPER REALTY CO
	HOLIDAY INN KNOXVILLE DOWNTOWN
	KNOXVILLE TOURISM & SPORTS CORP
	REPUBLIC PARKING SYSTEM INC
531	COUNTY OF HAMBLEN
	HUMAN SERVICES TENNESSE DEPT
	MENTAL HEALTH & DEVELOP DS
	NASHVILLE & DAVIDSON COUNTY METRO GO
	TENNES COMMISION ON CHILDREN & YOUTH
	TENNESSEE REVENUE DEPARTMENT
600	CENTER FOR LITERACY STUDIES
	THE INSTITUTE FOR SECURE & SUSTAIN
	THE UNIV OF TN FOUNDATION INC
	UNIVERSITY OF TENNESSEE CONFERENCE
	UNIVERSITY OF TENNESSEE PRESS
701	SHEPARD EXPOSITION SERVICES INC
	SMG
810	KIRK GARY M ATTORNEY AT LAW
	SPINDEL GERI ATTORNEY
	WILLIAM C CREMINS PC
900	CHURCH STREET UNTD METHODIST CH
912	BRENDA KORNEGAY

CUMBERLAND AVE 2003

401	CATHEDRAL BOOKSHOP
	CHRIST CHURCH
	DIOCESE OF EAST TENNESSEE
	EPISCOPAL APPALACHIAN MNSTRY INC
	GOOD SHEPHERD CHURCH
	TYSON HOUSE
	WILLIAM SANDERS
413	ST JOHNS CATHEDRAL
416	BEN W WILLIAMSON JR
	HILL DAVID L ATTY
	LITTLE PEOPLES PLACE
	PRINCE GARY M ATTY
	YOUNG WILLIAM A ATTY
600	BAILEY ROBERTS & BLY PLLC ATTY
	DAVID ROBERTS
	DON FRANKS
	FELDMAN CHIROPRACTIC
	JOHN WALKER
	THOMPSON APPALACHIAN HARDWOODS INC
	WILLI NELSON
617	ATTY GENERAL EMINENT DOMAIN
	SPRM CT & APPELLATE CRT OF TNS
	STATE DEPT OF REVENUE
	TBI CRIME LAB
620	KNOX COUNTY REPUBLICAN PARTY
1107	CUMBERLAND CHILD CARE CTR
1502	US POSTAL SERVICE POST OFFICES

W CHURCH AVE 2003

	W CHURCH AVE	2003
	POWALTOWAL OCCUPATION IN THE WAY	
320	DOWNTOWN COPYCENTER INC	
322 406	EXCEL TRAVEL INC CHARLES ROSS	
420	ALLSTATE	
720	ALLSTATE INSURANCE CO	
	BACK ROOM GALLERY	
	SANDRA HOLLOWAY	
500	FRIENDS OF THE KNOX CNTY PBLC	
	KNOX CNTY PUB LBRRY SYSTM LWSN	
	KNOXVILLE CIVIC CTR	
501	BOYKIN MANAGEMENT CO	
	GOLD LIMOUSINE & DELIVERY	
	ITA MEETING & PRSNTTN SRVC KNOXVILLE HILTON	
	KNOXVILLE HILTON	

Cole Information Services

HENLEY ST 2003

С

CUMBERLAND AVE 1999

7	VETERANS AFFAIRS DEPARTMENT FIELD OFFICE 61
182	RUDY'S
401	CATHEDRAL BOOKSHOP
	DIOCESE OF EAST TENNESSEE EPISCOPAL
	SANDERS WILLIAM E REV
413	ST JOHNS CATHEDRAL
416	DAVES STEPHEN C ATTORNEY
	GASS DANIEL M ATTORNEY
	HILL DAVID L ATTORNEY
	MADDOX MARY ELIZABETH BARNES ATTORNEY
	PRINCE GARY M ATTORNEY
	SUSIE QS PUB & DELI
	TROUTMAN ANDREW CRAIG ATTORNEY
	VENABLE FRANK F JR INVESTMENTS
	VETTORI FRANK Q ATTORNEY
	VOGEL HOWARD H ATTORNEY
	WILLIAMSON BEN W JR ATTORNEY
	YOUNG WILLIAM A ATTORNEY
422	KNOXVILLE ACADEMY OF MEDICINE ALLIANCE
	KNOXVILLE ACADEMY OF MEDICINE PLACEMENT SERVICE INCORPORATED
600	BAILEY ROBERTS & BAILEY PLLC ATTORNEY
	FRANKS DON G CPA TAX REPRESENTATV
	ROBERTS DAVID ATTORNEY
	WALKER JOHN E C P A
617	ATTORNEY GENERAL EMINENT DOMAIN ONLY
	COMPTROLLER OF THE TREASURY COUNTY AUDIT
	STATE DEPARTMENT OF REVENUE
	TENNESSEE BUR OF INVESTIGATION FORENSIC SERVICES DIVISON
	TENNESSEE STAT GOVERNMENT COMPTLR OF THE TRSRY
	TENNESSEE STAT GOVERNMENT VETERANS AFFAIRS DEPARTMENT
	TENNESSEE STATE
620	KNOX COUNTY REPUBLICAN PARTY
	REPUBLICAN
1107	CUMBERLAND CHILD CARE CENTER
	UNIVERSITY OF TENNESSEE HUMAN ECOLOGY COLLEGE OF
1502	U S POSTAL SERVICE POST OFFICES
	UNITED STATES GOVERNMENT UNITED STATES PSTL SERVICE

W CHURCH AVE 1999

314	FUN STOP PHOTO
316	CLAYTON LLOYDS FAMILY HAIR SALON
320	DOWNTOWN COPY CENTER
322	ELLIS SHARP
	EXCEL TRAVEL INCORPORATED
406	CHARLES ROSS
	FOWLER MICHAEL F
	MICHAEL FOWLER
	ROSS FOWLER
420	ALLSTATE INSURANCE COMPANIES SALES OFFICES
	VOLUNTEER VALLEY BUSINESS JOURNAL
500	FRIENDS OF THE KNOX COUNTY PUBLIC LIBRARY
	KNOX CNTY PUB LIBRARY SYSTEMS LAWSON MCGHEE LIBRARY
	KNOX COUNTY PUBLIC LIBRARY SYSTEM
501	BENTLEYS
	HILTON KNOXVILLE

Cole Information Services

HENLEY ST 1999

401 ANTHONY FULLER

BREWER INGRAM FULLER ARCHITECTS INCORPORATED

CLAUSSEN PETE RAILROAD OFFICE

CRAVENS & COMPANY LLC

DOCURIM OF KNOXVILLE

FULLER ANTHONY

GULF & OHIO RAILWAYS INCORPORATED

HANCOCK JOHN INSURANCE

INGRAM LEE ARCHT

JOHN HANCOCK MUTUAL LIFE INSURANCE COMPANY

MORRIS CREATIVE GROUP

PERSONALIZED PHOTOGRAPHY BY JILL SMITH

SOUTHBOUND

500 AZUR US INCORPORATED

CHESAPEAKES

COMMONWEALTH COMPANY

DOMINION REAL ESTATE

HEALTH SYSTEMS OF TENNESSEE

YES TECHNICAL

501 TENNESSEE STATE AMPHITHEATER

525 A VIDEO COMPANY

HOLIDAY INN SELECT DOWNTOWN

KNOXVILLE CONVENTION EXHIBITION CENTER

O R N L EMPLOYEES FEDERAL CREDIT UNION

REPUBLIC PARKING SYSTEM

SWANSON CORPORATION

531 COMMERCE & INSURANCE DEPARTMENT FIRE PREVENTION

COMMERCE & INSURANCE DEPARTMENT INSURANCE DIVISION

ECONOMIC & COMMUNITY DEVELOPMENT DEPARTMENT IND DEVELOPMENT ECONOMIC & COMMUNITY DEVELOPMENT DEPARTMENT MINORITY BUS ENT

EDUCATION DEPARTMENT REGIONAL OFFICE

GOVERNORS REGIONAL OFFICE

HMN SERVICES DEPARTMENT OF DISTRICT II KNOX CNTY OFFICE

HMN SERVICES DEPARTMENT OF SURROUNDING COUNTIES DISTRICT I

HUMAN RIGHTS COMMISSION

KNOX COUNTY LEGISLATIVE DELEGATION

MENTAL HEALTH & MENTAL RETARDATION DEPARTMENT EAST TENNESSEE

REVENUE DEPARTMENT OF TAXPAYER SERVICES DIVISION

TENNESSEE STAT GOVERNMENT CHILD SERVICES DEPARTMENT

TENNESSEE STAT GOVERNMENT COMMRCE & INS DEPARTMENT

TENNESSEE STAT GOVERNMENT ECONOMIC & COMMUNITY DEVELOPMENT

TENNESSEE STAT GOVERNMENT ECONOMIC & COMMUNITY DEVELOPMENT D

TENNESSEE STAT GOVERNMENT GOVERNORS REGL OFFICE

TENNESSEE STAT GOVERNMENT HMN SERVICES DEPARTMENT

TENNESSEE STAT GOVERNMENT KNOX CNTY LEGISLATIVE DELEGAT

TENNESSEE STAT GOVERNMENT MENTAL HEALTH & MENTAL RETARDATION

TENNESSEE STAT GOVERNMENT TENNESSEE COMM ON CHLD & YTH

TENNESSEE STATE GOVERNMENT HUMAN RIGHTS COMMISSION

TENNESSEE STATE GOVERNMENT REVENUE DEPARTMENT

TENNESSEE STATE GOVERNMENT TOURIST DEVELOPMENT

Target Street

Cross Street

Source

Cole Information Services

HENLEY ST

1999

(Cont'd)

531	TOURIST DEVELOPMENT EAST TENNESSEE DIRECTOR
532	TENNESSEE STATE GOVERNMENT HUMAN SERVICES DEPARTMENT
600	ALZHEIMERS DISEASE AND RELATED DISORDERS ASSOCIATION KNOXVI
810	CREMINS WILLIAM C ATTORNEY
	GARY KIRK
	KIRK GARY
900	CHURCH STREET UNITED METHODIST CHURCH
	CHURCH STRET UNITED METHDST CHURCH CHILD CARE CENTER
	CHURCH STRET UNITED METHDST CHURCH CHILD DIR
	CHURCH STRET UNITED METHDST CHURCH PASTORS SECY
	CHURCH STRET UNITED METHDST CHURCH PROGRAM DIR
	CHURCH STRET UNITED METHDST CHURCH SINGLES DIR
	CHURCH STRET UNITED METHDST CHURCH YTH DIR
912	CLIFF KORNEGAY
916	S HAMPTON

CUMBERLAND AVE 1995

	CUMBERLAND AVE 1995	
215	KNOX BONDING CO	
401	CATHEDRAL BOOKSHOP	
	DIOCESE OF EAST TENNESSEE	
413	ST JOHNS CATHEDRAL	
416	COX, BENNETT L	
	DAVES, STEPHEN C	
	GASS, DANIEL M	
	HILL, DAVID L	
	PRINCE, GARY M	
	TROUTMAN, ANDREW C	
	WILLIAMSON, BEN	
	YOUNG, WILLIAM A	
422	KNOXVILLE ACADEMY OF MEDICINE	
	MED STAFF PLACEMENT INC	
600	ATCO	
	COAKLEY JONES CONSTRUCTION CO	
	DAN HODGES	
	DAVID E STEPHENS TAX PRCTNR	
	FRANKS, DON G	
	GIBSON SHERROD COURT REPORTING	
	HODGES, DAN	
	KOCUBA, NETTA	
	MAITLEN, GERANT J	
	NETTA KOCUBA U S DISTRICT COURT DISTRICT JUDGE	
	US DISTRICT COURT DISTRICT SUDGE	
617	ATTORNEY GENERAL	
017	ELKINS, JAMES E	
	INVESTIGATION BUREAU	
	KNOX CO LEGISLATIVE DELEGATION	
	STATE COMPTROLLER	
	VETERANS AFFAIRS DEPT	
620	TRAVEL PROFESSIONALS INTL	
1107	CUMBERLAND CHILD CARE CTR	
1400	ACAD PERSONNEL	
	ACADEMIC AFFAIRS	
	ACCNTNG BUSINESS LAW	
	ADMIN INF SYSTEMS	
	ADMINISTRATION	
	ADMISSIONS	
	ADMISSIONS UNDERGRAD	
	ADVERTISING	
	ADVISING CENTER	
	ADVISING OFFICE	
	ADVISING SERVICES	
	AGRIC & EXTNSN EDUC	
	AIR FORCE ROTC	
	ALUMNI AFFAIRS	
	AMBULATORY	
	ANIMAL SCI SWINE EXT	

Target Street Cross Street Source

✓ - Cole Information Services

CUMBERLAND AVE 1995 (Cont'd)

1400 ANIMAL SCIENCE

ANIMAL SCIENCE RESRCH & TEACHING ANIMAL SCIENCE DAIRY EXTENSION

ANTHROPOLOGY APARTMENT RES HALL AQUATICS OFFICE

ARCHITECTURE & PLANNING COLLEGE

ARCHITECTURE SCHOOL

ARMY ROTC

ART

ART EDUCATION

ASSIGNMENT OFFICE

ASSOC DEAN ACADEMIC AFFAIRS

ASSOC V PRES FOR AG DEVELOPMENT

ASSOC VICE CHAN FOR RESEARCH ADMN

ASSOC VICE CHAN & DEAN OF GRAD SCHL

ASSOC VICE CHAN FOR UNDERGRAD STUDIES

ASST TO DEAN ENGINEER ADVISING

ASST V PRES FOR AG

AUDIOLOGY & SPEECH PATHOLOGY

BAND

BIOCHEMISTRY

BLACK CULTURAL CTR

BOOKKEEPING

BOOKSTORE UT CNTR GENERAL INF

BOOKSTORE UT CTR COMPUTER STORE

BOOKSTORE UT CTR GENERAL BOOK

BOOKSTORE UT CTR TEXTBOOKS

BOTANY

BRANCH LIBRARIES ARCHIVES

BROADCASTING

BUSINESS OFFICE

CAMPUS PLANNING

CAREER SERVICES

CAROUSEL THTR OFC

CARRICK NORTH

CARRICK-SOUTH

CENTRAL LIBRY ADMIN

CENTRAL LIBRY INF

CERTIFICATION

CHANCELLOR

CHEMICAL ENGR

CHEMISTRY

CHILD & FMLY STUDIES

CHILD DVLPMT LABS

CHORAL DIRECTOR

CIVIL ENGINEER

CLASSICS

CLEMENT

CO-OP ENGINEER

Target Street Cross Street **Source** Cole Information Services

(Cont'd) CUMBERLAND AVE 1995

1400 COL OF AGRICULTURAL SCIENCES & NATURAL

> **COMMUNICATIONS EXT** COMNCTNS EXPT STA COMPTNG CTR USER SVC COMPUTER SCIENCE

COMPUTING CENTER

COMPUTING CTR DIR

COMPUTING CTR OPRTNS

CONFERENCE CENTER

CONFERENCES

CONFLICT RESOLUTION

CTR FOR BUSINESS & ECONOMIC RESEARCH

CTR FOR INF STUDIES

CTR FOR MEASUREMENT & CONTROL ENGNRG

CTR FOR TELECOMNCTNS & VIDEO

DEAN

DEAN COL OF VET MED

DEAN'S OFFICE

DEVELOPMENT OFFICE

DEVLPMNT KNOX CMPS

DEVLPMT ALUMNI AFRS

DIR AFFIRM ACT COMPL

DIR AFFRMTV ACTION

DIR OF ADMIN SYSTEMS

DIR OF ALUMNI DEVELOPMENT

DIR OF BUS AFFAIRS

DIR OF PUBLIC REL

DIR OF SUMMER PROGS

DIR OF SUMMER SCHL & SUMMER PROGRAMS

DIRECTOR OF SERVICES

DIRECTOR'S OFFICE

DIST V SUPVR EXTNSN

DOG-CAT APPOINTMENT

ECOLOGY GRAD PROG

ECONOMICS

EDUCATIONAL & COUNSELING PSYCHLGY

EDUCTNL RESRCH & SVC

ELECTRL COMPUTER ENGINEERING

ENGINEER DEVELOPMENT

ENGLISH

ENGLISH LANG INST

ENGRNG RSRCH & TECHG

ENTOMOLOGY & PLANT PATHOLOGY RESRCH &

ENVIRNMNTL PRACTICE RESEARCH & TEACHING

ENVRNMNTL PRACTICE

EVENING SCHOOL

EXEC ASST TO CHANCLR

EXECUTIVE PROGRAMS

EXOTIC PET APPTS

EXOTIC PET INF

CUMBERLAND AVE 1995 (Cont'd)

1400 EXT VET MEDICINE

EXTN AGRICULTURE ECONOMICS &

FACILITIES SERVICES

FINANCE

FINANCIAL AID

FOOD SCIENCE & TECHNOLOGY EXTNSN

FORESTRY WILDLIFE & FISHERIES EXTENSION

FORUM FOR APPLIED RESEARCH & PUBLIC

GENERAL COUNSEL

GEOGRAPHY

GEOLOGICAL SCIENCES

GERMANIC & SLAVIC LANGUAGES

GIBBS

GRAD ADMSNS & RCRDS

GRAD STUDIES IN COMMUNICATIONS

GRADUATE PROGRAMS

GRADUATE SCHOOL OF LIBRY & INF SCIENCE

GRADUATE STUDIES

GREVE

HESS

HISTORIAN

HISTORY

HLTH LEISURE & SFTY

HLTH SVC STUDNT CLNC

HOME ECONOMICS EDUC

HOME ECONOMICS EXT FAMILY ECONOMICS

HOME ECONOMICS EXT HOUSING & ENVRNMNT

HOUSEKEEPING SVCS

HUMES

INDEPENDENT STUDY

INDUSTRIAL ENGR

INST FOR PUBLIC SVC

INSTITUTIONAL RESRCH

INTRAMURAL OFFICE

JOHNSON JOSEPH E DR OFFICE

JOURNALISM

KNOXVILLE CAMPUS

KNOXVL EXPRMNT STA DAIRY FARM

KNOXVL EXPRMNT STA HOLSTON FARM

KNOXVL EXPRMNT STA PLANT SCIENCE FARM

KNOXVL EXPRMNT STA POULTRY FARM

KNOXVL EXPRMNT STA SMALL GRAIN FARM

KNOXVL EXPRMNT STA SUPERINTENDENT

LARGE ANIMAL CLINIC

LIBRARIES BOOK RENEWALS BY PHONE

LIBRARY HOURS

LIBRARY-AG-VET

MAIL & SUPPLY OFFICE

MASSEY

MATERIALS SCI & ENGR

CUMBERLAND AVE 1995 (Cont'd)

1400 MATHEMATICS

MECHANICAL AEROSPACE ENGRNG

MELROSE

MGT SCIENCE PROGRAM

MICROBIOLOGY

MINI-TERM

MINORITY ENGRNG PROG MKTG LOGISTICS TRANS

MORRILL

MUSIC

MUSIC EDUCATION

MUSIC LIBRARY

NEWS CENTER

NON-CREDIT PROGRAMS

NUCLEAR ENGINEER

NURSING COLLEGE

OFC OF SOCIAL WORK RESEARCH & PUB SVC

OFC OF TEACHER EDUC

OFC OF UNIV RELTNS

OFF CAMPUS PROGRAMS

OMBUDSPERSON

ORNAMENTAL LNDSCP DESIGN EXTN

PATHOBIOLOGY

PERSONNEL

PHARMACY COLLEGE OF KNOXVILLE AREA

PHILOSOPHY

PHOTOGRAPHY CENTER

PHYSICAL PLANT DIR

PHYSICS & ASTRONOMY

PLANNING SCHOOL

PLANT & SOIL SCIENCE EXTENSION

PLANT & SOIL SCIENCE RESEARCH & TEACHING

POLITICAL SCIENCE

POWER PLANT

PRESIDENT'S OFFICE

PROCUREMENT PURCHSNG

PROPERTY REAL

PSYCHOLOGY

PUBLICATIONS CENTER

READING CENTER

READMISSIONS

RECREATIONAL SPORTS

REESE

REGISTRAR

RELIGIOUS STUDIES

RENTAL PROPERTIES

RETIREMENT SVCS

ROMANCE LANGUAGES

RURAL PRACTICE

RURAL PRACTICE RESRCH & TEACHING

CUMBERLAND AVE 1995 (Cont'd)

1400 SCI & MECHNCS

SCIENCE ALLIANCE

SECURITY SOCIOLOGY

SPECIAL OCCASIONS & SERVICES CNTR

SPECIAL SVCS EDUC

SPEECH COMMUNICATION

SPEECH COMNCTN

SPEECH SERVICES

SR VICE PRESIDENT

STATISTICAL & COMPUTING SVC

STATISTICS

STRONG

STUDENT AQUATIC CTR

STUDENT CONDUCT

STUDENT EMPLOYMENT

STUDENT FEES

STUDENT LOANS

TECHNOLOGICAL & ADULT EDUCATION

TENNESSEE'S EARLY INTERVENTION SYSTEM

TESTING & EVLUTN CTR

THEATRE

THEATRE TICKETS

TRANSCRIPTS

TRANSPORTATION SVCS

TREAS'S OFC ACCTNG

TREASURER

TRUSTEE'S SEC OF BD

U T POLICE

UNDERGRAD PROGRAMS

UNDERGRAD STUDIES

UNIV CNTR DIR OFC

UNIV CNTR INF DESK

UNIV DINING SVC ADMN

UNIV OF TENN PRESS

UNIVERSITY CENTER CENTRAL TICKET OFC

UNIVERSITY OF TENN CENTER FOR INTL EDUC

UNIVERSITY OF TENN PERSONNEL

UNIVERSITY OF TENN WUTK AM & FM

URBAN PRACTICE

UT JOB LINE TDD

V CHAN ACDMNC AFRS

V CHANCELLOR FOR ADMIN STUDENT AFFRS

V PRES CONTNG ED SYS

V PRES FOR AGRIC

V PRES FOR DEVLPMNT

VETERANS BENEFITS

VETERINARY HOSP LARGE ANIMAL CLINIC

VETERINARY HOSP MEDICAL RECORDS

VETERINARY HOSP DIR

CUMBERLAND AVE 1995 (Cont'd)

1400 VETERINARY MEDICAL RESEARCH FARM

VICE CHAN FOR BUSINESS & FINANCE

VICE CHAN FOR COMPUTING &

VICE CHAN FOR DEVL & ALUMNI AFFAIRS

WASTE MGT INST

WATER RESOURCES CTR

WITHDRAWALS

WUOT FM

ZOOLOGY & ENTOMOLOGY

1502 ALL WAYS TRAVEL INC

US POST OFFICE

1509 ADMSNS & FINCL AID

BUSINESS OFFICE CAREER SERVICES CONTINUING LGL EDUC

DEAN'S OFFICE

DEVLPMT & ALUMNI AFR

INFORMATION

STUDENT RECORDS OFC

1515 UNIVERSITY OF TENN INTERNATIONAL HOUSE

W CHURCH AVE 1995

314	ALLSTATE INSURANCE
	PRYOR BROWN GARAGE
	SANDRA L HOLLOWAY
322	CLANCY OPTICAL CO
400	BARRY A WINSTON OD
	JERRY WINSTON OD
	WINSTON EYE & VISION CTR
	WINSTON, LISA D
404	INCURABLE COLLECTOR
406	FOWLER, MICHAEL F
	ROSS & FOWLER
	ROSS, CHARLES II
420	JUDSON & ASSOC
500	AUDIOVISUAL SERVICES
	BUSINESS INF SVCS
	BUSINESS OFFICE
	CHILDREN'S SERVICES
	CITY DIRECTORY INF
	DIRECTOR'S OFFICE
	LAWSON MC GHEE LIBRARY
	LIBRARY HOURS
	PERIODICALS ROOM
	REFERENCE SERVICES
	TELECOMNCTN DEVICE FOR THE DEAF
501	BUDGET RENT A CAR
	HILTON
618	BOILER INSPECTION
	CHILD LABOR LAWS
	ELEVATOR INSPECTION
	LABOR BOARD
	WAGE & LABOR COMPLNT

HENLEY ST 1995

401 **BIDERMANN RETAIL GROUP BREWER INGRAM FULLER ARCHITECT** BREWER, DAN **BROWN, KENNETH S DOCURIM FULLER, ANTHONY GRAPHIC PURSUITS** K SAM BROWN CPA **L & N SEAFOOD** PETE CLAUSSEN RAILROAD OFFICE PHOTOS BY MISSY 458 MCCROSKY, W 500 **CHESAPEAKES** 501 TENNESSEE STATE AMPHITHEATER 525 A & L GIFT SHOP **CHUCK HENSLEY** HOLIDAY INN . REPUBLIC PARKING SYSTEM **SEARS CAR & TRUCK RENTAL SWANSON CORP WORLDS FAIR PARK & FESTIVAL** 531 **ADMINISTRATION ADMNSTV REVIEW** ADULT PROTECTIVE SVC CHILD ABUSE & NEGLECT CHILDRENS COMMISSION **COMMERCE & INSURANCE DEPT COMNTY SVCS MONITORS CONSUMER AFFAIRS** DAY CARE LICENSING DONS SNACK SHOP **ECONOMIC & COMMUNITY DEV EDUCATION DEPT** FIRE MARSHAL FIRE PREVENTION FIRE PREVENTION INSURANCE DIV **FOSTER CARE LICNSG GOVERNORS OFFICE HUMAN RIGHTS COMMISSION HUMAN SERVICE DEPT** ICC **INVSTGTNS & AUDIT** KNOX COUNTY LEGISLATIVE **LEGAL SERVICES** LEGISLATIVE DELEGATION MENTAL HEALTH DEPT MINORITY BUSINESS ENTERPRISE **QUALITY CONTROL**

REHABILITATION SVCS

REVENUE DEPT

Target Street

Cross Street

Source

Cole Information Services

HENLEY ST 1995 (Cont'd)

SOCIAL SERVICES
SPECIAL INVSTGTNS
TAX ENFORCEMENT
VOCATIONAL REHABILITATION DEPT
VOCATIONAL REHABILITATION SVC
UNIVERSITY OF TENN ADVISORY SERVICE
MIKLES, MARTIN
LATHAM, W
CREMINS, WILLIAM C
GARY KIRK
GOLD KEY CO
HENDRICKS, LAURA
JEAN MUNROE
KIRK, GARY
LAURA HENDRICKS
THOMAS F MABRY
WILLIAM C CREMINS
DAVID, MICHAEL
CHURCH ST UNITED METH CHURCH
CHURCH ST UNITED METHODIST CHR
CHURCH ST UNITED METHODIST CHURCH
OCCUPANT UNKNOWNN
OCCUPANT UNKNOWNN
HALL, RAYMOND
HAMPTON, S
BECKER, ROBERT

Target Street Cross Street

Source

Cole Information Services

CUMBERLAND AVE 1992

401	CATHEDRAL BOOKSHOP DIOCESE OF EAST TENN EPISCOPAL
413	DIOCESE OF EAST TENN EPISCOPAL CATHEDRAL SANDERS WM E RT REV OFFICE ST JOHN'S CATHEDRAL
416	COX BENNETT L ATTY COX, BENNETT L
	DAVES STEPHEN C ATTY DAVES, STEPHEN C
	GASS DANIEL M ATTY O'NEIL PARKER & WILLIAMSON ATTYS
	PRINCE GARY M ATTY TROUTMAN ANDREW C ATTORNEY
	VETTORI FRANK Q ATTY
422	VOGEL HOWARD H ATTY KNOXVILLE ACAD OF MEDICINE
600	AVERY ANTHONY M ATTY BELL H GENE ATTY
	CHRISTENBERRY D A SR ATTORNEY
	FRANKS DON G CPA TAX REPRESENTATIVE FRANKS, DON G
	HANCOCK JOHN MARK ATTORNEY JOHNSON DORRIS H ATTY
	KOCUBA NETTA REPRTR
	KOCUBA, NETTA MAITLEN GERANT J ATTY
	MCCASLAND K D ATTY SANDERS CHAS S ATTY COURT SQ BLDG
	STEPHENS DAVID BOOKKEEPING & TAX U S DISTRICT COURT COURT CLERK
	U S DISTRICT JUDGE JORDAN LEON
617	ELKINS JAMES E BUZZ SENATOR ELKINS, JAMES E
	HUDSON JIM OFC KNOX CO LEGISLATIVE DELEGATION
	MAY JOSEPH R OFC
	ST ATTORNEY GENERAL ST BUREAU OF INVSTGTN FORENSIC SVCS DIV
	ST COMPTROLLER OF THE TREASURY ST VETS AFFAIRS DEPT FIELD OFFICE
	STATE DEPT OF REVENUE SUPREME COURT & TENN SUPREME COURT
620 1000	TRAVEL PROFESSIONALS INTERNATIONAL INC WEDEKIND, TROY A
1001	KROPFF, HOBART B JR
1005 1107	LEDAIN, HARVEY J CUMBERLAND CHILD CARE CENTER
1502	UNIVERSITY OF TENN CUMBERLAND CHILD WORLD TRAVEL SERVICE
1509	ADMISSIONS

Target Street Cross Street Source Cole Information Services

CUMBERLAND AVE 1992 (Cont'd)

1509 ALUMNI AFFAIRS & CONTINUING LEGAL **BUSINESS OFFICE CAREER SERVICES DEAN'S OFFICE DEVELOPMENT INFORMATION** STUDENT RECORDS OFC 1510 U OF T BKSTR SUPLS U OF T BKSTR TEXTBKS 1515 UNIVERSITY OF TENN INTERNATIONAL HOUSE

W CHURCH AVE 1992

210	KNOXVILLE JOURNAL INFORMATION
302	KNOX BONDING CO
306	
308	
312	OFFICE SUPPLY & EQPT
314	LIBERTY BONDING CO
	PRYOR BROWN GARAGE
	SAFETY-PARK
316	SANITARY LAUNDRY DRY CLEANING CO BR OFC
322	
400	WINSTON BARRY A OD PC
	WINSTON EYE & VISION CENTER
	WINSTON H J OD PC
	WINSTON JERRY OD PC
	WINSTON, BARRY A
404	INCURABLE COLLECTOR
406	FOWLER MICHAEL F
	FOWLER, MICHAEL F
	LETTER SHOP THE
	ROSS CHARLES II
	ROSS, CHARLES II
	ROSS-FOWLER
414	V O A RESIDENTS
	VOLUNTEERS OF AMERICA OPEN 24 HOURS
500	AUDIOVISUAL SERVICES
	BUSINESS INF SVCS
	BUSINESS OFFICE
	CHILDREN'S SERVICES
	CITY DIRECTORY INF
	DIRECTOR'S OFFICE
	GENERAL INFORMATION
	LIBRARY HOURS
	PERIODICALS ROOM
	REFERENCE SERVICES
	TTY FOR THE DEAF AUDIO VISUAL DEPT
	TTY FOR THE DEAF REFERENCE DEPT
501	BENTLEY'S
	HILTON-KNOXVILLE
618	BOILER INSPECTION
	CHILD LABOR LAWS
	ELEVATOR INSPECTION
	OCCUPTNL SFTY & HLTH
	WAGE & LABOR COMPLNT
	WRKR'S COMP LOC OFC

HENLEY ST 1992

401	BREWER DAN ARCHT
	BREWER INGRAM FULLER ARCHTS INC
	BREWER, DAN
	BROWN K SAM CPA
	CLAUSSEN PETE RAILROAD OFFICE
	DOCURIM
	EXACT REMODELING
	FISH MARKET THE
	FULLER ANTHONY
	FULLER, ANTHONY
	GALYON BROS CONSTRN
	GRAPHIC PURSUITS
	GREGG CONSTRUCTION CO
	GULF & ALTANTA OIL
	GULF & OHIO RAILWAYS
	GULF & OHIO RESOURCES
	HARKNESS CONSTRN CORP
	INGRAM LEE ARCHT
	L & N SEAFOOD GRILL RESTAURANT
	PENNY LAINE PAPERS
	RUTY TUESDAY RESTRNT
	STATION EIGHTY-TWO LIMITED
	TENNESSEE STAGE CO
500	CHESAPEAKE'S
	FLETCHER JEFF RL EST
	FLETCHER REALTY INC
	FLETCHER, JEFF
	KNOXVILLE CONVENTION & VISITORS BUR
	KNOXVILLE CONVENTION & VISITORS BUR INF
501	TENNESSEE STATE AMPHITHEATER
525	CANTEEN BANQUET & KNOXVL CONVENTION
	KNOXVILLE CONVENTION
530	HOLIDAY INN WORLD'S FAIR
	JOB CORPS SCREENING
	ST EMPLYMNT SECURITY JOB SERVICE
	STATE EMPLOYMENT SECURITY OFFICE
531	ADMINISTRATION
001	ADMINISTRATIVE SVCS
	ADMNSTV REVIEW
	ADOPTION SERVICES
	ADULT PROTECTIVE SVC
	CHILD SUPPORT
	CHLD SUPPORT
	COMNTY SVCS MONITORS
	COUNTY DIRECTOR
	DAY CARE LICENSING
	DON'S SNACK SHOP
	FAMILY ASSISTANCE
	FOSTER CARE SERVICES
	FRANCHISE EXCISE & INCOME TAX

Cole Information Services

HENLEY ST

1992

(Cont'd)

531 INF CONTROL CENTER **INVSTGTNS & AUDIT** KNOX CO LEGISLATIVE DELEGATN **LEGAL SERVICES** MISC & INHERITANCE TAX SVCS QUALITY CONTROL REHABILITATION SVCS SALES TAX DIV SOC SVC INF & RFRRL SOCIAL SERVICES SOCIAL SVCS DIRECTOR **SPECIAL INVSTGTNS** ST BUREAU OF INVSTGTN CRMNL INVSTGTN DIV ST COMMERCE & INS ARSON INVESTIGATION ST COMMERCE & INS CONSUMER AFFAIRS ST COMMERCE & INS FIRE PREVENTION ST COMMERCE & INS POLICY HOLDER SVC ST COMMISSION ON CHILDREN & YOUTH ST ECONOMIC & COMNTY DEVELOPMENT DEPT ST ECONOMIC & COMNTY MINORITY BUSINESS ST EDUCATION DEPT DISTRICT OFFICE ST GOVERNOR'S REGIONAL OFFICE ST HUMAN RIGHTS COMSN ST MENTAL HEALTH DEPT EAST TENNESSEE ST PERSONNEL DEPT EXAMINATION DIV TAX ENFORCEMENT DIV **VOC REHAB SERVICES** 600 **CROWN AMERICAN** HESS'S DEPARTMENT STR HESS'S HENLEY STREET 800 **GILBERT FOR STATE SENATE** 900 CARDER KENNETH L DR CARDER, KENNETH L CHURCH ST UNITED METH CHURCH CHURCH ST UNITED METH CHURCH LEISURE CHURCH STREET UNITED METH DAY CARE CTR KAY TOOMBS H JR DR OFFICE 902 CHURCH ST UNITED METH CHURCH 914 YEARY, TERRY

918

HOOVER, PAUL

Cross

Target Street

Cross Street

Source
City Directory Co Of Knoxville

CUMBERLAND AVE 1988

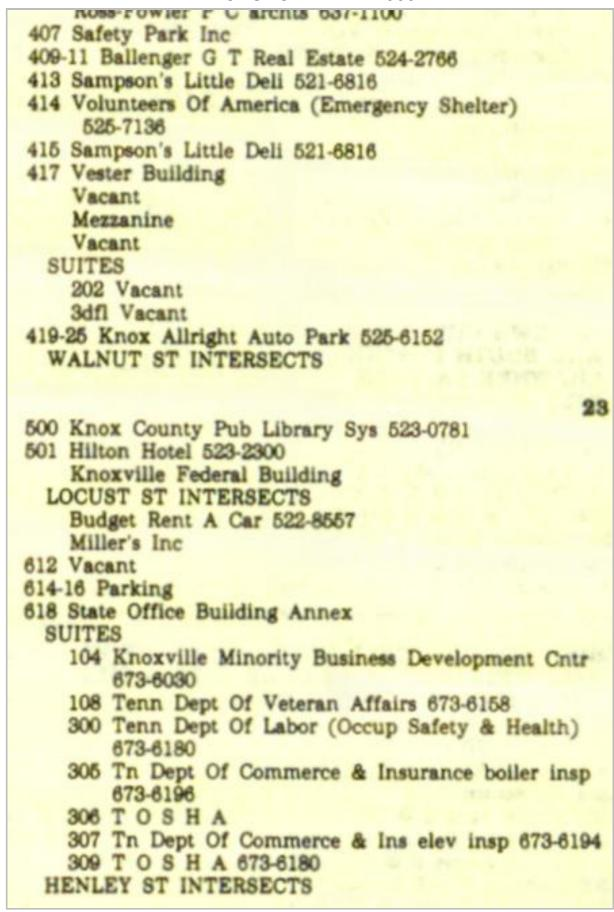
```
to therapeutic tryphosis our
314 Safety Park Garage
318 Appalachian National Life Bldg
319-23 C P I (Pay Meter Parking)
 MARKET ST INTERSECTS
400-12 Safety Park Inc
413 Saint John's Cathedral 525-7347
416 O'Neil Parkei & Williamson lwyrs 546-7190
422 Knoxville Academy Of Medicine 524-4676
  WALNUT ST INTERSECTS
                                                   23
    Knoxv Fed Bldg
  LOCUST ST INTERSECTS
600 Court Square Building
    U S District Court Judge (Ct Rm)
    Suites
    214 U S District Court Clerk (Ofc) 673-5120
    218 Hindman & Associates lwyrs 546-6005
620 Travel Professionals International Inc 637-8800
617 State Office Building 673-6126
  SUITES
    208 Tn Board Of Paroles 673-6010
    3dfl State Ofc Bldg bldg supt's ofc 673-6126
    4thfl Tenn Bd Of Paroles 678-6010
    503 Tennessee Bureau Of Investigation criminal
        investigation div 673-6510
    6thfl Tenn Bur Of Investigation (Forensic Servs
         Div) 673-6209
    607 Tennessee Comptroller (Div County Audit)
        673-6134
    607 Tennessee Comptroller (Div Property
        Assessment) 673-6131
  HENLEY ST INTERSECTS
                                                   261
  ZIP CODE 37916
  NS 11TH ST ENDS
1107 U Of T Cumberland Child Care Center
  SS MAIN AV ENDS
  NS 12TH ST ENDS
1205-17 Univ Of Tenn Jessie W Harris Bldg
        Univ Of Tenn College Of Human Ecology
         974-5221
  NS 13TH ST ENDS
1300 University Of Tennessee 974-3245
1301 Studts
1303 U Of T Textile Materials Research Laboratory
  SS CIRCLE DR BEGINS
```

Target Street Cross

Cross Street

Source
City Directory Co Of Knoxville

W CHURCH AVE 1988



City Directory Co Of Knoxville

HENLEY ST

1988

CLINCH AV INTERSECTS

Sunsphere The

Greater Knoxville Council For The Arts 523-7543

Miller's Parking Garage

600 Miller's Incorporated dept store 521-5899

W CHURCH AV INTERSECTS

State Ofc Bldg (Henley St Ent)

State Ofc Bldg pkg lot

CUMBERLAND AV INTERSECTS

800 Vacant

811 Allright Auto Park

MAIN AV INTERSECTS

900 Church Street United Methodist Church 524-3048

Church St Untited Meth Ch (Church Life Cntr)

gym-meeting rms

Church Street United Methodist Ch Day Care Cntr

524-3511

912*Edwards Jim D

914*Ruiz Gabino

916 No Return

918*Buenaflor Matt 546-1308

W HILL AV INTERSECTS

Target Street Cros

Cross Street

<u>Source</u> City Directory Co Of Knoxville

CUMBERLAND AVE 1983

415 Meter Park 416 O'Neil Parker & Williamson lwyrs 546-7190 422 Vacant 425 St John's Episcopal Church (Side Ent) WALNUT ST INTERSECTS 23 501-05 Safety Park Parking Lot 507 American Red Cross (Knox County Chapter) 637-8326 517-21 Arcade & Parking C P I LOCUST ST INTERSECTS 617 State Office Building 524-7170 SUITES 101 Tenn Tax Enforcement Div 524-2721 103 Tenn Miscellaneous Tax Div (Alcohol & Tob Tax) 524-3405 103 Tenn Dept Of Rev 524-3405 2d Fl Tennessee Dept Of Education (Div Voc Rehab) 546-1212 3d Fl Tenn Supreme Court-Court Of Appeals (Bldg Supt) 524-7170 4thfl Tennessee Dept Of Public Health (Knoxv Br Lab) 525-1149 602 Knox County Legislative Delegation 525-0338 605 Regional Governor's Office 522-1101 606 Tenn Industrial Development Div 522-3191 607 Tennessee Comptroller (Div County Audit) 525-4333 607 Tennessee Comptroller (Div Property Assessment) 525-9449 HENLEY ST INTERSECTS 261 ZIP CODE 37916 NS 11TH ST ENDS 1101 Studts 1107 Studts SS MAIN AV ENDS NS 12TH ST ENDS 1205-17 University Of Tennessee College Of Home Economics 974-5221 Univ Of Tenn Jessie Harris Home Economics Bldg SS CIRCLE DR BEGINS NS 13TH ST ENDS

Target Street

Cross Street

<u>Source</u> City Directory Co Of Knoxville

W CHURCH AVE 1983

525-7136 415 Sampson's Little Deli 521-6816 415b World Travel Serv 417 Vester Building World Travel Service 637-1880 Reports Incorporated colln agey 523-7183 SUITES 200 A A A & Associates Inc 546-8282 3dfl Vacant 419-25 Knox Allright Auto Park WALNUT ST INTERSECTS 23 500 Knoxville-Knox County Public Library 523-0781 501 Hilton Hotel 523-2300 518 Centennial Parking Inc. LOCUST ST INTERSECTS 600 Miller's Inc (Side Entrance) 612 Caylor Lloyd G Dr phys 546-8404 614-16 Meter Park 618 State Office Building (Annex) SUITES 100 Fire Marshal 523-9861 Fire Marshall (Suites 101-102) 104 Renn Dept Of Vocational Rehabilitation 546-1212 108 Tenn Dept Of Veteran Affairs 522-0116 200 Tenn Dept Of Revenue (Special Investigation Unit) 546-8913 202 Tenn Dept Of Revenue (Sls Tax Div) 525-2730 205 Tenn Dept Of Ins 523-9157 210 Tenn Dept Of Revenue (Inheritance Tax) 524-0311 300 Tenn Dept Of Labor (Occup Safety & Health) 525-9334 310 Agency For Surplus Property 522-6850 HENLEY ST INTERSECTS 187

City Directory Co Of Knoxville

HENLEY ST 1983

25

HENLEY ST -FROM END 500 BLK WESTERN AV SOUTH TO HILL AV I EAST OF BROADWAY

ZIP CODE 37902

401 Station Eighty Two 522-1882

FLOORS

Ruby Tuesday restr

2dfi Knoxy Energy Exposition (Exec Ofcs)

3dfl Station Eighty-Two (Ofc) 588-1171

3dfl Harkness Corporation real est developers 522 1882

3dfl Harkness Construction Corp 522 1882 UNION AV INTERSECTS

23

500 Copper Cellar Restaurant

520 Meter Park

530 Tennessee Dept Of Employment Security 546 1260 Holiday Inn Worlds Fair 522-2800

CLINCH AV INTERSECTS

600 Miller's Incorporated dept store 521-5899

701 Allright Auto Park

CUMBERLAND AV INTERSECTS

804-10 Allright Auto Park

811 Worlds Fair

MAIN AV INTERSECTS

900 Church Street United Methodist Church 524-3048 Church Street United Methodist Ch Day Care Unit 524-3511

918 Bradrick Thos D 637-2657 W HILL AV INTERSECTS

City Directory Co Of Knoxville

CUMBERLAND AVE 1978

	(101)*Range J A phys	523-5347
522-2424	- Tenn Supreme Court Bldg	
	612 Vacant	
onserv)		
637-9300		524-9119
		524-340
	(203) Tenn Dept of Educ (Div Voc Rehab)	
525-8433	(303-4) Tenn Dept of Pub Health (Speech	& Hearing
637-9300	Serv)	525-6043
637-2690		637-9232
594-5199		001-0201
	(404) Tenn Dept of Pub Health (Knoxv Br 1	Lab)
522-7144		525-1149
522-7144	(601) Tenn Dept of Human Serv (Adm Revi	
	(602-9) Vacent	524-5446
		525-433
	" Tenn Comptroller (Div Property Ass	
m)		525-944
546-0211	x Henley	
637-2363		524-919
546-9922		523-8178 525-3418
010-3323		523-449
	712½*Cortese W J tree spec	522-053
	714*Martin Tom	
523-0118	" *Moates G R Mrs	000
		637-253
		031-253
ept)		546-852
524-3000	" Overholt R M phys	546-852
ept)	722 Vacant	
older Serv		
Acctg		
neces		546-657
524-3009		
)	(outer) transfer transfer Committee	637-237
iting Dept)	808-10*Torn Down	
		525-443
523-9174		
525-4511	827 Vacant	
E46 0450	830 Maples J P Sheet Mtl Wks	523-582
	ss Barry begins	
	(37916)	
		522-418 522-121
546-9282		522-121
	1014 Snapvent Co	523-678
540-8706	1016*UofT Vol Center	
of Hearings		525-455
637-9300		
	ns 12th ends	
	1205-17 UofT College of Home Economics	
	" UofT Jessie Harris Home Economic	s Bldg
522-8011		
525-9391	1301 Vacant	
	1303 UofT Psychological Center	974-216
	1401 UofT Jas D Hoskins Library, Spec C	Collns
	& Archives	974-446
637-6215		
523-4934		522-750
		974-252
	" UofT Geo C Taylor Law Center	
525-7947	" UofT Legal Clinic	974-233
020 1011		974-336
ers	" Uoil Carolyn P Brown Memo Univ C	
546-7190	1515 UofT Grad Schl of Plang	974-345 974-522
524-4676	1531 UofT Panhellenic Bldg	974-322
trance)	1534 UofT Alumni Bldg	
	(lobby) UofT Alumni Ofc	974-543
	Rooms:	
iut)	(101-02) UofT Alumni Affairs-Knoxv Cam	
pter)	(104) UofT Dept of Computer Science	974-543
	(105-12) UofT Placement Ofc	974-506
524-3031		
	(201) UofT Internatl Servs	
524-3031 524-8416	(201) UofT Internatl Servs " UofT Internatl Student Affairs	974-543 974-110
524-3031	(201) UofT Internatl Servs	974-110
	525-8433 637-9300 524-5123 546-7991 522-7144 522-7144 522-7144 522-7144 522-7144 522-7144 53-9123 546-9923 546-9923 523-0118 637-2363 546-9923 523-0118 637-4211 524-3000 690 690 690 690 690 690 690 690 690	(102)*Vacant

W CHURCH AVE 1978

	W CHURCH AVE 191	U
	opposition	524-1361
407	Safety Park Inc	021-100
	Meter-Park	
	Kut 'N Kurl Beauty Shop	523-9921
	Norman MGTE Realtor	524-2766
	Vols of America osmetics	525-1040
	Vols of America Day Care	525-7136
	Vols of America Elderlyre Center	
		525-0882
	Fretz Realty Co orly Day Care	525-7136
	-B*Coiffures by Mr Brock	523-5137
	Vester Bldg	524-5111
	World Travel Serv	505 300
) Reports Inc colln agcy	525-1880
Suite		540 0000
	-2) AAA Colln Agey	546-8282
	Vacant	
	l) Vacant	
419-	-25 Knox Allright Auto Park	
E00	x Walnut	500 000
	Knoxv-Knox County Pub Library	523-078
	Knox County Old Records Dept	523-3919
	Christenberry Infirmary	522-5158
	t)*Burnett's Opticians	523-202
	Duggan Realty Co	546-0680
	McGhee Properties Ltd	546-2729
	Beauty Garden	522-4817
	Newman & Roberts lawyers	522-6253
	3d fls) Vacant	
	Vacant	
515	Johnston, Shanks & Blackstock law	
		637-298
	Centennial Parking Inc	
523	Allright Auto Park (side ent)	
	x Locust	504 4044
	Miller's Inc dept store	524-4040
	Caylor L G phys	523-813
	-16 Meter Park	
	State Ofc Bldg (annex)	
	Tenn Dept of Ins	523-915
	Tenn Div of Fire Prevention	523-986
(103-	-4) Tenn Dept Economic & Comm Dept Economic & Co	
	Dev Div)	522-319
	Tenn Dept of Veterans Affairs	522-011
	-1-2-4-6) Tenn Div Serv for the Blin	
	Tem Div of Surface Mining	546-478
	Tenn Dept of Rev (Tax Div)	524-031
(300)	Dept of Lab (Occup Safety Health)	525-933
(301)	Tenn Dept of Labor (Prevailing Wa	iges Div)
		525-933
(302)	*Tenn Dept of Labor (Workmen's Co	
		525-9334
(303)	Tenn Dept of Labor (Div of Emp Co	
		525-933
	*Tenn Dept of Labor (Div of Mines	
(305)	Tenn Dept of Labor (Blr & Pressu	
	Div)	525-933
	Tenn Dept of Labor (Elev Safety Di	v) 525-933
**		
	Tenn Dept of Labor (Div of Mines)	525-933
(306)	Tenn Dept of Labor (Div of Mines) Tenn Div of Water Resources	525-933 637-923

HENLEY ST 1978

TIENELI OI 1370	
441'A & B Electronics	525-0433
x Union av	
500 Stubley-Knox Litho Co	523-4567
501-9 Firestone Stores tires	523-6101
506 * Vacant	
515 Cumberland Capacid Corp.	
520 Meter Park	
521-25 Hewglev's Music Shop	
	1311-1111
530 Tenn Dept of Emp Security	11(1416)
535 Partime of Knoxy	
x Clinch av	
600 Miller's Inc dept store	524-4040
603 Miller's Inc buyers ofcs	o. F 11 1 = 1 () 1 ()
607 Miller's Parking Garage	
elasa / recent	
ed 11 Mailler's Titre Carater	东 州 泰二、加州 (
* Charlet 18 18 18 18 18 18 18 18 18 18 18 18 18	
701 Allright Auto Park	
707-11 Vacant	
715 Pinsley Tire Co	The second secon
x Cumberland av	
sal-la Allragat Auto Park	
811 Knoxy Tourist Bureau	· · · · · · · · · · · · · · · · · · ·
817 Knoxy Bd of Realtors	The state of the s
s Main av	
900 Church St United Meth Church	524-3048
" Church St United Meth Church Da Center	y Care
	637-1753
9124 Students	1161 - 1411
914*Rucker F M	

CUMBERLAND AVE 1974

499	CUMBERLAND AVE 197	_
499		52.
266	Knoxville Academy of Medicine	524
	StJohn's Esiscopal Church	525-7347
_	x Walnut U S P O & Court Hse	
	or Offices see Main av Northwest cor Walnu	
	Cardwell P H phys	522-0808
**	Faulkner F A phys	525-7326
	Evans A M Mrs	
	Apartments	
(19)	Vacant	
(20)	Manley S G Miss	524-8572
(21)	Wade C M	523-5669
(22)	Wade Cora Miss	523-7775
**	Pangle A W Mrs	
(bsm	t) Jacks Edgar	
	Amer Red Cross (Knox County Chapt	er)
001	remot red cross (relies county chape	524-3031
517	Walker Letter Shop	524-8651
		524-7558
	Dougherty J H phys	024-1000
	Apartments	523-3889
	Lane I E Miss	523-300
	Vacant	
	Lu J C	
Roon		
	Smeltzer C C phys	522-2128
	Whittington J W phys	
(102)	Range J A phys x Locust	523-5347
	Tenn Supreme Court Bldg	
	Vacant	
	State Ofc Bldg	
Roon		
	Canteen	524-9119
	Tenn Dept of Revenue	524-3405
(203)	Tenn Div of Voc Rehab	546-1212
(304)	Tenn Div of Voc Rehab Tenn Dept Speech & Hearing Serv	525-6043
(305)	Tenn Dept of Pub Health (Dental Serv	Div)
	The second secon	524-2779
(401-	3) Tenn Dept of Pub Health (East Ten	n Reg Ofe
		THE RESERVE TO SERVE THE PARTY OF THE PARTY
		524-2779
	Tenn Dept of Pub Health (Knoxv Br L	
(404)		ab) 525-1146
(404)		ab) 525-1146
(404)	Tenn Dept of Pub Health (Knoxy Br I. Tenn Dept of Pub Welfare (Adm Revi	ab) 525-1149 ew Units
(404) (601)	Tenn Dept of Pub Welfare (Adm Revi	ab) 525-1149 ew Unit) 524-5446
(404) (601) (602-	Tenn Dept of Pub Welfare (Adm Revi	ab) 525-1149 ew Unit) 524-5446 546-7914
(404) (601) (602-	Tenn Dept of Pub Welfare (Adm Revi	sab) 525-1149 ew Unith 524-5446 546-7914 Adm)
(404) (601) (602- (606)	Tenn Dept of Pub Welfare (Adm Revi 3) Govs Ofc Tenn Dept of Educ (Div of Finance &	ab) 525-1149 ew Unith 524-5446 546-7914 Adm) 522-0116
(404) (601) (602- (606)	Tenn Dept of Pub Welfare (Adm Revi 3) Govs Ofc Tenn Dept of Educ (Div of Finance & Tenn Dept of Educ (Schl Food Serv)	ab) 525-1149 ew Unit) 524-5446 546-7914 Adm) 522-0116 522-0116
(404) (601) (602- (606)	Tenn Dept of Pub Welfare (Adm Revi 3) Govs Ofc Tenn Dept of Educ (Div of Finance & Tenn Dept of Educ (Schl Food Serv) Tenn Dept of Educ (Spec Educ Div)	ab) 525-1149 ew Unit) 524-5446 546-7914 Adm) 522-0116 522-0116
(404) (601) (602- (606)	Tenn Dept of Pub Welfare (Adm Revi 3) Govs Ofc Tenn Dept of Educ (Div of Finance & Tenn Dept of Educ (Schl Food Serv) Tenn Dept of Educ (Spec Educ Div) x Henley	ab) 525-1149 ew Unit) 524-5446 546-7914 Adm) 522-0116 522-0116
(404) (601) (602- (606) "	Tenn Dept of Pub Welfare (Adm Revi 3) Govs Ofc Tenn Dept of Educ (Div of Finance & Tenn Dept of Educ (Schl Food Serv) Tenn Dept of Educ (Spec Educ Div) x Henley Karnes Parkg Lot	ab) 525-1149 ew Unit) 524-5446 546-7914 Adm) 522-0116 522-0116 522-0116
(404) (601) (602- (606) "	Tenn Dept of Pub Welfare (Adm Revi 3) Govs Ofc Tenn Dept of Educ (Div of Finance & Tenn Dept of Educ (Schl Food Serv) Tenn Dept of Educ (Spec Educ Div) x Henley	ab) 525-1149 ew Unit) 524-5446 546-7914 Adm) 522-0116 522-0116 522-0116
(404) (601) (602- (606) " 710 711	Tenn Dept of Pub Welfare (Adm Revi 3) Govs Ofc Tenn Dept of Educ (Div of Finance & Tenn Dept of Educ (Schl Food Serv) Tenn Dept of Educ (Spec Educ Div) x Henley Karnes Parkg Lot Stand Tire Co (Div of Tinsley Tire Co	ab) 525-1149 ew Unit) 524-5446 546-7914 Adm) 522-0116 522-0116 522-0116 524-9195 o) 523-8179
(404) (601) (602- (606) "" 710 711	Tenn Dept of Pub Welfare (Adm Revi 3) Govs Ofc Tenn Dept of Educ (Div of Finance & Tenn Dept of Educ (Schl Food Serv) Tenn Dept of Educ (Spec Educ Div) x Henley Karnes Parkg Lot Stand Tire Co (Div of Tinsley Tire Co	ab) 525-1149 ew Unit) 524-5446 546-7914 Adm) 522-0116 522-0116 522-0116 524-9195 o) 523-8179 525-3415
(404) (601) (602- (606) "" 710 711 712	Tenn Dept of Pub Welfare (Adm Revi 3) Govs Ofc Tenn Dept of Educ (Div of Finance & Tenn Dept of Educ (Schl Food Serv) Tenn Dept of Educ (Spec Educ Div) x Henley Karnes Parkg Lot Stand Tire Co (Div of Tinsley Tire Co Peek E W & Co publis Goeltz J D pub acct	ab) 525-1149 ew Unit) 524-5446 546-7914 Adm) 522-0116 522-0116 522-0116 524-9195 o) 523-8179 525-3415 523-4497
(404) (601) (602- (606) "" 710 711 712	Tenn Dept of Pub Welfare (Adm Revi 3) Govs Ofc Tenn Dept of Educ (Div of Finance & Tenn Dept of Educ (Schl Food Serv) Tenn Dept of Educ (Spec Educ Div) x Henley Karnes Parkg Lot Stand Tire Co (Div of Tinsley Tire Co Peek E W & Co publis Goeltz J D pub acct Moates W C	ab) 525-1149 ew Unit) 524-5446 546-7914 Adm) 522-0116 522-0116 522-0116 524-9195 o) 523-8179 525-3415 523-4497 524-0939
(404) (601) (602- (606) 710 711 712 714 717	Tenn Dept of Pub Welfare (Adm Revi 3) Govs Ofc Tenn Dept of Educ (Div of Finance & Tenn Dept of Educ (Schl Food Serv) Tenn Dept of Educ (Spec Educ Div) x Henley Karnes Parkg Lot Stand Tire Co (Div of Tinsley Tire Co Peek E W & Co publis Goeltz J D pub acct Moates W C Avera J W phys	ab) 525-1149 ew Unit) 524-5446 546-7914 Adm) 522-0116 522-0116 522-0116 524-9195 o) 523-8179 525-3415 524-9939 524-9636
(404) (601) (602- (606) 710 711 712 714 717	Tenn Dept of Pub Welfare (Adm Revi 3) Govs Ofc Tenn Dept of Educ (Div of Finance & Tenn Dept of Educ (Schl Food Serv) Tenn Dept of Educ (Spec Educ Div) x Henley Karnes Parkg Lot Stand Tire Co (Div of Tinsley Tire Co Peek E W & Co publis Goeltz J D pub acct Moates W C Avera J W phys Harb J W phys	ab) 525-1149 ew Unit) 524-5446 546-7914 Adm) 522-0116 522-0116 522-0116 524-9195 o) 523-8179 525-3415 524-9939 524-9638
(404) (601) (602- (606) 710 711 712 714 717	Tenn Dept of Pub Welfare (Adm Revi 3) Govs Ofc Tenn Dept of Educ (Div of Finance & Tenn Dept of Educ (Schl Food Serv) Tenn Dept of Educ (Spec Educ Div) x Henley Karnes Parkg Lot Stand Tire Co (Div of Tinsley Tire Co Peek E W & Co publis Goeltz J D pub acct Moates W C Avera J W phys Harb J W phys	ab) 525-1149 ew Unit) 524-5446 546-7914 Adm) 522-0116 522-0116 522-0116 524-9195 o) 523-8179 523-8415 524-9939 524-9939 524-9636

CUMBERLAND AVE 1974

CUME	BERLAND AV SW (CONTINUED)	
**	rear Overholt R M phys	546-8521
. 11	Avery R B phys	546-8521
**	Avery S B phys	546-8521
**	Ebenezer Albert phys	546-8521
722	Vacant	
724	Vacant	
	x B'way	
800	Vacant	
801	Gastrointestinal Assocs phys	546-6570
**	rear Abercrombie Radiological Co	nsultants Inc
		522-5181
803	Woodshed Lounge (The)	
	Vacant	
810	Prosthetic Serv Co	522-2490
819	Bradley's Jim Steak Hse	525-2331
11	Sound Showcase (The) night club	525-3533

W CHURCH AVE 1974

- ·	vacant	
419 T	orn Down	
421 T	orn Down	
423 T	orn Down	
425 7	forn Down	
	x Walnut	
500 H	Cnoxy-Knox County Pub Library	523-0781
" F	Cnox County Old Records Dept Annex	X
		523-3919
501 (Christenberry Infirmary	522-5155
" (Christenberry Optical Dispensary	523-2021
505 V	acant	
507 H	Beauty Garden	522-4817
	Newman & Roberts lawyers	522-6253
	Darnall Wm	524-2444
	Manpower Temporary Servs	523-5166
511 N	Natl Bldg	
	auto Bus Counselors Colin Serv	523-5195
	Automated Mgmt Systems	525-9869
	Coiffeurs By Mr Brock	524-5111
	Harrington Ins Agey	525-5147
	ohnston, Shanks & Blackstock lawy	ers
		637-2981
518 A	Allright Auto Park	
523 /	Allright Auto Park	
	x Locust	
1	Miller's Inc dept store	524-4040
612 (Caylor L G phys	523-8135
614-1	6 Safety Park Inc	
618 8	State Ofc Bldg (annex)	
(100-2)) Tenn Game & Fish Comm	524-2597
(104)	Tenn Staff Div for Industl Devel	522-3191
(108)	Tenn Div Veterans Affairs	522-0218
(200 - 0)	1-04) Tenn Div Serv for the Blind	525-5195
(203)	Tenn Dept of Ins	523-9157
(208)	Tenn Div Fire Prevention	523-9861
(210)	Caucus Room	
4	Tenn Div of Water Resources	637-9232
(302)	Tenn Dept of Labor (Const Safety)	525-9334
	Tenn Dept of Labor (Blr & Pressure	
	Div)	525-9334
11	Tenn Dept of Labor (Elev Safety)	525-9334
	Tenn Dept of Labor (Female Child	
	The state of the s	525-9334
**	Tenn Dept of Labor (Prevailing Was	
	, , , , , , , , , , , , ,	525-9334

W CHURCH AVE 1974

**	Tenn	Dept of	Labor	(Work	man's Co	omp) 525-9334
(306)	Tenn	Dept of	Labor	(Div o	f Mines)	525-5011
					f Mines (
					(Div of	
			ning) Henley			546-4783

<u>ruiget ouest</u>

HENLEY ST 1974

HENLET ST 1974	
41 # Vacant	
420 Wometeo Blue Circle restr	
422 Vacant	
425 Black & Co	
The distance serve ()	
es freeds ends	
440 Henley Street Garage & Wrenke	
	544 563 + 7
441 Vacant	
x Union as	
500 Stubley-Enox Litho Co	15 1 1 1 1 1 1 1 1 1 1 1 1 1 1 1 1 1 1
501-9 Eurestone Stores Tares	
515 Cumberland Capitol Corp.	
520 Safety Park	
521-25 Hewgley's Music shop	4 T #
529 Vacant	
530 Tenn Dept of Imp security	14 - 12+11
x Cleach av	
600 Miller's fac dept store	4460 447
601-9 Millers Parking Garage	
607 Women's Clinic	
611 Millers fire Center	to chance the second se
x Church av	
701 Credit Thrift of Amer	12 ,- 171
707-11 Vacant	
715 1118 V 1110 ()	52 - 12-1
X ("appropriate the state of th	
#04-10 Allr tht Auto Park	
*11 Knoxy Tourist Batcha	D 20 1 10 10 10 10 10 10 10 10 10 10 10 10
*15 Allment Park Lot	
817 Enoxville Board of healtors	
Multiple Listing Serv	
x Main av	
900 Mentgomers's linus to if he	· · · · · · · · · · · · · · · · · · ·
912 Karra an Marilana	
912) Studients	
914 Vacant	
916 Vacant	
91 × Vacant	
thurch st United Mark Charen	21.301.
" Church 5t I mited Moth Church d	
CRHIEF	5 H 12 H 15 H 15 H 15 H 15 H 15 H 15 H 1
Knows United Stath offer	1 apres 1
& Hill is	- The T 111 T 200 F
Canada C. C. C. Caralle Caralle Company of the Company of the Caralle Company of the Carall	

CUMBERLAND AVE 1969

COMDENEAND AVE 1909	
507 Amer Red Cross (Knox County	
Chapter) 524-3031	
517 Vacant	
" Dougherty J H phys 524-7558	5
buterizer C C DI (storage)	
521 Apartments	
(5) Lane I E Miss	
Lane I G Miss	
(6) Morris R W	
" Whittington J W phys 522-212!	
	,
Rooms:	
(100) Smeltzer C C phys 522-2125	5
(102) Range J A phys 523-5347	7
(200) Boyton E L Mrs 525-4035	
(201-4) Farrar J T 523-3976	
(203) Gentry T T Mrs 525-7229	,
x Locust	
Tenn Supreme Court Bldg	
606 Master Brake Shop 525-7366	5
617 State Ofc Bldg	
(100) Snack Bar (The)	
(103) Tenn Dept of Rev 523-3406	
(202-8) Tenn Div of Vocational Rehab	•
546-1212	
(208) Waters W C ofc 546-1212	2
(302) Tenn Dept of Pub Health	
(East Tenn Reg ofc)	
(storage)	
(303-4) Tenn Dept Speech & Hearing Serv	,
525-6043	
(305) Tenn Dept of Educ (Dental Serv	
Div) 524-2779	,
(401-3) Tenn Dept of Pub Health (East	
Tenn Reg Ofc)	
524-2779)
(404) Tenn Dept of Pub Health (Knoxv	
Br Lab) 525-875	7
(601) Tenn Dept of Pub Welfare (Adm	
Review) 524-5440	2
(601) Tenn Dept of Pub Welfare (Region	
(601) Tenn Dept of Pub Wenare (Region	0
Ofc II) 524-5446	
(603) Tenn Dept of Educ (Div of Veterans	
Educ) 522-6850	0
(603) Tenn Dept of Educ (surplus pro-	
perty agey) 522-6850	0
(606) Tenn Dept of Educ (Schl Lunch	75.1
Div) 522-4793	3
(606) Tenn Dept of Educ (Spec Educ Div	
	2
Reg ofc) 522-4793	3
x Henley	
710 Karnes Parkg Lot	
711 Standard Tire Co (Div of Tinsley	
Tire Co) 523-8179	
to we do for our	

W CHURCH AVE 1969

505 Vacant	
" Vacant	
507 Knoxv Hearing Aid Co	524-8530
" Style Beauty Shop	524-1021
" Darnall W M	524-2444
509 Manpower Inc employm	
bus manpower inc employa	523-5166
are no a Condan	522-4817
511 Beauty Garden	322-4011
511½ Natl Bldg	FOE 5147
" Harrington Ins Agcy	525-5147
(204) Burke J H lawyer	523-5195
(205-6) Vacant	D PRINCE AND
512 First Congregational C	hurch (Annex)
515 Vacant	
518 Allright Parking Lot	
522 Layman R P phys	525-8166
522½ Vacant	
523 Allright Parkg Lot	CHECOMY OF
x Locust	
- Miller's Inc dept store	524-4040
612 Caylor L G phys	523-8135
614-16 Safety Park Co	020 0100
(102) Tenn Game & Fish Con	mmingion
(102) Tenn Game & Fish Co	524-2597
11 mm 1	
(103) Tenn Dept of Industria	
CONTRACTOR OF THE PROPERTY OF	522-3191
(103) Tenn Staff Div for Ind	
(108) Tenn Div Veterans Aff	airs
	522-0218
(200-4) Tenn Div Services for	
Blind	525-5195
(203) Tenn Dept of Ins & Bar	nking
	523-9157
(208) Tenn Div of Fire Prev	ention
The same of the sa	523-0159
(210) Tenn Dept of Correction	
	& Paroles)
Production	523-7158
(302) Tenn Dept of Labor (B	
	525-9334
(302) Dept of Labor (Const	
	525-9334
(302) Tenn Dept of Labor (F	
(302) Tenn Dept of Labor (P	
wage scal	
DESCRIPTION OF THE PARTY OF THE	525-9334
(302) Tenn Dept of Labor (W	/orkmans
compensat	
A STATE OF THE PARTY OF THE PAR	525-9334
(306) Tenn Dept of Labor (D	iv of mines)
	522-5011
x Henley	MILES OF THE

ıarget ətreet

Cross Street

<u>Source</u>

City Directory Co Of Knoxville

HENLEY ST 1969

	and the second s	actions is show and one for more to during	a language from the season of season abundances and decimal and the fact of the season and their selection and the season and
ENLEY SW -	CONTO		
711 Vacant			
715 Tinsley	Tire Co		525-0286
716 Torn do	wn		
	x Cum	berlan	dav
804-10 Roge	rs & Co In	c (usec	car lot)
811 Knoxv T			
815 Morris	Joe Sinclai	r Serv	ice Sta
			524-4444
	x Main	av	
900 Chesney	Bros Gulf	Sta	524-9553
912 Vacant			
912 Vacant			
914 Vacant			
916 Vacant			
918 Vacant			

CUMBERLAND AVE 1965

3 Gaston B E	404 Tenn Dept of Pub Health (Knoxv Br
4 Clarke Rose Miss	Lab) 525-8757
Clarke Lake Miss	5th fl Tenn Dept of Pub Health 525-8757
Gouffon Helen Miss 522-8780	601 Tenn Dept Pub Welfare (adm review) 522-4732
5 Jones Minnie Miss Jones Emma Miss	Tenn Dept Pub Welfare (Region II
Jones Gladys Miss 522-4338	Ofc) 524-4732
6 Slover Nell Miss	603 Tenn Dept of Educ (agey surplus
Slover Nancy Miss	property) 522-6850
Slover Thuld Miss 523-7307	606 Tenn Dept of Educ (Spec Educ Div
bsmt Vacant	Reg Ofc) 522-4793 Tenn Dept of Educ (Schl Lunch Div)
410 Apartments 1 East Tenn Heart Assn 524-3338	522-4793
2 Atkins H F lawyer 523-4848	607 Tenn Game & Fish Comm (communi-
3 Hood F H Mrs 522-5958	cation sect) 525-4321
4 McVey M W Miss 523-0250	Tenn Game & Fish Comm (Law
5-6 Ford A W Mrs 525-2903	Enforcement Div) 525-4321 Tenn Game & Fish Comm (Pub
413 StJohn's Episcopal Church (ofc) 525-7347	Relations) 525-4321
416 Consolidated Parkg Co	(Cumberland av SW contd)
422 Knoxy Academy Of Medicine Library	x Henley
524-4676	710 Karnes Parkg Lot
425 StJohn's Episcopal Church 525-7347	711 Stand Tire Co Div Tinsley Tire Co
x Walnut	523-8179
sw cor US PO & Court Hse	712 Peek E W & Co (publishers) 525-3415 525-3415
(For offices see Main ay northwest cor	
Walnut) 501 Cardwell P H phys 522-0808	2d fl Cherokee Wonderland Inc 524-2304 Goeltz J D acct 523-4497
Faulkner F A phys 522-7325	714 Breeden Estel 523-9610
503 Kelly B D Mrs 522-0985	717 Bankston T N phys
505 Apartments	Gibbs J V phys
19 Colgan R F Miss 522-4635	Davis Martin phys 525-1118
20 Manly S G Miss Manly Nelle Miss 524-8572	Overholt B M phys 524-3636 Overa J W phys
21 Wade C M 523-5669	Lomasney T L phys 524-3041
22 Pangle A W Mrs	718 Vacant
Wade Cora Miss	722 Householder E L 523-5689
Wade D D 523-7775	722 Hurst Asher
bsmt Jacks S E	724 McMahan O'A Miss 523-7702 7242 Vacant
507 Amer Red Cross (Knox County Chapter) 524-3031	x Broadway
571 Leach R S phys 524-1323	800 Leopold & Orr Pkmbrs 522-9659
2d fl Dougherty J H phys 524-7558	805 Torn Down
521 Apartments	' 808 Kirk M C Miss @ 522-5016
5 Lane I E Miss	810 Prosthetic Serv Co 522-2490 821 A J Pkg Store 523-1673
Lane I G Miss 523-3889 6 Smeltzer C C jr 524-3961	Sunrise Parkg Lot
203 Gentry T T Mrs 525-7229	823 Hooper Holmes Bureau Inc 523-7446
204 Copeland G L	Cooper's Cast Dental Lab 546-1554
Testament T L 525-4946	825 Dean C Tire Co 523-7117
Rooms:	830 Maples J P Sheet Metal Wks 523-5828
101 Smeltzer C C phys 522-2125	ss Barry begins
Morris R W jr phys 522-2125 102 Range J A phys 523-5347	1003-09 Atlantic Co ice mfrs 522-4188
200 Vacant	1004 Spur Oil Co 524-9460 1012-14 Old Hickory Clnrs 524-7534
202 Smeltzer C C Dr (stge)	1016-18 Williams Veterinarian 525-3980
x Locust	ns 11th ends
nw cor Tenn Supreme Court Bldg	1101 Radio & Appl Sls Co 523-6521
617 State Office Bldg Rooms:	1103-07 Snapvent Co Plastics 523-6784
101 Tenn Div of Forestry 525-9830	Hobby & Craft Center 523-6784 1215-17 U of T College of Home
102 Snack Bar (The)	Economics 524-2981
103 Tenn Dept of Rev 524-3406	ss Main av ends
202 Tenn Game & Fish Comm 525-4321	ns 12th ends
203-5 Tenn Div of Vocational Rehabili- tation 546-1212	ns 13th ends
208 Tenn Dept of Ins & Banking 523-9157	1300 Univ of Tenn 524-2981 1303 U of T Phychological Serv & Re-
Natl Bd of Fire Underwriters	search Cntr 524-2981
523-9157	1401 U of T Library 524-2981
Tenn State Fire Marshal 523-9157	x 15th
302-3 Tenn Div Services for Blind 525-5195	1500 Ellis & Earnest Drug Store 522-6103
304 Waters W C ofc 546-1212	522-6103
305 Tenn Dept of Labor (Prevailing Wage	1505-09 U of T Bureau of Sociological
Scale) 525-8690	Research 524-2981
Tenn Dept of Labor (Div of Wk Shop)	U of T College of Law 524-2981 U of T Legal Aid Clinic 524-2981
pressure vessel Inspn)	U of T Municipal Technical Advisory
525-8690 Tenn Dept of Labor (Div of Wk Shop	Serv 524-2981
Factories & Elec Inspn)	U of T Sociology Lab 524-2981
525-8690	1510 University Center 524-2981
Tenn Dept of Labor (workman's	1515 U of T Dept of Fine Arts 524-2981 1531 U of T (Panhellenic Bldg)
compensation) 525-8690	1534 Alumni Hall Bldg 524-2981
306-7 Tenn Dept of Labor (Div of Mines)	U of T Alumni Ofc 524-2981
522-5011 309 State Office Bldg (supt) 524-7170	U of T Honor Dorm 524-2981
401 Tenn Dept of Pub Health (East Tenn	U of T Alumni Annual Giving Ofc
Reg Ofc) 524-1512	524-2981 U of T Placement Ofc 524-2981
	o of 1 Patennent Old 524-2981

<u>Target Street</u> <u>Cross Street</u>

<u>Source</u>
City Directory Co Of Knoxville

W CHURCH AVE 1965

505. Knoxv Hearing Aid Co 524-8530 2d fl Sanders A R Miss Neal M M Miss 507 Christian Book Shop 525-1879 Style Beauty Shop 524-1021 2d fl Vacant 3d fl Darnall Walter 509 Morse Sewing Center 525-2126 511 Harrington Ins Agey 525-5147 Beauty Garden 522-4817 511 Natl Bldg Rooms: 201-04 Burke J H lwyr 523=5195 205 Gryder W I acets 522-3894 206 CSC Plan 524-2511 (Church av SW contd) 512 First Congregational Church (Annex) 513 Dorsey W F phys 523-4614 513½ Ellis Lunch Room 522-9428 514 Vacant 3d fl Vacant 515 White Surgical Co 523-1186 517 Starlight Designs 525-1207 517 Appeals Reproductions Co 525-4202 518 Church St Parking Lot 522 Layman R P phys 525-8166 522 Tipton W M phys 524-7575 x Locust sw cor Miller's Inc dept store 524-4040 600-4 Torn down 612 Caylor L G phys 523-8135 614 Safety Park Co 618 Armed Forces Induction Center 524-1657 Armed Forces Examining Sta 524-1657 Army & AirForce joint processing unit 524-1658 US Army Recruiting Main Sta 525-7152 x Henley

HENLEY ST 1965

500 Stubley-Knox Litho Co 523-4567 506 Vacant 509 Mid-City Motor Co 522-0114 521 Bill's Comfort Shoes 523-3414 525 Hewgley's Music Shop 546-0801 529 Tenn Valley Finance Corp 525-7386 530 Tenn Dept Emp Sec 546-1260 x Clinch av 600 Miller's Inc 524-4040 601-09 Miller's Parking Garage 607 Womans Clinic 524-2563 Hoey D F phys 524-2563 Hefley M L phys 611 Henley St Esso Sta 522-9986 x Church av 707 Karnes Parking Lot 524-9195 708 Veterans Adm Bldg 710 Apt 1 Smith D L Apt 2 Vacant bamt Carter lvy Everett CH 711 Carmichael Drugs Inc 522-0191 712 Apartments 1 Davis M K Mrs 523-7242 Wyatt L L Mrs 2 McAlexander Bernice Miss 523-8793 3 Airheart B M Mrs 4 Constantine W L 5 Boynton E L Miss 522-4035 6 Vacant 7 Vacant 8 Vacant 714 Echols R L 522-1362 Wood G A III 715 Tinsley Tire Co Inc 525-0286 716 Morris Joe Serv Sta 524-4444 x Cumberland av 804-810 Rogers & Co inc jused Car Lot) 811 Knoxy Tourist Bureau 523-2316 815 Davis Auto Serv Inc 524-7010 x Main av 900 Chesney Bros Gulf Sta 524-9553 912 Montgomery & Co 522-6348 Montgomery Rentals Montgomery Const Co 912 Vacant 914 Cramer Noel 916 Lewelling Mildred Miss 918 Irwin DH 523-7858 nw cor Church St Meth Church 524-3048 x Hill av

Old Supreme Court Building

617 Cumberland Avenue Knoxville, TN 37902

Inquiry Number: 4314471.3

June 03, 2015

Certified Sanborn® Map Report



Certified Sanborn® Map Report

6/03/15

Site Name:

Client Name:

Old Supreme Court Building 617 Cumberland Avenue Knoxville, TN 37902 Quantum Env. & Eng. Svcs., 126 Dante Road Knoxville, TN 37918

EDR*

EDR Inquiry # 4314471.3

Contact: Alison Campbell

The Sanborn Library has been searched by EDR and maps covering the target property location as provided by Quantum Env. & Eng. Svcs., LLC were identified for the years listed below. The Sanborn Library is the largest, most complete collection of fire insurance maps. The collection includes maps from Sanborn, Bromley, Perris & Browne, Hopkins, Barlow, and others. Only Environmental Data Resources Inc. (EDR) is authorized to grant rights for commercial reproduction of maps by the Sanborn Library LLC, the copyright holder for the collection. Results can be authenticated by visiting www.edrnet.com/sanborn.

The Sanborn Library is continually enhanced with newly identified map archives. This report accesses all maps in the collection as of the day this report was generated.

Certified Sanborn Results:

Site Name:

Old Supreme Court Building 617 Cumberland Avenue

Address: City, State, Zip:

Knoxville, TN 37902

Cross Street:

P.O. #

501172.000.000

Project:

Old Supreme Court Building

Certification #

723B-47FF-B21A

Maps Provided:

1968

1950

1917

1903

1890



Sanborn® Library search results Certification # 723B-47FF-B21A

The Sanborn Library includes more than 1.2 million fire insurance maps from Sanborn, Bromley, Perris & Browne, Hopkins, Barlow and others which track historical property usage in approximately 12,000 American cities and towns. Collections searched:

✓ Library of Congress

✓ University Publications of America

✓ EDR Private Collection

The Sanborn Library LLC Since 1866™

Limited Permission To Make Copies

Quantum Env. & Eng. Svcs., LLC (the client) is permitted to make up to FIVE photocopies of this Sanborn Map transmittal and each fire insurance map accompanying this report solely for the limited use of its customer. No one other than the client is authorized to make copies. Upon request made directly to an EDR Account Executive, the client may be permitted to make a limited number of additional photocopies. This permission is conditioned upon compliance by the client, its customer and their agents with EDR's copyright policy; a copy of which is available upon request.

Disclaimer - Copyright and Trademark notice

This Report contains certain information obtained from a variety of public and other sources reasonably available to Environmental Data Resources, Inc. It cannot be concluded from this Report that coverage information for the target and surrounding properties does not exist from other sources. NO WARRANTY EXPRESSED OR IMPLIED, IS MADE WHATSOEVER IN CONNECTION WITH THIS REPORT. ENVIRONMENTAL DATA RESOURCES, INC. SPECIFICALLY DISCLAIMS THE MAKING OF ANY SUCH WARRANTIES, INCLUDING WITHOUT LIMITATION, MERCHANTABILITY OR FITNESS FOR A PARTICULAR USE OR PURPOSE. ALL RISK IS ASSUMED BY THE USER. IN NO EVENT SHALL ENVIRONMENTAL DATA RESOURCES, INC. BE LIABLE TO ANYONE, WHETHER ARISING OUT OF ERRORS OR OMISSIONS, NEGLIGENCE, ACCIDENT OR ANY OTHER CAUSE, FOR ANY LOSS OF DAMAGE, INCLUDING, WITHOUT LIMITATION, SPECIAL, INCIDENTAL CONSEQUENTIAL, OR EXEMPLARY DAMAGES. ANY LIABILITY ON THE PART OF ENVIRONMENTAL DATA RESOURCES, INC. IS STRICTLY LIMITED TO A REFUND OF THE AMOUNT PAID FOR THIS REPORT. Purchaser accepts this Report "AS IS". Any analyses, estimates, ratings, environmental risk levels or risk codes provided in this Report are provided for illustrative purposes only, and are not intended to provide, nor should they be interpreted as providing any facts regarding, or prediction or forecast of, any environmental risk for any property. Only a Phase I Environmental Site Assessment performed by an environmental professional can provide information regarding the environmental risk for any property. Additionally, the information provided in this Report is not to be construed as legal advice.

Copyright 2015 by Environmental Data Resources, Inc. All rights reserved. Reproduction in any media or format, in whole or in part, of any report or map of Environmental Data Resources, Inc., or its affiliates, is prohibited without prior written permission.

EDR and its logos (including Sanborn and Sanborn Map) are trademarks of Environmental Data Resources, Inc. or its affiliates. All other trademarks used herein are the property of their respective owners.

Sanborn Sheet Thumbnails

Volume 1, Sheet 1

Volume 1, Sheet 7

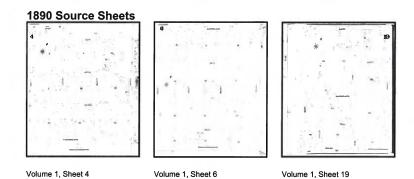
This Certified Sanborn Map Report is based upon the following Sanborn Fire Insurance map sheets.

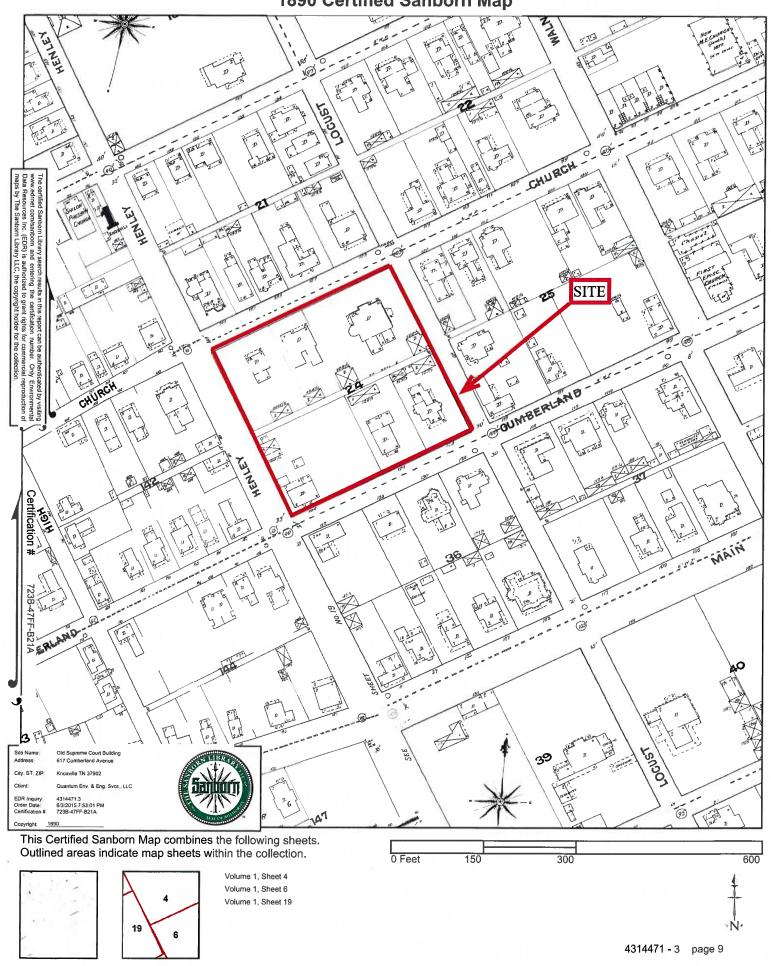


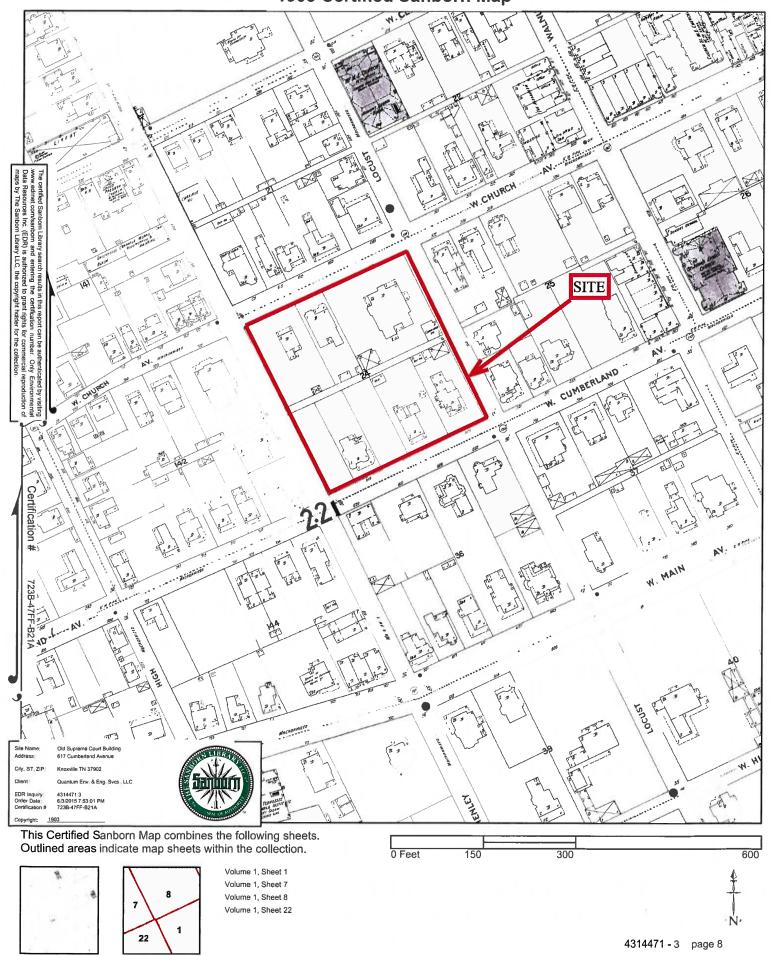


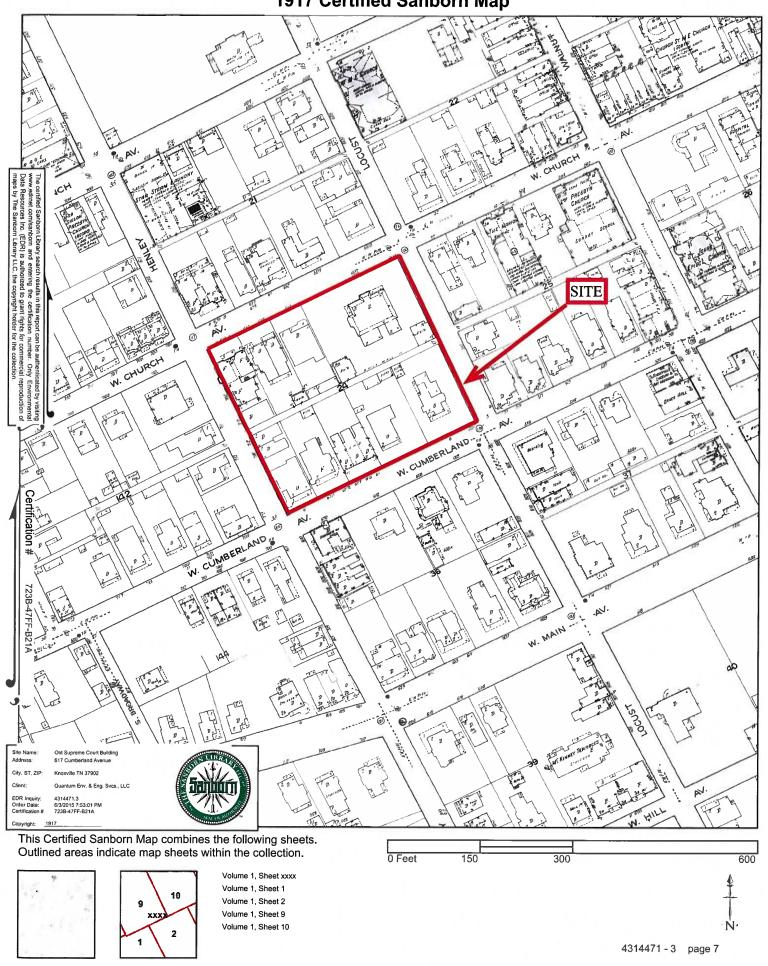
Volume 1, Sheet 8

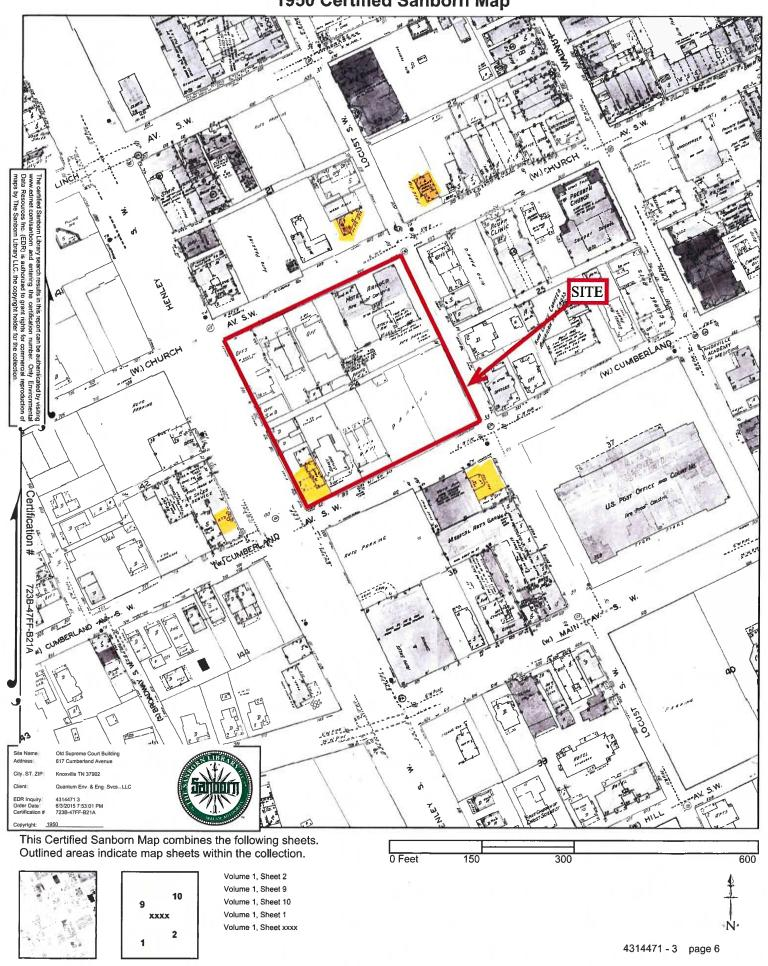
Volume 1, Sheet 22

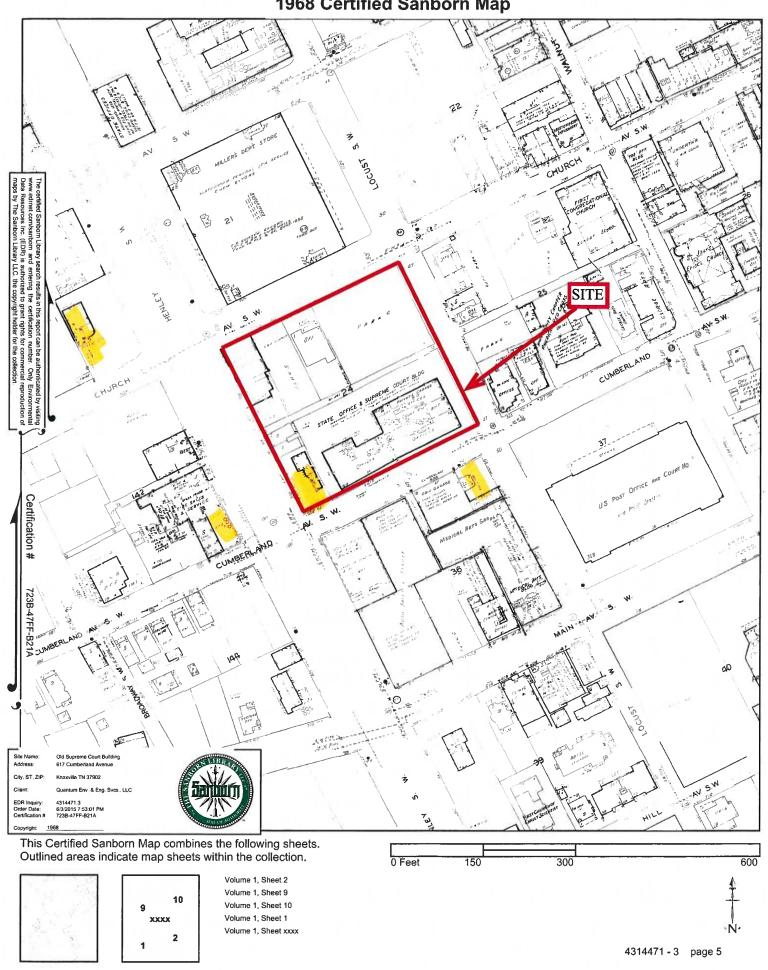












Old Supreme Court Building

617 Cumberland Avenue Knoxville, TN 37902

Inquiry Number: 4314471.4

June 03, 2015

EDR Historical Topographic Map Report



EDR Historical Topographic Map Report

Environmental Data Resources, Inc.s (EDR) Historical Topographic Map Report is designed to assist professionals in evaluating potential liability on a target property resulting from past activities. EDRs Historical Topographic Map Report includes a search of a collection of public and private color historical topographic maps, dating back to the early 1900s.

Thank you for your business.
Please contact EDR at 1-800-352-0050 with any questions or comments.

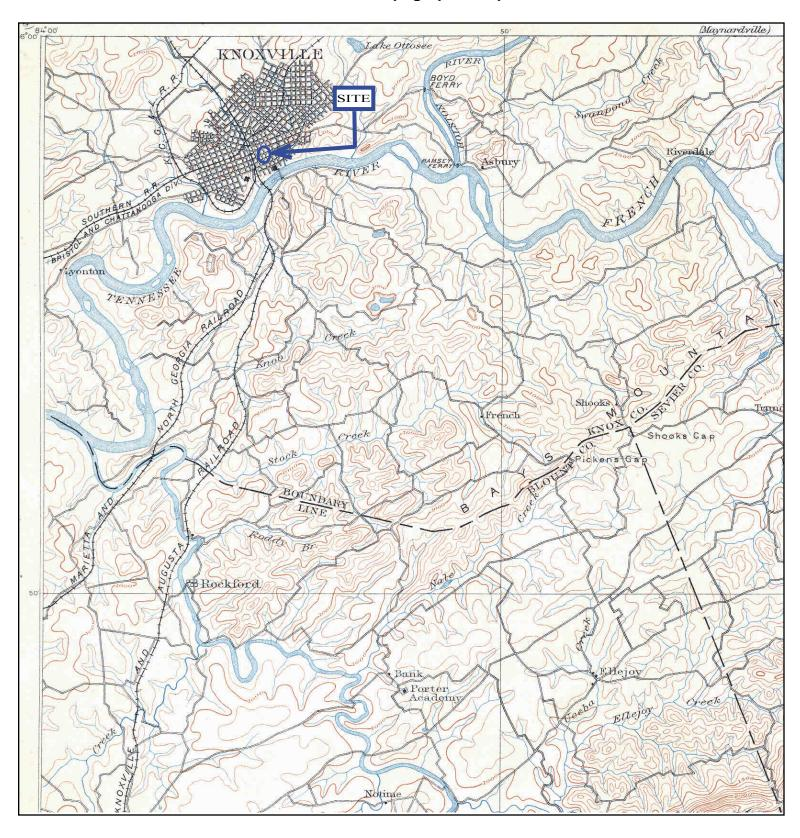
Disclaimer - Copyright and Trademark Notice

This Report contains certain information obtained from a variety of public and other sources reasonably available to Environmental Data Resources, Inc. It cannot be concluded from this Report that coverage information for the target and surrounding properties does not exist from other sources. NO WARRANTY EXPRESSED OR IMPLIED, IS MADE WHATSOEVER IN CONNECTION WITH THIS REPORT. ENVIRONMENTAL DATA RESOURCES, INC. SPECIFICALLY DISCLAIMS THE MAKING OF ANY SUCH WARRANTIES, INCLUDING WITHOUT LIMITATION, MERCHANTABILITY OR FITNESS FOR A PARTICULAR USE OR PURPOSE. ALL RISK IS ASSUMED BY THE USER. IN NO EVENT SHALL ENVIRONMENTAL DATA RESOURCES, INC. BE LIABLE TO ANYONE, WHETHER ARISING OUT OF ERRORS OR OMISSIONS, NEGLIGENCE, ACCIDENT OR ANY OTHER CAUSE, FOR ANY LOSS OF DAMAGE, INCLUDING, WITHOUT LIMITATION, SPECIAL, INCIDENTAL, CONSEQUENTIAL, OR EXEMPLARY DAMAGES. ANY LIABILITY ON THE PART OF ENVIRONMENTAL DATA RESOURCES, INC. IS STRICTLY LIMITED TO A REFUND OF THE AMOUNT PAID FOR THIS REPORT. Purchaser accepts this Report AS IS. Any analyses, estimates, ratings, environmental risk levels or risk codes provided in this Report are provided for illustrative purposes only, and are not intended to provide, nor should they be interpreted as providing any facts regarding, or prediction or forecast of, any environmental risk for any property. Only a Phase I Environmental Site Assessment performed by an environmental professional can provide information regarding the environmental risk for any property. Additionally, the information provided in this Report is not to be construed as legal advice.

Copyright 2015 by Environmental Data Resources, Inc. All rights reserved. Reproduction in any media or format, in whole or in part, of any report or map of Environmental Data Resources, Inc., or its affiliates, is prohibited without prior written permission.

EDR and its logos (including Sanborn and Sanborn Map) are trademarks of Environmental Data Resources, Inc. or its affiliates. All other trademarks used herein are the property of their respective owners.

Historical Topographic Map





TARGET QUAD

NAME: KNOXVILLE

MAP YEAR: 1901

SERIES: 30 SCALE: 1:125000 SITE NAME: Old Supreme Court Building

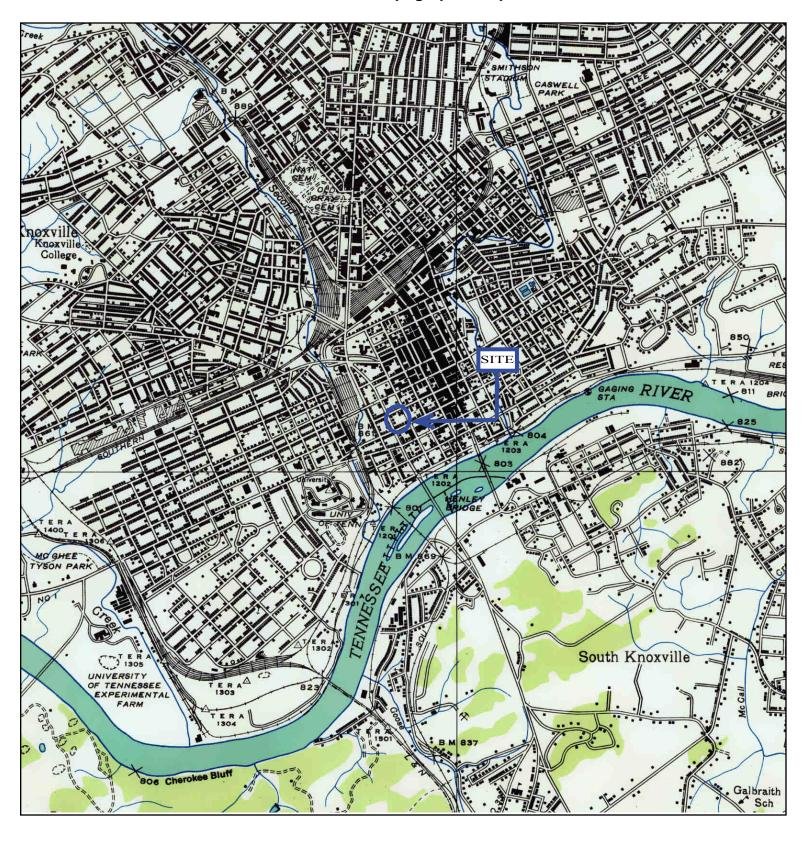
ADDRESS: 617 Cumberland Avenue

Knoxville, TN 37902 LAT/LONG: 35.9614 / -83.9205

CLIENT: Quantum Env. & Eng. Svcs., LLC

CONTACT: Alison Campbell INQUIRY#: 4314471.4 RESEARCH DATE: 06/03/2015

Historical Topographic Map





TARGET QUAD

NAME: KNOXVILLE

MAP YEAR: 1936

SERIES: 7.5 SCALE: 1:24000 SITE NAME: Old Supreme Court Building

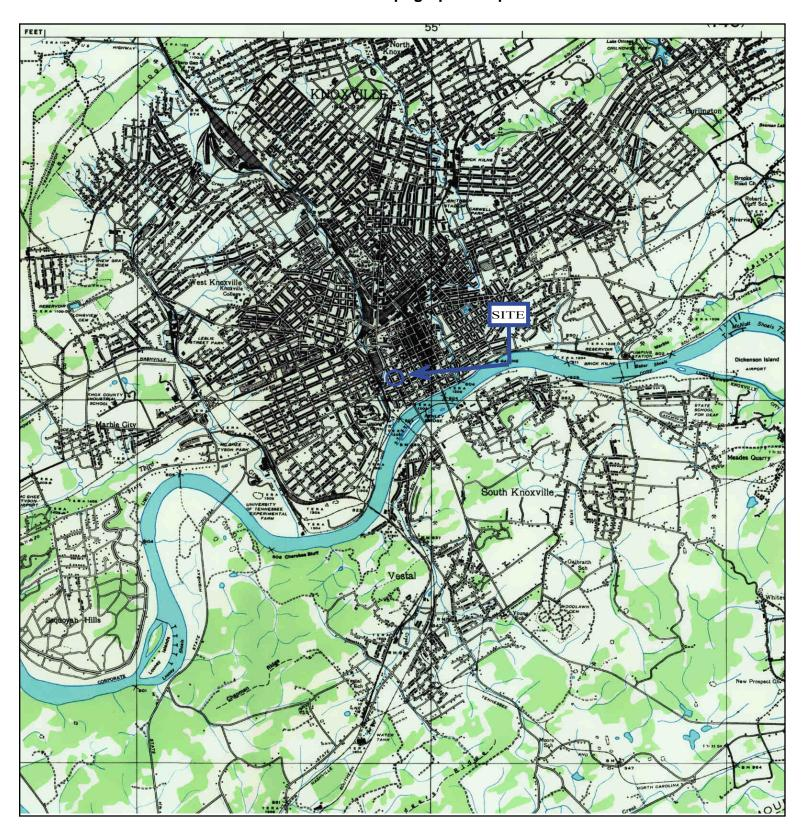
ADDRESS: 617 Cumberland Avenue

Knoxville, TN 37902 LAT/LONG: 35.9614 / -83.9205

CLIENT: Quantum Env. & Eng. Svcs., LLC

CONTACT: Alison Campbell INQUIRY#: 4314471.4 RESEARCH DATE: 06/03/2015

Historical Topographic Map





TARGET QUAD

NAME: KNOXVILLE MAP YEAR: 1936

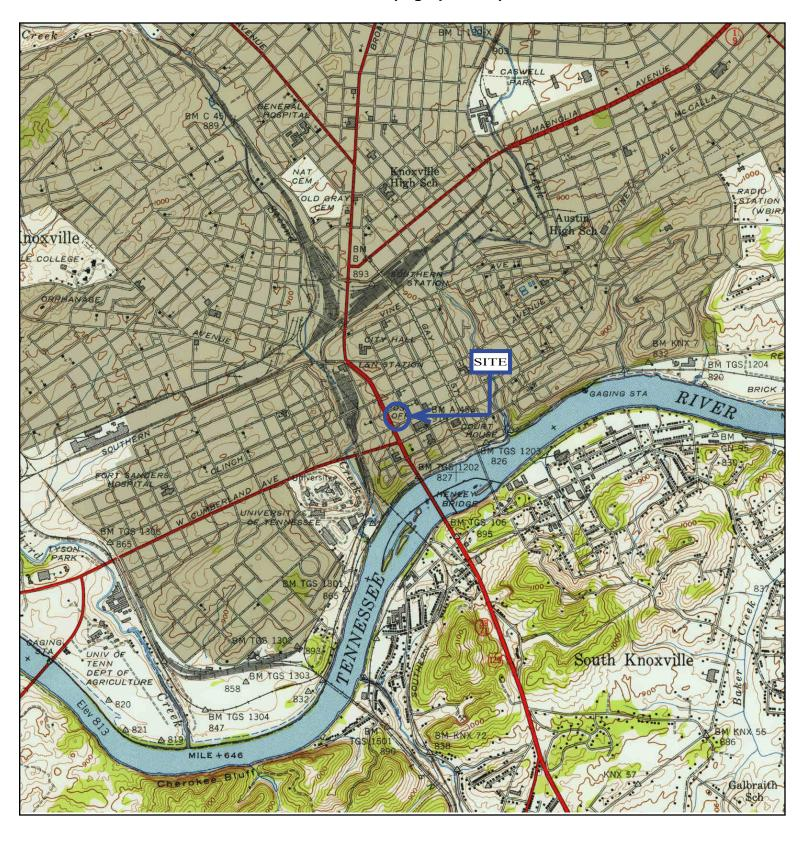
SERIES: 15

SERIES: 15 SCALE: 1:48000 SITE NAME: Old Supreme Court Building

ADDRESS: 617 Cumberland Avenue

Knoxville, TN 37902 LAT/LONG: 35.9614 / -83.9205 CLIENT: Quantum Env. & Eng. Svcs., LLC

CONTACT: Alison Campbell INQUIRY#: 4314471.4 RESEARCH DATE: 06/03/2015





TARGET QUAD

NAME: KNOXVILLE

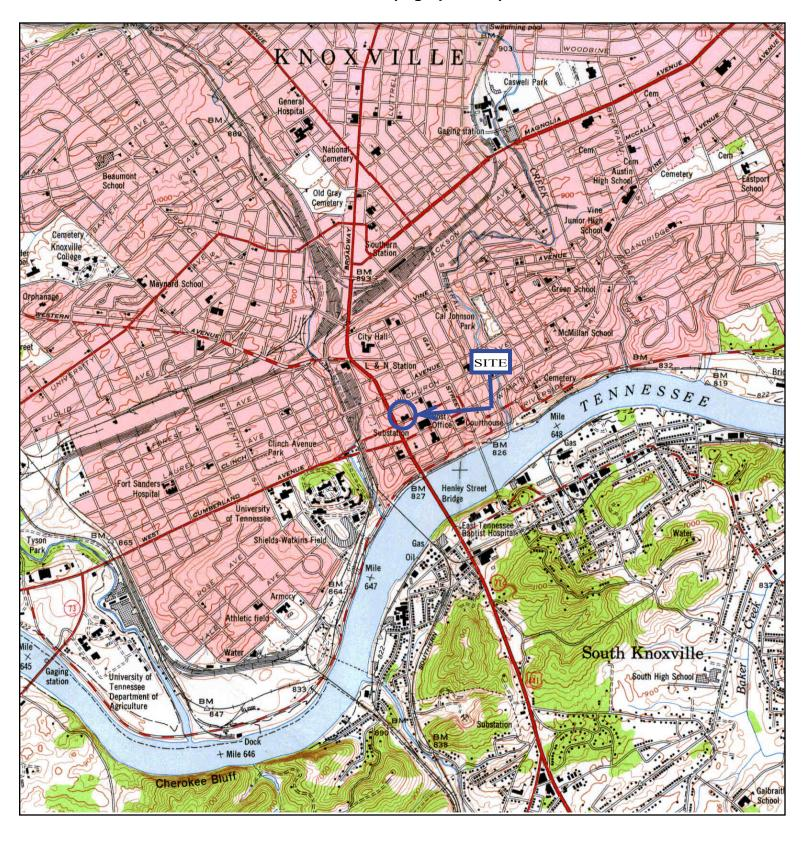
MAP YEAR: 1942

SERIES: 7.5 SCALE: 1:24000 SITE NAME: Old Supreme Court Building

ADDRESS: 617 Cumberland Avenue

Knoxville, TN 37902 LAT/LONG: 35.9614 / -83.9205 CLIENT: Quantum Env. & Eng. Svcs., LLC

CONTACT: Alison Campbell INQUIRY#: 4314471.4 RESEARCH DATE: 06/03/2015





NAME: KNOXVILLE VICINITY

MAP YEAR: 1953

SERIES: 7.5 SCALE: 1:24000 SITE NAME: Old Supreme Court Building

ADDRESS: 617 Cumberland Avenue

Knoxville, TN 37902

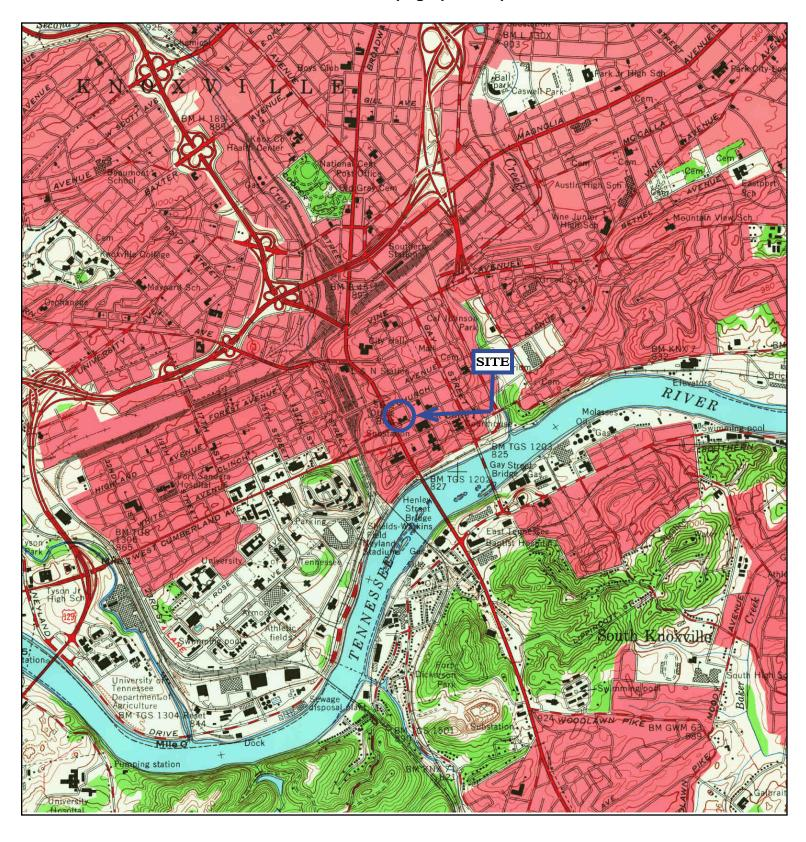
LAT/LONG: 35.9614 / -83.9205

CLIENT: Quantum Env. & Eng. Svcs.,

LLC

CONTACT: Alison Campbell INQUIRY#: 4314471.4

RESEARCH DATE: 06/03/2015





TARGET QUAD

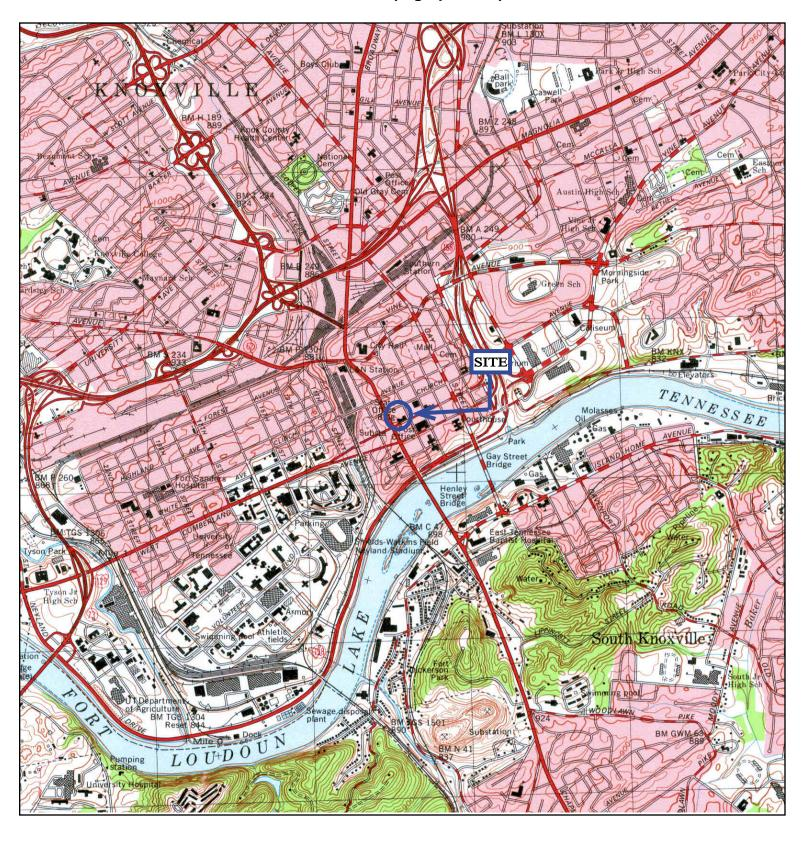
NAME: KNOXVILLE MAP YEAR: 1968 REVISED FROM :1966 SERIES: 7.5

SERIES: 7.5 SCALE: 1:24000 SITE NAME: Old Supreme Court Building

ADDRESS: 617 Cumberland Avenue

Knoxville, TN 37902 LAT/LONG: 35.9614 / -83.9205 CLIENT: Quantum Env. & Eng. Svcs., LLC

CONTACT: Alison Campbell INQUIRY#: 4314471.4 RESEARCH DATE: 06/03/2015





TARGET QUAD

NAME: KNOXVILLE

MAP YEAR: 1978

SERIES: 7.5 1:24000 SCALE:

SITE NAME: Old Supreme Court Building

ADDRESS: 617 Cumberland Avenue

Knoxville, TN 37902 LAT/LONG: 35.9614 / -83.9205

CLIENT: Quantum Env. & Eng. Svcs., LLC

CONTACT: Alison Campbell INQUIRY#: 4314471.4 RESEARCH DATE: 06/03/2015

APPENDIX 14.5 REGULATORY RECORDS DOCUMENTATION

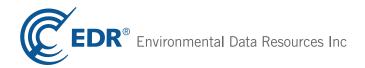
Old Supreme Court Building

617 Cumberland Avenue Knoxville, TN 37902

Inquiry Number: 4314471.2s

June 03, 2015

The EDR Radius Map™ Report with GeoCheck®



6 Armstrong Road, 4th floor Shelton, CT 06484 Toll Free: 800.352.0050 www.edrnet.com

TABLE OF CONTENTS

SECTION	PAGE
Executive Summary	ES1
Overview Map	2
Detail Map.	3
Map Findings Summary.	4
Map Findings.	8
Orphan Summary	103
Zip Scan Report.	ZIP-1
Government Records Searched/Data Currency Tracking	GR-1
GEOCHECK ADDENDUM	
Physical Setting Source Addendum	A-1
Physical Setting Source Summary	A-2
Physical Setting Source Map	A-7
Physical Setting Source Map Findings.	A-8
Physical Setting Source Records Searched	PSGR-1

Thank you for your business.
Please contact EDR at 1-800-352-0050
with any questions or comments.

Disclaimer - Copyright and Trademark Notice

This Report contains certain information obtained from a variety of public and other sources reasonably available to Environmental Data Resources, Inc. It cannot be concluded from this Report that coverage information for the target and surrounding properties does not exist from other sources. NO WARRANTY EXPRESSED OR IMPLIED, IS MADE WHATSOEVER IN CONNECTION WITH THIS REPORT. ENVIRONMENTAL DATA RESOURCES, INC. SPECIFICALLY DISCLAIMS THE MAKING OF ANY SUCH WARRANTIES, INCLUDING WITHOUT LIMITATION, MERCHANTABILITY OR FITNESS FOR A PARTICULAR USE OR PURPOSE. ALL RISK IS ASSUMED BY THE USER. IN NO EVENT SHALL ENVIRONMENTAL DATA RESOURCES, INC. BE LIABLE TO ANYONE, WHETHER ARISING OUT OF ERRORS OR OMISSIONS, NEGLIGENCE, ACCIDENT OR ANY OTHER CAUSE, FOR ANY LOSS OF DAMAGE, INCLUDING, WITHOUT LIMITATION, SPECIAL, INCIDENTAL, CONSEQUENTIAL, OR EXEMPLARY DAMAGES. ANY LIABILITY ON THE PART OF ENVIRONMENTAL DATA RESOURCES, INC. IS STRICTLY LIMITED TO A REFUND OF THE AMOUNT PAID FOR THIS REPORT. Purchaser accepts this Report "AS IS". Any analyses, estimates, ratings, environmental risk levels or risk codes provided in this Report are provided for illustrative purposes only, and are not intended to provide, nor should they be interpreted as providing any facts regarding, or prediction or forecast of, any environmental risk for any property. Only a Phase I Environmental Site Assessment performed by an environmental professional can provide information regarding the environmental risk for any property. Additionally, the information provided in this Report is not to be construed as legal advice.

Copyright 2015 by Environmental Data Resources, Inc. All rights reserved. Reproduction in any media or format, in whole or in part, of any report or map of Environmental Data Resources, Inc., or its affiliates, is prohibited without prior written permission.

EDR and its logos (including Sanborn and Sanborn Map) are trademarks of Environmental Data Resources, Inc. or its affiliates. All other trademarks used herein are the property of their respective owners.

A search of available environmental records was conducted by Environmental Data Resources, Inc (EDR). The report was designed to assist parties seeking to meet the search requirements of EPA's Standards and Practices for All Appropriate Inquiries (40 CFR Part 312), the ASTM Standard Practice for Environmental Site Assessments (E 1527-13) or custom requirements developed for the evaluation of environmental risk associated with a parcel of real estate.

TARGET PROPERTY INFORMATION

ADDRESS

617 CUMBERLAND AVENUE KNOXVILLE, TN 37902

COORDINATES

Latitude (North): 35.9614000 - 35° 57' 41.04" Longitude (West): 83.9205000 - 83° 55' 13.80"

Universal Tranverse Mercator: Zone 17 UTM X (Meters): 236612.1 UTM Y (Meters): 3983410.8

Elevation: 920 ft. above sea level

USGS TOPOGRAPHIC MAP ASSOCIATED WITH TARGET PROPERTY

Target Property Map: 35083-H8 KNOXVILLE, TN

Most Recent Revision: 1978

AERIAL PHOTOGRAPHY IN THIS REPORT

Portions of Photo from: 20120627 Source: USDA

MAPPED SITES SUMMARY

Target Property Address: 617 CUMBERLAND AVENUE KNOXVILLE, TN 37902

Click on Map ID to see full detail.

MAP	SITE NAME	ADDRESS	DATABASE ACRONYMS	RELATIVE ELEVATION	DIST (ft. & mi.) DIRECTION
ID A1	TENNESSEE STATE GOVE	617 CUMBERLAND AVENU	FINDS	ELEVATION	TP
A2	GENERAL SERVICES ADM	710 LOCUST ST. ROOM	UST	Higher	137, 0.026, North
A3	GENERAL SERVICES ADM	710 LOCUST ST. ROOM	HIST UST	Higher	137, 0.026, North
B4	SACHCHIDANAND LODGIN	618 W. MAIN STREET	RCRA NonGen / NLR	Lower	357, 0.068, SE
B5	BP STATION #24403	618 MAIN ST.	HIST UST	Lower	357, 0.068, SE
B6	BP STATION 24403	618 MAIN ST.	LUST, UST	Lower	357, 0.068, SE
B7	CLOSED BP SITE #2440	618 MAIN STREET	LUST TRUST	Lower	357, 0.068, SE
B8	CARBORUNDUM COMPANY	MIDDLEBROOK PIKE	RCRA NonGen / NLR	Lower	389, 0.074, ESE
C9	CENTER CITY BUSINESS	918 HENLEY ST	US BROWNFIELDS, FINDS	Higher	443, 0.084, South
C10	MORRIS AVENUE (ZONE	918 HENLEY ST	US BROWNFIELDS	Higher	443, 0.084, South
C11	54 PROPERTIES	918 HENLEY ST	US BROWNFIELDS, FINDS	Higher	443, 0.084, South
C12	FOUNDRY AREA (ZONE 5	918 HENLEY ST	US BROWNFIELDS	Higher	443, 0.084, South
D13	SUNSPHERE	810 WEST CLINCH AVEN	HIST UST	Lower	508, 0.096, NW
D14	SUNSPHERE	810 WEST CLINCH AVEN	UST	Lower	508, 0.096, NW
D15	SUNSPHERE	810 CLINCH AVENUE	LUST	Lower	511, 0.097, NW
16	FIRST MANAGEMENT COR	920 WEST WALNUT STRE	RCRA NonGen / NLR, FINDS	Higher	570, 0.108, ESE
D17	STUBLEY-KNOX LITHO C	500 HENLEY	RCRA NonGen / NLR, FINDS	Lower	639, 0.121, NW
E18	STARLIGHT DESIGNS	510 W CLINCH	RCRA NonGen / NLR, FINDS	Higher	722, 0.137, NNE
E19	QUICKWAY PRINTING CE	507 CLINCH AVENUE	RCRA NonGen / NLR, FINDS	Higher	733, 0.139, NNE
20	CENTRAL VETERINARY H	1004 W MAIN ST	RCRA NonGen / NLR, FINDS	Lower	735, 0.139, SW
21	KNOXVILLE & HOLSTON	401 HENLEY ST	RCRA NonGen / NLR, FINDS	Lower	786, 0.149, NW
F22	EVANS BUILDING	524 UNION AVENUE	UST	Higher	889, 0.168, North
F23	EVANS BUILDING	524 UNION AVENUE	HIST UST	Higher	889, 0.168, North
24	KNOXVILLE GASLIGHT C	FRONT STREET	EDR MGP	Lower	1032, 0.195, SSE
G25	PRYOR BROWN GARAGE	314 CHURCH AVENUE SO	HIST UST	Higher	1041, 0.197, NE
G26	PRYOR BROWN GARAGE	314 CHURCH AVENUE SO	LUST, UST	Higher	1041, 0.197, NE
H27	L & L MFG JEWELERS	424 UNION AVENUE	RCRA NonGen / NLR, FINDS	Higher	1044, 0.198, NNE
H28	DIFTLERS JEWELERS	429 N S01T63	RCRA NonGen / NLR	Higher	1050, 0.199, NNE
29	INSTANT PRTG COPY SV	801 S GAY ST	RCRA NonGen / NLR, FINDS	Lower	1085, 0.205, ENE
30	SAVAGE W J CO INC	912-16 W CLINCH AVE	RCRA NonGen / NLR, FINDS	Lower	1085, 0.205, West
l31	TRAILWAYS INC	315 MAIN ST.	HIST UST	Higher	1090, 0.206, East
132	TRAILWAYS INC	315 MAIN ST.	UST	Higher	1090, 0.206, East
G33	MERCHANTS GROUP INC	631 S GAY ST	RCRA NonGen / NLR, FINDS	Higher	1151, 0.218, NE
l34	ANDREW JOHNSON BUILD	912 SOUTH GAY ST.	UST, HIST UST	Higher	1159, 0.220, East
135	ANDREW JOHNSON OFFIC	912 S GAY STREET	LUST	Higher	1159, 0.220, East
G36	JOAN ALLEN	618 S. GAY STREET	LUST	Higher	1176, 0.223, NE
J37	BLOOD ALLIANCE INC	22.4 N T06	RCRA NonGen / NLR	Higher	1199, 0.227, North
J38	MEDIC INC	526 WESTERN AVE	RCRA NonGen / NLR, FINDS	Higher	1224, 0.232, North
J39	SERUM RESEARCH ASSOC	520 WESTERN AVE	RCRA NonGen / NLR, FINDS	Higher	1229, 0.233, North

MAPPED SITES SUMMARY

Target Property Address: 617 CUMBERLAND AVENUE KNOXVILLE, TN 37902

Click on Map ID to see full detail.

MAP ID	SITE NAME	ADDRESS	DATABASE ACRONYMS	RELATIVE ELEVATION	DIST (ft. & mi.) DIRECTION
J40	PLASMA ALLIANCE, INC	520 WESTERN AVENUE	RCRA NonGen / NLR	Higher	1229, 0.233, North
J41	TVA LIBERTY BUILDING	415 WALNUT ST	RCRA NonGen / NLR, FINDS	Higher	1244, 0.236, North
42	SPRAGUE ELECTRIC COM	. N 0.1 Y H03 Y	CERC-NFRAP, RCRA NonGen / NLR	Higher	1340, 0.254, NNE
K43	KNOXVILLE NEWS-SENTI	208 W CHURCH AVE	LUST, HIST_LUST CO	Lower	1405, 0.266, NE
K44	KNOXVILLE NEWS SENTI	208 WEST CHURCH AVEN	RCRA NonGen / NLR, FINDS, LUST TRUST	Lower	1405, 0.266, NE
L45	TVA WEST TOWER GARAG	400 WEST SUMMIT HILL	LUST, UST	Higher	1856, 0.352, North
L46	TVA WEST TOWER GARAG	400 SUMMIT HILL DRIV	LUST	Higher	1856, 0.352, North
L47	TVA WEST TOWER GARAG	400 W SUMMIT HILL DR	HIST_LUST CO	Higher	1856, 0.352, North
M48	BP STATION #24401	100 BROADWAY	LUST TRUST, HIST_LUST CO	Lower	2053, 0.389, NNW
M49	FRANK'S DOWNTOWN BP	100 SOUTH BROADWAY	LUST, UST	Lower	2053, 0.389, NNW
50	FORMER BAPTIST HOSPI	211 BLOUNT AVENUE	US BROWNFIELDS, FINDS	Lower	2466, 0.467, SSE
51	FORMER BAPTIST HOSPI	101, 138 BLOUNT AVEN	US BROWNFIELDS, FINDS	Lower	2546, 0.482, SE
52	OUTPATIENT DIAGNOSTI	601 HALL OF FAME DRI	VCP	Lower	2571, 0.487, ENE
53	FORMER BAPTIST HOSPI	303 BLOUNT AVENUE	US BROWNFIELDS, FINDS	Lower	2576, 0.488, SSE
54	NORFORK SOUTHERN RAI	JACKSON AVE. AND GAY	LUST	Lower	2577, 0.488, North
55	DIXIE BARREL & DRUM	2120 JONES STREET	SHWS, LIENS	Lower	3828, 0.725, ESE
56	PHILIP METALS, INC.	822 RICHARDS STREET	SWRCY, HIST UST, DEL SHWS	Lower	4679, 0.886, NNW
57	SANITARY LAUNDRY & D	625 N. BROADWAY	SHWS, LIENS, VCP	Lower	4846, 0.918, North

TARGET PROPERTY SEARCH RESULTS

The target property was identified in the following records. For more information on this property see page 8 of the attached EDR Radius Map report:

Database(s) EPA ID Site

TENNESSEE STATE GOVE 617 CUMBERLAND AVENU KNOXVILLE, TN 37902

FINDS

N/A

Registry ID:: 110020797280

DATABASES WITH NO MAPPED SITES

No mapped sites were found in EDR's search of available ("reasonably ascertainable ") government records either on the target property or within the search radius around the target property for the following databases:

STANDARD ENVIRONMENTAL RECORDS

Federal NPL site list

NPL..... National Priority List

Proposed NPL..... Proposed National Priority List Sites

NPL LIENS..... Federal Superfund Liens

Federal Delisted NPL site list

Delisted NPL..... National Priority List Deletions

Federal CERCLIS list

Federal RCRA CORRACTS facilities list

CORRACTS..... Corrective Action Report

Federal RCRA non-CORRACTS TSD facilities list

RCRA-TSDF...... RCRA - Treatment, Storage and Disposal

Federal RCRA generators list

RCRA-LQG..... RCRA - Large Quantity Generators RCRA-SQG...... RCRA - Small Quantity Generators

RCRA-CESQG...... RCRA - Conditionally Exempt Small Quantity Generator

Federal institutional controls / engineering controls registries

US ENG CONTROLS..... Engineering Controls Sites List

US INST CONTROL...... Sites with Institutional Controls LUCIS...... Land Use Control Information System

Federal ERNS list

ERNS..... Emergency Response Notification System

State and tribal landfill and/or solid waste disposal site lists

SWF/LF..... Solid Waste Disposal Facilities

State and tribal leaking storage tank lists

INDIAN LUST..... Leaking Underground Storage Tanks on Indian Land

State and tribal registered storage tank lists

AST_____ Aboveground Storage Tanks

INDIAN UST...... Underground Storage Tanks on Indian Land

FEMA UST...... Underground Storage Tank Listing

State and tribal institutional control / engineering control registries

ENG CONTROLS..... Engineering Control Sites INST CONTROL....... Institutional Control Sites

State and tribal voluntary cleanup sites

INDIAN VCP....... Voluntary Cleanup Priority Listing SRP....... State Remediation Program List

State and tribal Brownfields sites

BROWNFIELDS..... Superfund VOAP Listing

ADDITIONAL ENVIRONMENTAL RECORDS

Local Lists of Landfill / Solid Waste Disposal Sites

ODI..... Open Dump Inventory

DEBRIS REGION 9...... Torres Martinez Reservation Illegal Dump Site Locations

SWRCY...... Recycling Facilities Listing

INDIAN ODI...... Report on the Status of Open Dumps on Indian Lands

Local Lists of Hazardous waste / Contaminated Sites

US CDL..... Clandestine Drug Labs

Local Land Records

LIENS 2..... CERCLA Lien Information

LIENS.....Liens Information

Records of Emergency Release Reports

HMIRS..... Hazardous Materials Information Reporting System

SPILLS..... State Spills

Other Ascertainable Records

CONSENT...... Superfund (CERCLA) Consent Decrees

TRIS...... Toxic Chemical Release Inventory System

TSCA...... Toxic Substances Control Act

Act)/TSCA (Toxic Substances Control Act)

HIST FTTS...... FIFRA/TSCA Tracking System Administrative Case Listing

SSTS..... Section 7 Tracking Systems

ICIS...... Integrated Compliance Information System

RAATS......RCRA Administrative Action Tracking System

INDIAN RESERV..... Indian Reservations

SCRD DRYCLEANERS...... State Coalition for Remediation of Drycleaners Listing

LEAD SMELTERS..... Lead Smelter Sites

US AIRS...... Aerometric Information Retrieval System Facility Subsystem

EPA WATCH LIST..... EPA WATCH LIST

US FIN ASSUR..... Financial Assurance Information

COAL ASH EPA..... Coal Combustion Residues Surface Impoundments List

EDR HIGH RISK HISTORICAL RECORDS

EDR Exclusive Records

EDR US Hist Auto Stat...... EDR Exclusive Historic Gas Stations EDR US Hist Cleaners...... EDR Exclusive Historic Dry Cleaners

EDR RECOVERED GOVERNMENT ARCHIVES

Exclusive Recovered Govt. Archives

RGA LUST...... Recovered Government Archive Leaking Underground Storage Tank

RGA LF...... Recovered Government Archive Solid Waste Facilities List

SURROUNDING SITES: SEARCH RESULTS

Surrounding sites were identified in the following databases.

Elevations have been determined from the USGS Digital Elevation Model and should be evaluated on a relative (not an absolute) basis. Relative elevation information between sites of close proximity should be field verified. Sites with an elevation equal to or higher than the target property have been differentiated below from sites with an elevation lower than the target property.

Page numbers and map identification numbers refer to the EDR Radius Map report where detailed data on individual sites can be reviewed.

Sites listed in **bold italics** are in multiple databases.

Unmappable (orphan) sites are not considered in the foregoing analysis.

STANDARD ENVIRONMENTAL RECORDS

Federal CERCLIS NFRAP site List

CERC-NFRAP: Archived sites are sites that have been removed and archived from the inventory of CERCLIS sites. Archived status indicates that, to the best of EPA's knowledge, assessment at a site has been completed and that EPA has determined no further steps will be taken to list this site on the National Priorities List (NPL), unless information indicates this decision was not appropriate or other considerations require a recommendation for listing at a later time. This decision does not necessarily mean that there is no hazard associated with a given site; it only means that, based upon available information, the location is not judged to be a potential NPL site.

A review of the CERC-NFRAP list, as provided by EDR, and dated 10/25/2013 has revealed that there is 1 CERC-NFRAP site within approximately 0.5 miles of the target property.

Equal/Higher Elevation	Address	Direction / Distance	Map ID	Page
SPRAGUE ELECTRIC COM	. N 0.1 Y H03 Y	NNE 1/4 - 1/2 (0.254 mi.)	42	73

State- and tribal - equivalent NPL

SHWS: The State Hazardous Waste Sites records are the states' equivalent to CERCLIS. These sites may or may not already be listed on the federal CERCLIS list. Priority sites planned for cleanup using state funds (state equivalent of Superfund) are identified along with sites where cleanup will be paid for by potentially responsible parties. The data come from the Department of Health & Environment's Promulgated Sites.

A review of the SHWS list, as provided by EDR, and dated 02/11/2015 has revealed that there are 2 SHWS sites within approximately 1 mile of the target property.

Lower Elevation	Address	Direction / Distance	Map ID	Page
DIXIE BARREL & DRUM Site Status: STATE Facility Id: 47573	2120 JONES STREET	ESE 1/2 - 1 (0.725 mi.)	55	98
SANITARY LAUNDRY & D Site Status: FORMER VOAP Facility Id: 47545	625 N. BROADWAY	N 1/2 - 1 (0.918 mi.)	57	101

State and tribal leaking storage tank lists

LUST: A listing of leaking underground storage tank site locations.

A review of the LUST list, as provided by EDR, and dated 02/11/2015 has revealed that there are 10 LUST sites within approximately 0.5 miles of the target property.

Equal/Higher Elevation	Address	Direction / Distance	Map ID	Page
PRYOR BROWN GARAGE Current Status: 8 Case Closed Facility Id: 2470534	314 CHURCH AVENUE SO	NE 1/8 - 1/4 (0.197 mi.)	G26	53
ANDREW JOHNSON OFFIC Current Status: 8 Case Closed Facility Id: 2471152	912 S GAY STREET	E 1/8 - 1/4 (0.220 mi.)	I35	67
JOAN ALLEN Current Status: 8 Case Closed Facility Id: 2479003	618 S. GAY STREET	NE 1/8 - 1/4 (0.223 mi.)	G36	68
TVA WEST TOWER GARAG Current Status: 8 Case Closed Facility Id: 2470700	400 WEST SUMMIT HILL	N 1/4 - 1/2 (0.352 mi.)	L45	79
TVA WEST TOWER GARAG Current Status: 8 Case Closed Facility Id: 470700	400 SUMMIT HILL DRIV	N 1/4 - 1/2 (0.352 mi.)	L46	81
Lower Elevation	Address	Direction / Distance	Map ID	Page
Lower Elevation BP STATION 24403 Current Status: 8 Case Closed Facility Id: 2470292	Address 618 MAIN ST.	Direction / Distance SE 0 - 1/8 (0.068 mi.)	Map ID B6	Page 16
BP STATION 24403 Current Status: 8 Case Closed	618 MAIN ST. 810 CLINCH AVENUE			
BP STATION 24403 Current Status: 8 Case Closed Facility Id: 2470292 SUNSPHERE Current Status: 1a Completed Tank C	618 MAIN ST. 810 CLINCH AVENUE	SE 0 - 1/8 (0.068 mi.)	<u>B</u> 6	16
BP STATION 24403 Current Status: 8 Case Closed Facility Id: 2470292 SUNSPHERE Current Status: 1a Completed Tank C Facility Id: 2471270 KNOXVILLE NEWS-SENTI Current Status: 8 Case Closed	618 MAIN ST. 810 CLINCH AVENUE Closure 208 W CHURCH AVE	SE 0 - 1/8 (0.068 mi.) NW 0 - 1/8 (0.097 mi.)	B6	16

LUST TRUST: This list contains information on sites that had accidental releases of petroleum and are eligible for reimbursement from the TN Petroleum UST Fund.

A review of the LUST TRUST list, as provided by EDR, and dated 02/11/2015 has revealed that there are 3 LUST TRUST sites within approximately 0.5 miles of the target property.

Lower Elevation	Address	Direction / Distance	Map ID	Page
CLOSED BP SITE #2440 Facility Status: Closed Facility Id: 2470292	618 MAIN STREET	SE 0 - 1/8 (0.068 mi.)	В7	22

Lower Elevation	Address	Direction / Distance	Map ID	Page
KNOXVILLE NEWS SENTI Facility Status: Closed Facility Id: 2470406	208 WEST CHURCH AVEN	NE 1/4 - 1/2 (0.266 mi.)	K44	76
BP STATION #24401 Facility Status: Closed Facility Id: 2470282	100 BROADWAY	NNW 1/4 - 1/2 (0.389 mi.)	M48	82

HIST_LUST CO: From Dep of Environment and Conservation. The sites are in the list of sites that had accidental releases of petroleum and are eligible for reimbursement from TN Petroleum UST fund

A review of the HIST_LUST CO list, as provided by EDR, and dated 10/18/1994 has revealed that there are 3 HIST_LUST CO sites within approximately 0.5 miles of the target property.

Equal/Higher Elevation	Address	Direction / Distance	Map ID	Page
TVA WEST TOWER GARAG Facility Id: 2-470700	400 W SUMMIT HILL DR	N 1/4 - 1/2 (0.352 mi.)	L47	82
Lower Elevation	Address	Direction / Distance	Map ID	Page
KNOXVILLE NEWS-SENTI Facility ld: 2-470406	208 W CHURCH AVE	NE 1/4 - 1/2 (0.266 mi.)	K43	75
BP STATION #24401 Facility Id: 2-470282	100 BROADWAY	NNW 1/4 - 1/2 (0.389 mi.)	M48	82

State and tribal registered storage tank lists

UST: The Underground Storage Tank database contains registered USTs. USTs are regulated under Subtitle I of the Resource Conservation and Recovery Act (RCRA). The data come from the Department of Environment & Conservation's Facility and Tank Report.

A review of the UST list, as provided by EDR, and dated 02/11/2015 has revealed that there are 7 UST sites within approximately 0.25 miles of the target property.

Equal/Higher Elevation	Address	Direction / Distance	Map ID	Page
GENERAL SERVICES ADM Facility Id: 471115 Compartment Status: Permanently	710 LOCUST ST. ROOM Out of Use	N 0 - 1/8 (0.026 mi.)	A2	8
EVANS BUILDING Facility Id: 470177 Compartment Status: Permanently	524 UNION AVENUE Out of Use	N 1/8 - 1/4 (0.168 mi.)	F22	48
PRYOR BROWN GARAGE Facility Id: 2470534 Compartment Status: Permanently	314 CHURCH AVENUE SO Out of Use	NE 1/8 - 1/4 (0.197 mi.)	G26	53
TRAILWAYS INC Facility Id: 2470687 Compartment Status: Permanently	315 MAIN ST. Out of Use	E 1/8 - 1/4 (0.206 mi.)	132	61
ANDREW JOHNSON BUILD Facility Id: 2471152 Compartment Status: Permanently	912 SOUTH GAY ST.	E 1/8 - 1/4 (0.220 mi.)	134	64

Compartment Status: Permanently Out of Use Compartment Status: Currently In Use

Lower Elevation	Address	Direction / Distance	Map ID	Page
BP STATION 24403 Facility Id: 2470292 Compartment Status: Permanently Or	618 MAIN ST. ut of Use	SE 0 - 1/8 (0.068 mi.)	В6	16
SUNSPHERE Facility Id: 2471270 Compartment Status: Permanently Or	810 WEST CLINCH AVEN ut of Use	NW 0 - 1/8 (0.096 mi.)	D14	33

State and tribal voluntary cleanup sites

VCP: The Voluntary Cleanup Oversight and Assistance Program (VOAP) offers people the opportunity to work proactively with state government to address necessary cleanup of a property to return it to productive use. In return for their efforts, participants can receive a No Further Action letter and a release of liability for areas where investigation and cleanup is conducted The program is open to everyone with an interest in addressing contamination at a site.

A review of the VCP list, as provided by EDR, and dated 04/06/2015 has revealed that there is 1 VCP site within approximately 0.5 miles of the target property.

Lower Elevation	Address	Direction / Distance	Map ID	Page
OUTPATIENT DIAGNOSTI Facility Status: VOAP/COMPLETED Facility Id: 47605	601 HALL OF FAME DRI	ENE 1/4 - 1/2 (0.487 mi.)	52	95

ADDITIONAL ENVIRONMENTAL RECORDS

Local Brownfield lists

US BROWNFIELDS: The EPA's listing of Brownfields properties from the Cleanups in My Community program, which provides information on Brownfields properties for which information is reported back to EPA, as well as areas served by Brownfields grant programs.

A review of the US BROWNFIELDS list, as provided by EDR, and dated 03/23/2015 has revealed that there are 7 US BROWNFIELDS sites within approximately 0.5 miles of the target property.

Equal/Higher Elevation	Address	Direction / Distance	Map ID	Page	
CENTER CITY BUSINESS	918 HENLEY ST	S 0 - 1/8 (0.084 mi.)	C9	23	
MORRIS AVENUE (ZONE	918 HENLEY ST	S 0 - 1/8 (0.084 mi.)	C10	26	
54 PROPERTIES	918 HENLEY ST	S 0 - 1/8 (0.084 mi.)	C11	28	
FOUNDRY AREA (ZONE 5	918 HENLEY ST	S 0 - 1/8 (0.084 mi.)	C12	30	
Lower Elevation	Address	Direction / Distance	Map ID	Page	
FORMER BAPTIST HOSPI	211 BLOUNT AVENUE	SSE 1/4 - 1/2 (0.467 mi.)	50	90	
FORMER BAPTIST HOSPI	101, 138 BLOUNT AVEN	SE 1/4 - 1/2 (0.482 mi.)	51	92	
FORMER BAPTIST HOSPI	303 BLOUNT AVENUE	SSE 1/4 - 1/2 (0.488 mi.)	53	95	

Local Lists of Hazardous waste / Contaminated Sites

DEL SHWS: A listing of sites removed from the Promulgated Sites Listing.

A review of the DEL SHWS list, as provided by EDR, and dated 12/09/2014 has revealed that there is 1 DEL SHWS site within approximately 1 mile of the target property.

Lower Elevation	Address	Direction / Distance	Map ID	Page	
PHILIP METALS, INC. Site Id: 47585	822 RICHARDS STREET	NNW 1/2 - 1 (0.886 mi.)	56	99	

Local Lists of Registered Storage Tanks

HIST UST: This database is no longer updated by the agency. It contains records and detail fields that the current UST database does not.

A review of the HIST UST list, as provided by EDR, and dated 02/11/2015 has revealed that there are 7 HIST UST sites within approximately 0.25 miles of the target property.

Equal/Higher Elevation	Address	Direction / Distance	Map ID	Page
GENERAL SERVICES ADM Tank Status: Permanently Out of Use Facility Id: 0-471115	710 LOCUST ST. ROOM	N 0 - 1/8 (0.026 mi.)	А3	9
EVANS BUILDING Tank Status: Permanently Out of Use Facility Id: 0-470177	524 UNION AVENUE	N 1/8 - 1/4 (0.168 mi.)	F23	50
PRYOR BROWN GARAGE Tank Status: Permanently Out of Use Facility Id: 2-470534	314 CHURCH AVENUE SO	NE 1/8 - 1/4 (0.197 mi.)	G25	52
TRAILWAYS INC Tank Status: Permanently Out of Use Facility Id: 2-470687	315 MAIN ST.	E 1/8 - 1/4 (0.206 mi.)	l31	59
ANDREW JOHNSON BUILD Tank Status: Permanently Out of Use Tank Status: Currently In Use Facility Id: 2-471152	912 SOUTH GAY ST.	E 1/8 - 1/4 (0.220 mi.)	134	64
Lower Elevation	Address	Direction / Distance	Map ID	Page
BP STATION #24403 Tank Status: Permanently Out of Use Facility Id: 2-470292	618 MAIN ST.	SE 0 - 1/8 (0.068 mi.)	B5	11
SUNSPHERE Tank Status: Permanently Out of Use Facility Id: 2-471270	810 WEST CLINCH AVEN	NW 0 - 1/8 (0.096 mi.)	D13	33

Other Ascertainable Records

RCRA NonGen / NLR: RCRAInfo is EPA's comprehensive information system, providing access to data supporting the Resource Conservation and Recovery Act (RCRA) of 1976 and the Hazardous and Solid Waste Amendments (HSWA) of 1984. The database includes selective information on sites which generate, transport, store, treat and/or dispose of hazardous waste as defined by the Resource Conservation and Recovery Act (RCRA). Non-Generators do not presently generate hazardous waste.

A review of the RCRA NonGen / NLR list, as provided by EDR, and dated 12/09/2014 has revealed that there are 18 RCRA NonGen / NLR sites within approximately 0.25 miles of the target property.

Equal/Higher Elevation	Address	Direction / Distance	Map ID	Page
FIRST MANAGEMENT COR	920 WEST WALNUT STRE	ESE 0 - 1/8 (0.108 mi.)	16	35
STARLIGHT DESIGNS	510 W CLINCH	NNE 1/8 - 1/4 (0.137 mi.)	E18	43
QUICKWAY PRINTING CE	507 CLINCH AVENUE	NNE 1/8 - 1/4 (0.139 mi.)	E19	44
L & L MFG JEWELERS	424 UNION AVENUE	NNE 1/8 - 1/4 (0.198 mi.)	H27	55
DIFTLERS JEWELERS	429 N S01T63	NNE 1/8 - 1/4 (0.199 mi.)	H28	56
MERCHANTS GROUP INC	631 S GAY ST	NE 1/8 - 1/4 (0.218 mi.)	G33	63
BLOOD ALLIANCE INC	22.4 N T06	N 1/8 - 1/4 (0.227 mi.)	J37	68
MEDIC INC	526 WESTERN AVE	N 1/8 - 1/4 (0.232 mi.)	J38	69
SERUM RESEARCH ASSOC	520 WESTERN AVE	N 1/8 - 1/4 (0.233 mi.)	J39	70
PLASMA ALLIANCE, INC	520 WESTERN AVENUE	N 1/8 - 1/4 (0.233 mi.)	J40	71
TVA LIBERTY BUILDING	415 WALNUT ST	N 1/8 - 1/4 (0.236 mi.)	J41	72
Lower Elevation	Address	Direction / Distance	Map ID	Page
SACHCHIDANAND LODGIN	618 W. MAIN STREET	SE 0 - 1/8 (0.068 mi.)	B4	10
CARBORUNDUM COMPANY	MIDDLEBROOK PIKE	ESE 0 - 1/8 (0.074 mi.)	B8	22
STUBLEY-KNOX LITHO C	500 HENLEY	NW 0 - 1/8 (0.121 mi.)	D17	41
CENTRAL VETERINARY H	1004 W MAIN ST	SW 1/8 - 1/4 (0.139 mi.)	20	45
KNOXVILLE & HOLSTON	401 HENLEY ST	NW 1/8 - 1/4 (0.149 mi.)	21	46
INSTANT PRTG COPY SV	801 S GAY ST	ENE 1/8 - 1/4 (0.205 mi.)	29	57
SAVAGE W J CO INC	912-16 W CLINCH AVE	W 1/8 - 1/4 (0.205 mi.)	30	58

EDR HIGH RISK HISTORICAL RECORDS

EDR Exclusive Records

EDR MGP: The EDR Proprietary Manufactured Gas Plant Database includes records of coal gas plants (manufactured gas plants) compiled by EDR's researchers. Manufactured gas sites were used in the United States from the 1800's to 1950's to produce a gas that could be distributed and used as fuel. These plants used whale oil, rosin, coal, or a mixture of coal, oil, and water that also produced a significant amount of waste. Many of the byproducts of the gas production, such as coal tar (oily waste containing volatile and non-volatile chemicals), sludges, oils and other compounds are potentially hazardous to human health and the environment. The byproduct from this process was frequently disposed of directly at the plant site and can remain or spread slowly, serving as a continuous source of soil and groundwater contamination.

A review of the EDR MGP list, as provided by EDR, has revealed that there is 1 EDR MGP site within approximately 1 mile of the target property.

Lower Elevation	Lower Elevation Address		Map ID	Page
KNOXVILLE GASLIGHT C	FRONT STREET	SSE 1/8 - 1/4 (0.195 mi.)	24	52

Due to poor or inadequate address information, the following sites were not mapped. Count: 9 records.

Site Name Database(s)

VOLUNTEER LANDING MARINA LUST, HIST UST

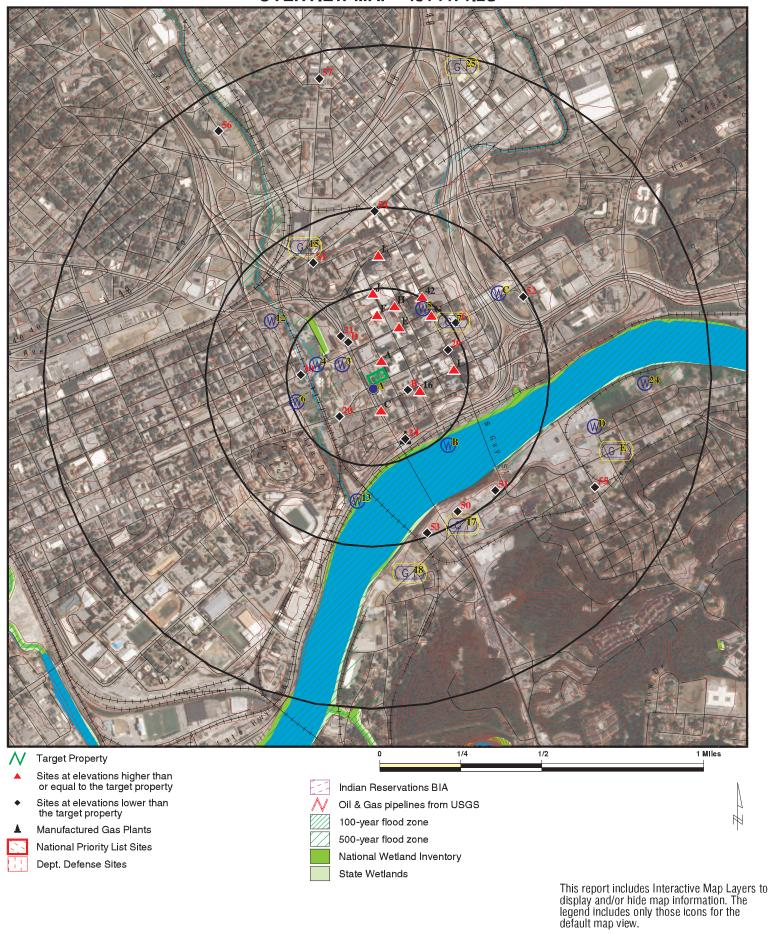
RULE AMOCO LUST, LUST TRUST, HIST_LUST CO

RIVERSIDE C&D LANDFILL, LLC
MICHEL TIRE CO
K-MART #3360
LUST
CONOCO #-42082
LUST TRUS

CONOCO #-42082 LUST TRUST MERCY HEALTH/PARCEL 1 VCP

DOWNTOWN RIVERFRONT REDEV VCP SOUTHERN FOUNDRY SUPPLY/CENTRAL PA VCP

OVERVIEW MAP - 4314471.2S



CLIENT: Quantum Env. & Eng. Svcs., LLC CONTACT: Alison Campbell INQUIRY #: 4314471.2s

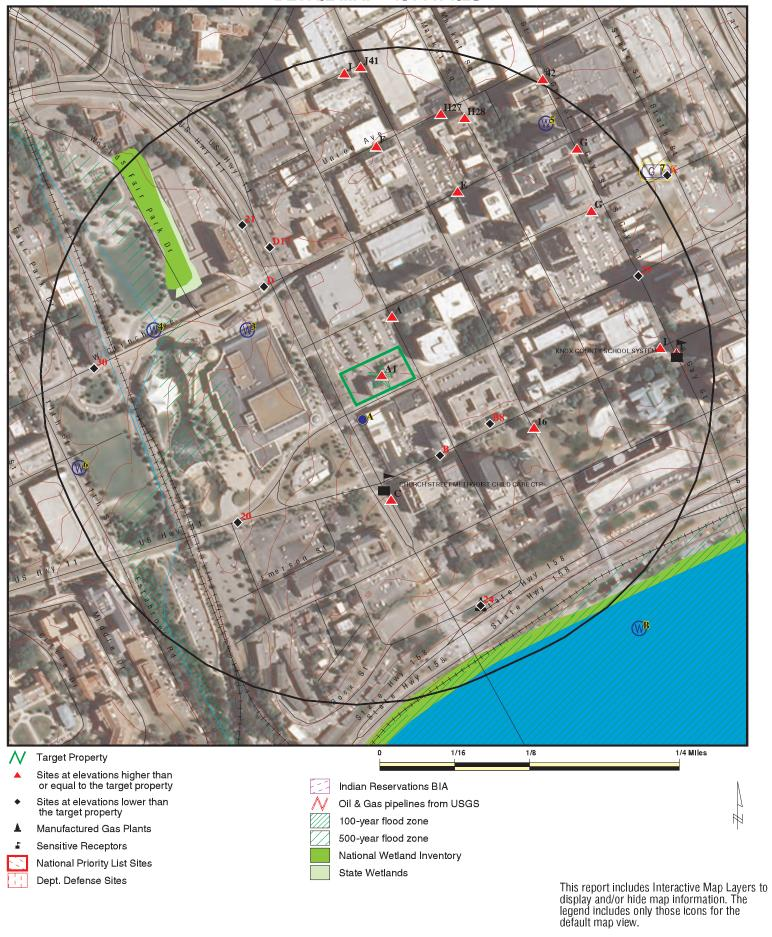
Copyright © 2015 EDR, Inc. © 2010 Tele Atlas Rel. 07/2009.

SITE NAME: Old Supreme Court Building ADDRESS: 617 Cumberland Avenue

Knoxville TN 37902 LAT/LONG: 35.9614 / 83.9205

DATE: June 03, 2015 4:23 pm

DETAIL MAP - 4314471.2S



SITE NAME: Old Supreme Court Building ADDRESS: 617 Cumberland Avenue

Knoxville TN 37902 LAT/LONG: 35.9614 / 83.9205

CLIENT: Quantum Env. & Eng. Svcs., LLC CONTACT: Alison Campbell INQUIRY #: 4314471.2s

DATE: June 03, 2015 4:25 pm

Copyright © 2015 EDR, Inc. © 2010 Tele Atlas Rel. 07/2009.

Database	Search Distance (Miles)	Target Property	< 1/8	1/8 - 1/4	1/4 - 1/2	1/2 - 1	>1	Total Plotted
STANDARD ENVIRONMENTAL RECORDS								
Federal NPL site list								
NPL Proposed NPL NPL LIENS	1.000 1.000 TP		0 0 NR	0 0 NR	0 0 NR	0 0 NR	NR NR NR	0 0 0
Federal Delisted NPL site	e list							
Delisted NPL	1.000		0	0	0	0	NR	0
Federal CERCLIS list								
CERCLIS FEDERAL FACILITY	0.500 0.500		0 0	0 0	0 0	NR NR	NR NR	0 0
Federal CERCLIS NFRAI	site List							
CERC-NFRAP	0.500		0	0	1	NR	NR	1
Federal RCRA CORRACTS facilities list								
CORRACTS	1.000		0	0	0	0	NR	0
Federal RCRA non-CORI	RACTS TSD fa	acilities list						
RCRA-TSDF	0.500		0	0	0	NR	NR	0
Federal RCRA generator	s list							
RCRA-LQG RCRA-SQG RCRA-CESQG	0.250 0.250 0.250		0 0 0	0 0 0	NR NR NR	NR NR NR	NR NR NR	0 0 0
Federal institutional con engineering controls reg								
US ENG CONTROLS US INST CONTROL LUCIS	0.500 0.500 0.500		0 0 0	0 0 0	0 0 0	NR NR NR	NR NR NR	0 0 0
Federal ERNS list								
ERNS	TP		NR	NR	NR	NR	NR	0
State- and tribal - equiva	lent NPL							
SHWS	1.000		0	0	0	2	NR	2
State and tribal landfill a solid waste disposal site								
SWF/LF	0.500		0	0	0	NR	NR	0
State and tribal leaking s	torage tank li	ists						
LUST LUST TRUST HIST_LUST CO INDIAN LUST	0.500 0.500 0.500 0.500		2 1 0 0	3 0 0 0	5 2 3 0	NR NR NR NR	NR NR NR NR	10 3 3 0

Database	Search Distance (Miles)	Target Property	< 1/8	1/8 - 1/4	1/4 - 1/2	1/2 - 1	> 1	Total Plotted	
State and tribal registered storage tank lists									
UST AST INDIAN UST FEMA UST	0.250 0.250 0.250 0.250		3 0 0 0	4 0 0 0	NR NR NR NR	NR NR NR NR	NR NR NR NR	7 0 0 0	
State and tribal institution control / engineering co		es							
ENG CONTROLS INST CONTROL	0.500 0.500		0 0	0 0	0 0	NR NR	NR NR	0 0	
State and tribal voluntar	y cleanup site	es							
INDIAN VCP VCP SRP	0.500 0.500 0.500		0 0 0	0 0 0	0 1 0	NR NR NR	NR NR NR	0 1 0	
State and tribal Brownfid									
BROWNFIELDS	0.500		0	0	0	NR	NR	0	
ADDITIONAL ENVIRONMEN	NTAL RECORDS	<u>s</u>							
Local Brownfield lists									
US BROWNFIELDS	0.500		4	0	3	NR	NR	7	
Local Lists of Landfill / S Waste Disposal Sites	Solid								
ODI DEBRIS REGION 9 SWRCY INDIAN ODI	0.500 0.500 0.500 0.500		0 0 0 0	0 0 0 0	0 0 0 0	NR NR NR NR	NR NR NR NR	0 0 0 0	
Local Lists of Hazardous Contaminated Sites	s waste /								
US CDL DEL SHWS PRIORITYCLEANERS CDL US HIST CDL	TP 1.000 0.500 TP TP		NR 0 0 NR NR	NR 0 0 NR NR	NR 0 0 NR NR	NR 1 NR NR NR	NR NR NR NR NR	0 1 0 0	
Local Lists of Registere	d Storage Tar	nks							
HIST UST	0.250		3	4	NR	NR	NR	7	
Local Land Records									
LIENS 2 LIENS	TP TP		NR NR	NR NR	NR NR	NR NR	NR NR	0 0	
Records of Emergency I	-	rts							
HMIRS SPILLS	TP TP		NR NR	NR NR	NR NR	NR NR	NR NR	0 0	

Database	Search Distance (Miles)	Target Property	< 1/8	1/8 - 1/4	1/4 - 1/2	1/2 - 1	> 1	Total Plotted	
Other Ascertainable Records									
Other Ascertainable Record RCRA NonGen / NLR DOT OPS DOD FUDS CONSENT ROD UMTRA US MINES TRIS TSCA FTTS HIST FTTS SSTS ICIS PADS MLTS RADINFO FINDS RAATS RMP DRYCLEANERS NPDES AIRS LEAD INDIAN RESERV SCRD DRYCLEANERS LEAD SMELTERS US AIRS EPA WATCH LIST US FIN ASSUR COAL ASH EPA	0.250 TP 1.000 1.000 1.000 1.000 0.500 0.250 TP TP TP TP TP TP TP TP TP TP TP TP TP	1	4 R O O O O O O R R R R R R R R R R R R	14 N O O O O O O N N N N N N N N N N N N	NR O O O O O R R R R R R R R R R R R R R	NR 0 0 0 0 R R R R R R R R R R R R R R R	N N N N N N N N N N N N N N N N N N N	18 0 0 0 0 0 0 0 0 0 0 0 0 0 0 0 0 0 0 0	
PCB TRANSFORMER COAL ASH DOE 2020 COR ACTION PRP	TP TP 0.250 TP		NR NR 0 NR	NR NR 0 NR	NR NR NR NR	NR NR NR NR	NR NR NR NR	0 0 0 0	
EDR HIGH RISK HISTORICA	AL RECORDS								
EDR Exclusive Records									
EDR MGP EDR US Hist Auto Stat EDR US Hist Cleaners	1.000 0.250 0.250		0 0 0	1 0 0	0 NR NR	0 NR NR	NR NR NR	1 0 0	
EDR RECOVERED GOVERN	IMENT ARCHIV	/ES							
Exclusive Recovered Go	vt. Archives								
RGA LUST	TP		NR	NR	NR	NR	NR	0	

Database	Search Distance (Miles)	Target Property	< 1/8	1/8 - 1/4	1/4 - 1/2	1/2 - 1	> 1	Total Plotted
RGA LF	TP		NR	NR	NR	NR	NR	0
- Totals		1	17	26	15	3	0	62

NOTES:

TP = Target Property

NR = Not Requested at this Search Distance

Sites may be listed in more than one database

Direction Distance

Elevation Site Database(s) EPA ID Number

A1 TENNESSEE STATE GOVERNMENT FINDS 1007995346

N/A

EDR ID Number

Target 617 CUMBERLAND AVENUE Property KNOXVILLE, TN 37902

Site 1 of 3 in cluster A

Actual: 920 ft.

FINDS:

Registry ID: 110020797280

Environmental Interest/Information System

US EPA Air Quality System (AQS) contains ambient air pollution data

collected by EPA, State, Local, and Tribal air pollution control

agencies from thousands of monitoring stations.

A2 GENERAL SERVICES ADMINISTRATION UST U004162609
North 710 LOCUST ST. ROOM 101 N/A

North 710 LOCUST ST. ROOM 101 < 1/8 KNOXVILLE, TN 37902

0.026 mi.

137 ft. Site 2 of 3 in cluster A

Relative: UST:

Higher Facility ID: 471115

Facility Description: State Government

Actual: Owner ID: 300150

926 ft. Owner Name: US GE

Owner Name: US GENERAL SERVICES ADMINI
Owner Address: 710 LOCUST ST. ROOM 101

Owner Address 2: Not reported

Owner City, St, Zip: KNOXVILLE, TN 37902
Owner Description: Federal Government

Tank Number: 1
Tank ID: 1383
Tank Other Material: Not reported
RSN Red Tagged: Not reported
Fac Red Tagged: Not reported
Replacement: Not reported
Compartment ID: 1389

Compartment Letter: A

Compartment Status: Permanently Out of Use

Compartment Capacity: 6000 Small Delivery: Not reported Tank RD: NotListed Substance Description: Diesel Date Installed: 04/19/1988 Date Last Used: 08/03/1992 Date Closed: Not reported Regulated: Regulated

Tank Material Desc: Asphalt Coated or Bare Steel

Tank Mod Desc: None
Tank Emergency: Not reported

Tank No Fee: Y

Overfill Type: Not reported

Overfill Device Installed: N
Spill Device Installed: N

Date Removed From Ground: 1992-08-03 00:00:00

Pipe Material Desc: Bare Steel
Pipe Other Material: Not reported
Pipe RD: NotListed

MAP FINDINGS Map ID

Direction Distance

EDR ID Number Elevation Site Database(s) **EPA ID Number**

GENERAL SERVICES ADMINISTRATION (Continued)

U004162609

U003608621

N/A

HIST UST

Pipe Repaired: Ν

Not reported Flex Piping Type: Year Flex Piping Installed: Not reported

А3 **GENERAL SERVICES ADMINISTRATION** North **710 LOCUST ST. ROOM 101** KNOXVILLE, TN 37902

< 1/8 0.026 mi.

137 ft. Site 3 of 3 in cluster A

Relative: Higher

HIST UST: 0-471115 Facility ID: Facility Description: State Government

Actual: 926 ft.

Owner ID: 3591 US GENERAL SERVICES ADMINI Owner Name:

Owner Address: 710 Locust St. Room 101 Owner City, St, Zip: Knoxville, TN 37902 Owner Telephone: (423) 549-9516 Owner Description: Federal Government

Tank ID:

Tank Status: **Permanently Out of Use**

Tank Capacity: 6000 Tank Contents: Diesel

Tank Material: Asphalt Coated or Bare Steel Tank 2ndary Trait:

None

False

True

Tank Manual Gauge: False Tank Tightness: False Tank Inventory Control: False Tank ATG: False Tank Vapor Monitor: False Tank Groundwater Monitor: False Tank Double Walled: False Tank 2nd Contained: False Tank SIR: False Overfill Installed: False Spill Installed: False Cathodic Protection: False 04/19/1988 Date Installed: Tank Leak Detection Listed: True Pipe Material: Bare Steel Pipe Other Material: None Pipe Type: Not Listed Pipe Auto Line Leak Detect.: False Pipe Leak Detection Listed: False Pipe Vapor Monitor: False Pipe Groundwater Monitor: False Pipe Dbl Walled: Not reported Pipe 2nd Contained: False

Pipe SIR:

Pipe Leak Detection Listed:

Direction Distance

Distance Elevation Site EDR ID Number Database(s) EPA ID Number

B4 SACHCHIDANAND LODGING, LLC (KNOX HOTEL) RCRA NonGen / NLR 1008375269
SE 618 W. MAIN STREET TNR000020701

SE 618 W. MAIN STREET < 1/8 KNOXVILLE, TN 37902

0.068 mi.

357 ft. Site 1 of 5 in cluster B

Relative: RCRA NonGen / NLR:

Relative: RCRA NonGen / NLR:
Lower Date form received by agency: 05/11/2007

Facility name: SACHCHIDANAND LODGING, LLC (KNOX HOTEL)

Actual: Facility address: 618 W. MAIN STREET 917 ft. KNOXVII LE TN 37002

KNOXVILLE, TN 379022601 EPA ID: TNR000020701

Mailing address: S. ILLINOIS AVE.

OAK RIDGE, TN 37830
Contact: SHAILESH PATEL
Contact address: S. ILLINOIS AVE.

OAK RIDGE, TN 37830

Contact country: US

Contact telephone: (865) 405-9999

Contact email: SHAILESHVP@AOL.COM

EPA Region: 04
Land type: Private
Classification: Non-Generator

Description: Handler: Non-Generators do not presently generate hazardous waste

Owner/Operator Summary:

Owner/operator name: SHAILESH PATEL
Owner/operator address: S. ILLINOIS AVE.

OAK RIDGE, TN 37830

Owner/operator country: US

Owner/operator telephone: (865) 405-9999

Legal status: Private
Owner/Operator Type: Owner

Owner/Operator Type: Owner
Owner/Op start date: 06/15/2005
Owner/Op end date: Not reported

Owner/operator name: SACHCHIDANAND LODGING, LLC

Owner/operator address: S. ILLINOIS AVE.
OAK RIDGE, TN 37830

Owner/operator country: US

Owner/operator telephone: (865) 405-9999

Legal status: Private
Owner/Operator Type: Owner
Owner/Op start date: 06/15/2005
Owner/Op end date: Not reported

Owner/operator name: SHAILESH PATEL Owner/operator address: S. ILLINOIS AVE.

OAK RIDGE, TN 37830

Owner/operator country: US

Owner/operator telephone: (865) 405-9999

Legal status: Private
Owner/Operator Type: Operator
Owner/Op start date: 06/15/2005
Owner/Op end date: Not reported

Handler Activities Summary:

U.S. importer of hazardous waste: No

MAP FINDINGS Map ID

Direction Distance

EDR ID Number Elevation Site Database(s) **EPA ID Number**

SACHCHIDANAND LODGING, LLC (KNOX HOTEL) (Continued)

1008375269

Mixed waste (haz. and radioactive): No Recycler of hazardous waste: No Transporter of hazardous waste: No Treater, storer or disposer of HW: No Underground injection activity: No On-site burner exemption: No Furnace exemption: No Used oil fuel burner: Nο Used oil processor: No User oil refiner: No Used oil fuel marketer to burner: No Used oil Specification marketer: No Used oil transfer facility: No Used oil transporter: No

Historical Generators:

Date form received by agency: 12/12/2006

SACHCHIDANAND LODGING, LLC (KNOX HOTEL) Site name:

Classification: Not a generator, verified

D008 Waste code: . Waste name: **LEAD**

Date form received by agency: 06/16/2005

SACHCHIDANAND LODGING, LLC (KNOX HOTEL) Site name:

Classification: Large Quantity Generator

Waste code: D008 Waste name: **LEAD**

Violation Status: No violations found

Evaluation Action Summary:

04/23/2007 Evaluation date:

COMPLIANCE EVALUATION INSPECTION ON-SITE Evaluation:

Area of violation: Not reported Date achieved compliance: Not reported Evaluation lead agency: State

Evaluation date: 04/23/2007

COMPLIANCE EVALUATION INSPECTION ON-SITE Evaluation:

Area of violation: Not reported Date achieved compliance: Not reported

EPA-Initiated Oversight/Observation/Training Actions Evaluation lead agency:

HIST UST U003610702 **B5 BP STATION #24403** SE **618 MAIN ST.** N/A

< 1/8 KNOXVILLE, TN 37902

0.068 mi.

357 ft. Site 2 of 5 in cluster B

HIST UST: Relative: Facility ID:

2-470292 Lower Facility Description: Gas Station

Actual: Owner ID: 513

917 ft. B P AMOCO OIL COMPANY Owner Name:

> Owner Address: 5200 Maryland Way Drive STE 200, Attn:Susan Byrant

Owner City, St, Zip: Brentwood, TN 37027

MAP FINDINGS Map ID

Direction Distance

EDR ID Number Elevation Site Database(s) **EPA ID Number**

BP STATION #24403 (Continued)

U003610702

Owner Telephone: (615) 221-1480 Commercial Owner Description:

Tank ID:

Tank Status: **Permanently Out of Use**

Tank Capacity: 9800 Tank Contents: Gasoline

Composite (Steel w/ FRP) Tank Material:

Tank 2ndary Trait: None Tank Manual Gauge: False Tank Tightness: False Tank Inventory Control: False Tank ATG: False Tank Vapor Monitor: False Tank Groundwater Monitor: False Tank Double Walled: False Tank 2nd Contained: False Tank SIR: False Overfill Installed: False Spill Installed: False Cathodic Protection: True Date Installed: 10/01/1989

Tank Leak Detection Listed: True

Pipe Material: Fiberglass Reinforced Plastic

Pipe Other Material: None Pipe Type: Not Listed Pipe Auto Line Leak Detect .: False Pipe Leak Detection Listed: False Pipe Vapor Monitor: False Pipe Groundwater Monitor: False Pipe Dbl Walled: Not reported Pipe 2nd Contained: False Pipe SIR: False Pipe Leak Detection Listed: True

Tank ID: 2

Permanently Out of Use Tank Status:

Tank Capacity: 9800 Tank Contents: Gasoline

Fiberglass Reinforced Plastic Tank Material:

Tank 2ndary Trait: None Tank Manual Gauge: False Tank Tightness: False Tank Inventory Control: False Tank ATG: False Tank Vapor Monitor: False Tank Groundwater Monitor: False Tank Double Walled: False Tank 2nd Contained: False Tank SIR: False Overfill Installed: False Spill Installed: False Cathodic Protection: True Date Installed: 11/02/1989 Tank Leak Detection Listed: True

Pipe Material: Fiberglass Reinforced Plastic

Direction Distance Elevation

Site Database(s) EPA ID Number

BP STATION #24403 (Continued)

U003610702

EDR ID Number

Pipe Other Material: None Pipe Type: Not Listed Pipe Auto Line Leak Detect.: False Pipe Leak Detection Listed: False Pipe Vapor Monitor: False Pipe Groundwater Monitor: False Pipe Dbl Walled: Not reported Pipe 2nd Contained: False Pipe SIR: False Pipe Leak Detection Listed: True

Tank ID:

Tank Status: Permanently Out of Use

Tank Capacity: 9800
Tank Contents: Gasoline

Tank Material: Composite (Steel w/ FRP)

Tank 2ndary Trait: None Tank Manual Gauge: False Tank Tightness: False Tank Inventory Control: False Tank ATG: False Tank Vapor Monitor: False Tank Groundwater Monitor: False Tank Double Walled: False Tank 2nd Contained: False Tank SIR: False Overfill Installed: False Spill Installed: False Cathodic Protection: True 10/01/1989 Date Installed: Tank Leak Detection Listed: True

Pipe Material: Fiberglass Reinforced Plastic

Pipe Other Material: None Not Listed Pipe Type: Pipe Auto Line Leak Detect.: False Pipe Leak Detection Listed: False Pipe Vapor Monitor: False Pipe Groundwater Monitor: False Pipe Dbl Walled: Not reported Pipe 2nd Contained: False Pipe SIR: False Pipe Leak Detection Listed: True

Tank ID:

Tank Status: Permanently Out of Use

Tank Capacity: 9800
Tank Contents: Gasoline

Tank Material: Composite (Steel w/ FRP)

Tank 2ndary Trait:

Tank Manual Gauge:

Tank Tightness:

Tank Inventory Control:

Tank ATG:

Tank Vapor Monitor:

Tank Groundwater Monitor:

False

False

Direction Distance

Elevation Site Database(s) EPA ID Number

BP STATION #24403 (Continued)

U003610702

EDR ID Number

Tank Double Walled: False Tank 2nd Contained: False Tank SIR: False Overfill Installed: False Spill Installed: False Cathodic Protection: True 10/01/1989 Date Installed: Tank Leak Detection Listed: True

Pipe Material: Fiberglass Reinforced Plastic

Pipe Other Material: None Pipe Type: Not Listed Pipe Auto Line Leak Detect.: False Pipe Leak Detection Listed: False Pipe Vapor Monitor: False Pipe Groundwater Monitor: False Pipe Dbl Walled: Not reported Pipe 2nd Contained: False Pipe SIR: False Pipe Leak Detection Listed: True

Tank ID: 8

Tank Status: Permanently Out of Use

Tank Capacity: 550
Tank Contents: Used Oil

Tank Material: Composite (Steel w/ FRP)

Tank 2ndary Trait: None Tank Manual Gauge: False Tank Tightness: False Tank Inventory Control: False Tank ATG: False Tank Vapor Monitor: False Tank Groundwater Monitor: False Tank Double Walled: False Tank 2nd Contained: False Tank SIR: False Overfill Installed: False Spill Installed: False Cathodic Protection: True 10/01/1989 Date Installed: Tank Leak Detection Listed: True

Pipe Material: Fiberglass Reinforced Plastic

Pipe Other Material: None Pipe Type: Not Listed Pipe Auto Line Leak Detect.: False Pipe Leak Detection Listed: False Pipe Vapor Monitor: False Pipe Groundwater Monitor: False Pipe Dbl Walled: Not reported Pipe 2nd Contained: False Pipe SIR: False Pipe Leak Detection Listed: True

Tank ID:

Tank Status: Permanently Out of Use

Tank Capacity: 9800

Direction Distance Elevation

tion Site Database(s) EPA ID Number

BP STATION #24403 (Continued)

U003610702

EDR ID Number

Tank Contents: Gasoline

Tank Material: Fiberglass Reinforced Plastic

Tank 2ndary Trait: None Tank Manual Gauge: False Tank Tightness: False Tank Inventory Control: False Tank ATG: False Tank Vapor Monitor: False Tank Groundwater Monitor: False Tank Double Walled: False Tank 2nd Contained: False Tank SIR: False Overfill Installed: False Spill Installed: False Cathodic Protection: True Date Installed: 11/02/1989

Tank Leak Detection Listed: True

Pipe Material: Fiberglass Reinforced Plastic

Pipe Other Material: None Pipe Type: Not Listed Pipe Auto Line Leak Detect.: False Pipe Leak Detection Listed: False Pipe Vapor Monitor: False Pipe Groundwater Monitor: False Pipe Dbl Walled: Not reported Pipe 2nd Contained: False Pipe SIR: False Pipe Leak Detection Listed: True

Tank ID:

Tank Status: Permanently Out of Use

Tank Capacity: 550
Tank Contents: Used Oil

Tank Material: Fiberglass Reinforced Plastic

Tank 2ndary Trait: None Tank Manual Gauge: False Tank Tightness: False Tank Inventory Control: False Tank ATG: False Tank Vapor Monitor: False Tank Groundwater Monitor: False Tank Double Walled: False Tank 2nd Contained: False Tank SIR: False Overfill Installed: False Spill Installed: False Cathodic Protection: True 11/02/1989 Date Installed: Tank Leak Detection Listed: True

Pipe Material: Fiberglass Reinforced Plastic

Pipe Other Material:
Pipe Type:
Pipe Auto Line Leak Detect.:
Pipe Leak Detection Listed:
Pipe Vapor Monitor:
Pipe Groundwater Monitor:
Pipe Other Material:
None
Palse
Palse
Palse
Palse

Direction Distance

Elevation Site Database(s) EPA ID Number

BP STATION #24403 (Continued)

U003610702

EDR ID Number

Pipe Dbl Walled: Not reported
Pipe 2nd Contained: False
Pipe SIR: False
Pipe Leak Detection Listed: True

Tank ID:

Tank Status: Permanently Out of Use

Tank Capacity: 9800
Tank Contents: Gasoline

Tank Material: Fiberglass Reinforced Plastic

Tank 2ndary Trait: None Tank Manual Gauge: False Tank Tightness: False Tank Inventory Control: False Tank ATG: False Tank Vapor Monitor: False Tank Groundwater Monitor: False Tank Double Walled: False Tank 2nd Contained: False Tank SIR: False Overfill Installed: False Spill Installed: False Cathodic Protection: True 11/02/1989 Date Installed: Tank Leak Detection Listed: True

Pipe Material: Fiberglass Reinforced Plastic

Pipe Other Material: None Pipe Type: Not Listed Pipe Auto Line Leak Detect.: False Pipe Leak Detection Listed: False Pipe Vapor Monitor: False Pipe Groundwater Monitor: False Pipe Dbl Walled: Not reported Pipe 2nd Contained: False Pipe SIR: False Pipe Leak Detection Listed: True

BP STATION 24403 LUST U004165060 618 MAIN ST. UST N/A

< 1/8 KNOXVILLE, TN 37902

0.068 mi.

Actual:

917 ft.

В6

SE

357 ft. Site 3 of 5 in cluster B

Relative: LUST: Lower Region:

Region: STATE
Facility Id: 2470292
Current Status: 8 Case Closed
Product Released: Not reported
Discovery Date: 05/04/1992

How Discovered: 7 Environmental Audit

Cause: 7 Unknown
Case Manager: Steve Wilson
Case Description: Not reported

Section: FO

Priority: Not reported

Owner ID:

Company Name: BP OIL COMPANY

Direction Distance

Elevation Site Database(s) EPA ID Number

BP STATION 24403 (Continued)

U004165060

EDR ID Number

Owner Address: 5200 MARYLAND WAY DRIVE

Owner City: BRENTWOOD

Owner State: TN
Owner Zip Code: 37027
Owner Telephone: (615) 221-1412
Owner Address 2: Not reported fadd2: Not reported

Site Number:

Contact: Not reported Cac Contact: Not reported Contact Title: Not reported

Consultant Address 1: 1281 Kennestone Circle NW

Consultant Address 2: Suite 100
Contact City: Marietta
Contact State: GA

Contact Phone: 404-499-9000
Contact zip: 30066
Contact cac: CAC

UST:

Facility ID: 2470292
Facility Description: Gas Station
Owner ID: 302180

Owner Name: B P AMOCO OIL COMPANY
Owner Address: 5200 MARYLAND WAY DRIVE
Owner Address 2: STE 200, ATTN:SUSAN BYRANT

Owner City,St,Zip: BRENTWOOD, TN 37027

Owner Description: Commercial

Tank Number: 1
Tank ID: 12933
Tank Other Material: Not reported
RSN Red Tagged: Not reported
Fac Red Tagged: Not reported
Replacement: Not reported
Compartment ID: 13089
Compartment Letter: A

Compartment Status: Permanently Out of Use

Compartment Capacity: 9800 Small Delivery: Not reported Tank RD: NotListed Substance Description: Gasoline Date Installed: 11/02/1989 Date Last Used: 08/21/1989 Date Closed: Not reported Regulated: Regulated

Tank Material Desc: Fiberglass Reinforced Plastic

Tank Mod Desc: None
Tank Emergency: Not reported

Tank No Fee: Y

Overfill Type: Not reported

Overfill Device Installed: N Spill Device Installed: N

Date Removed From Ground: 1989-08-21 00:00:00
Pipe Material Desc: Fiberglass Reinforced Plastic

Pipe Other Material: Not reported Pipe RD: NotListed

Elevation Site

Distance

Site Database(s) EPA ID Number

BP STATION 24403 (Continued)

U004165060

EDR ID Number

Pipe Repaired: N

Flex Piping Type: Not reported Year Flex Piping Installed: Not reported

Tank Number: 2
Tank ID: 12934
Tank Other Material: Not reported
RSN Red Tagged: Not reported
Fac Red Tagged: Not reported
Replacement: Not reported
Compartment ID: 13090
Compartment Letter: A

Compartment Status: Permanently Out of Use

Compartment Capacity: 9800
Small Delivery: Not reported
Tank RD: NotListed
Substance Description: Gasoline
Date Installed: 11/02/1989
Date Last Used: 08/21/1989
Date Closed: Not reported
Regulated: Regulated

Tank Material Desc: Fiberglass Reinforced Plastic

Tank Mod Desc:
Tank Emergency:
Not reported
Tank No Fee:
Overfill Type:
Not reported
Not reported
Not reported
Not reported

Spill Device Installed: N

Date Removed From Ground: 1989-08-21 00:00:00
Pipe Material Desc: Fiberglass Reinforced Plastic

Pipe Other Material: Not reported
Pipe RD: NotListed
Pipe Repaired: N

Flex Piping Type: Not reported Year Flex Piping Installed: Not reported

Tank Number:

Tank ID:

Tank Other Material:

RSN Red Tagged:
Fac Red Tagged:

Replacement:

Compartment ID:

Compartment Letter:

Nat reported

Not reported

Not reported

Not reported

A

Compartment Status: Permanently Out of Use

Compartment Capacity: 9800

Small Delivery: Not reported
Tank RD: NotListed
Substance Description: Gasoline
Date Installed: 11/02/1989
Date Last Used: 08/21/1989
Date Closed: Not reported
Regulated: Regulated

Tank Material Desc: Fiberglass Reinforced Plastic

Tank Mod Desc: None

Direction Distance Elevation

Site Database(s) **EPA ID Number**

BP STATION 24403 (Continued)

U004165060

EDR ID Number

Tank Emergency: Not reported

Tank No Fee:

Overfill Type: Not reported

Overfill Device Installed: Ν Spill Device Installed:

Date Removed From Ground: 1989-08-21 00:00:00 Pipe Material Desc: Fiberglass Reinforced Plastic

Pipe Other Material: Not reported Pipe RD: NotListed Pipe Repaired: Flex Piping Type:

Not reported Year Flex Piping Installed: Not reported

Tank Number: Tank ID: 12936 Tank Other Material: Not reported RSN Red Tagged: Not reported Fac Red Tagged: Not reported Not reported Replacement: Compartment ID: 13092 Compartment Letter: Α

Compartment Status:

Permanently Out of Use

Compartment Capacity:

Small Delivery: Not reported Tank RD: NotListed Substance Description: Used Oil Date Installed: 11/02/1989 Date Last Used: 08/21/1989 Date Closed: Not reported Regulated: Regulated

Tank Material Desc: Fiberglass Reinforced Plastic

Tank Mod Desc: None Tank Emergency: Not reported

Tank No Fee:

Overfill Type: Not reported

Overfill Device Installed: Ν Spill Device Installed:

Date Removed From Ground: 1989-08-21 00:00:00 Fiberglass Reinforced Plastic Pipe Material Desc:

Pipe Other Material: Not reported Pipe RD: NotListed Pipe Repaired: Ν

Flex Piping Type: Not reported Year Flex Piping Installed: Not reported

Tank Number: 5 Tank ID: 12937 Tank Other Material: Not reported Not reported RSN Red Tagged: Fac Red Tagged: Not reported Not reported Replacement: Compartment ID: 13093 Compartment Letter:

Compartment Status: Permanently Out of Use

Compartment Capacity: 9800

Direction Distance

Elevation Site Database(s) EPA ID Number

BP STATION 24403 (Continued)

U004165060

EDR ID Number

Small Delivery:

Tank RD:

Substance Description:

Date Installed:

Date Last Used:

Date Closed:

Regulated:

Not reported

10/01/1989

01/10/1993

Not reported

Regulated:

Regulated

Tank Material Desc: Composite Steel w/FRP

Tank Mod Desc: None
Tank Emergency: Not reported

Tank No Fee:

Overfill Type: Not reported

Overfill Device Installed: N Spill Device Installed: N

Date Removed From Ground: 1993-10-30 00:00:00
Pipe Material Desc: Fiberglass Reinforced Plastic

Pipe Other Material: Not reported
Pipe RD: NotListed
Pipe Repaired: N

Flex Piping Type: Not reported Year Flex Piping Installed: Not reported

Tank Number: 6
Tank ID: 12938
Tank Other Material: Not reported
RSN Red Tagged: Not reported
Fac Red Tagged: Not reported
Replacement: Not reported
Compartment ID: 13094
Compartment Letter: A

Compartment Status: Permanently Out of Use

Compartment Capacity: 9800
Small Delivery: Not reported
Tank RD: NotListed
Substance Description: Gasoline
Date Installed: 10/01/1989
Date Last Used: 01/10/1993
Date Closed: Not reported
Regulated: Regulated

Tank Material Desc: Composite Steel w/FRP

Tank Mod Desc: None
Tank Emergency: Not reported

Tank No Fee:

Overfill Type: Not reported

Overfill Device Installed: N Spill Device Installed: N

Date Removed From Ground: 1993-10-30 00:00:00
Pipe Material Desc: Fiberglass Reinforced Plastic

Pipe Other Material:

Pipe RD:

NotListed

Pipe Repaired:

N

Flow Piping Type:

Not reported

Flex Piping Type: Not reported Year Flex Piping Installed: Not reported

Tank Number: 7

Direction Distance Elevation

Site Database(s) EPA ID Number

BP STATION 24403 (Continued)

U004165060

EDR ID Number

Tank ID: 12939
Tank Other Material: Not reported RSN Red Tagged: Not reported Fac Red Tagged: Not reported Replacement: Not reported Compartment ID: 13095
Compartment Letter: A

Compartment Status: Permanently Out of Use

Compartment Capacity: 9800 Small Delivery: Not reported Tank RD: NotListed Substance Description: Gasoline Date Installed: 10/01/1989 Date Last Used: 01/10/1993 Date Closed: Not reported Regulated: Regulated

Tank Material Desc: Composite Steel w/FRP

Tank Mod Desc: None
Tank Emergency: Not reported

Tank No Fee: Y

Overfill Type: Not reported

Overfill Device Installed: N
Spill Device Installed: N

Date Removed From Ground: 1993-10-30 00:00:00
Pipe Material Desc: Fiberglass Reinforced Plastic

Pipe Other Material: Not reported Pipe RD: NotListed

Pipe Repaired: N Flex Piping Type: Not reported

Year Flex Piping Installed: Not reported

Tank Number: 8
Tank ID: 12940
Tank Other Material: Not reported
RSN Red Tagged: Not reported
Fac Red Tagged: Not reported
Replacement: Not reported
Compartment ID: 13096
Compartment Letter: A

Compartment Status: Permanently Out of Use

Compartment Capacity: 550

Small Delivery:

Tank RD:

Substance Description:

Date Installed:

Date Last Used:

Date Closed:

Regulated:

Not reported

10/01/1989

01/10/1993

Regulated:

Not reported

Regulated

Tank Material Desc: Composite Steel w/FRP

Tank Mod Desc: None
Tank Emergency: Not reported

Tank No Fee: Y

Overfill Type: Not reported

Overfill Device Installed: N Spill Device Installed: N

Date Removed From Ground: 1993-10-30 00:00:00

Direction Distance

EDR ID Number Elevation Site Database(s) **EPA ID Number**

BP STATION 24403 (Continued) U004165060

Pipe Material Desc: Fiberglass Reinforced Plastic

Not reported Pipe Other Material: Pipe RD: NotListed Pipe Repaired: Ν

Flex Piping Type: Not reported Year Flex Piping Installed: Not reported

B7 CLOSED BP SITE #24403 LUST TRUST U002099694

SE **618 MAIN STREET** < 1/8 KNOXVILLE, TN

0.068 mi.

357 ft. Site 4 of 5 in cluster B

LUST TRUST: Relative: 2470292 Lower Facility Id:

Case Number: 1 Actual: Application Num: 97122 917 ft.

Tank Owner: Not reported Owner Id: Not reported Deductible: \$20,000.00 Applied Requested: Not reported Applied Not Eligible: Not reported Not reported Applied Net Pay: Not reported Applied Deductible: Applied Payment: Not reported Total Requested: 199530.3 Total Not Eligible: \$32,434.57 Total Paid: \$147,095.73 \$167,095.73 Total Net Pay: Case Status: Closed

В8 **CARBORUNDUM COMPANY THE*** 1000916147 RCRA NonGen / NLR MIDDLEBROOK PIKE TND042455899 **ESE**

KNOXVILLE, TN 37901 < 1/8

0.074 mi.

389 ft. Site 5 of 5 in cluster B

Relative: Date form received by agency: 11/19/1980 Lower

RCRA NonGen / NLR:

Facility name: CARBORUNDUM COMPANY THE*

Actual: Facility address: MIDDLEBROOK PIKE

919 ft.

KNOXVILLE, TN 37901

TND042455899 EPA ID: Mailing address: PO BOX 1269

KNOXVILLE, TN 37901 CARBORUNDUM COMPANY Contact:

Contact address: MIDDLEBROOK PIKE KNOXVILLE, TN 37901

Contact country:

(615) 555-1212 Contact telephone: Contact email: Not reported

EPA Region: 04

Facility is not located on Indian land. Additional information is not known. Land type:

Classification: Non-Generator

Description: Handler: Non-Generators do not presently generate hazardous waste N/A

Direction Distance

Distance Elevation Site EDR ID Number

Database(s) EPA ID Number

CARBORUNDUM COMPANY THE* (Continued)

1000916147

Handler Activities Summary:

U.S. importer of hazardous waste: No Mixed waste (haz. and radioactive): No Recycler of hazardous waste: No Transporter of hazardous waste: No Treater, storer or disposer of HW: No Underground injection activity: No On-site burner exemption: No Furnace exemption: No Used oil fuel burner: No Used oil processor: No User oil refiner: No Used oil fuel marketer to burner: No Used oil Specification marketer: No Used oil transfer facility: No Used oil transporter: No

Violation Status: No violations found

Evaluation Action Summary:

Evaluation date: 05/21/1984

Evaluation: COMPLIANCE EVALUATION INSPECTION ON-SITE

Area of violation:

Date achieved compliance:

Evaluation lead agency:

Not reported

Not reported

State

C9 CENTER CITY BUSINESS PARK (69 PROPERTIES)

US BROWNFIELDS 1016352641

FINDS N/A

< 1/8 KNOXVILLE, TN 37902

918 HENLEY ST

0.084 mi.

South

921 ft.

443 ft. Site 1 of 4 in cluster C

Relative: US BROWNFIELDS:

Higher Recipient name: Knoxville, City of Grant type: Assessment

Actual: Property name: CENTER CITY BUSINESS PARK (69 PROPERTIES)

Property #: Not reported
Parcel size: Not reported
Property Description: Not reported
Latitude: 35.960529

Latitude: 35.960529
Longitude: -83.920807
HCM label: Not reported
Map scale: Not reported
Point of reference: Not reported
Datum: Not reported
ACRES property ID: 13579
Start date: Not reported

Start date: Completed date: Not reported Not reported Acres cleaned up: Not reported Cleanup funding: Cleanup funding source: Not reported Not reported Assessment funding: Not reported Assessment funding source: Redevelopment funding: Not reported Redev. funding source: Not reported Redev. funding entity name: Not reported Redevelopment start date: Not reported Assessment funding entity: Not reported Map ID MAP FINDINGS
Direction

Distance Elevation

n Site Database(s) EPA ID Number

CENTER CITY BUSINESS PARK (69 PROPERTIES) (Continued)

1016352641

EDR ID Number

Cleanup funding entity: Not reported

Grant type: N/A

Accomplishment type: Phase I Environmental Assessment

Accomplishment count: (

Cooperative agreement #: 99491095
Ownership entity: Not reported
Current owner: Not reported
Did owner change: Not reported

Cleanup required: No

Video available: Not reported Not reported Photo available: Institutional controls required: Not reported IC Category proprietary controls: Not reported IC cat. info. devices: Not reported IC cat. gov. controls: Not reported IC cat. enforcement permit tools: Not reported Not reported IC in place date: IC in place: Unknown State/tribal program date: Not reported State/tribal program ID: Not reported State/tribal NFA date: Not reported Air contaminated: Not reported Air cleaned: Not reported Asbestos found: Not reported Asbestos cleaned: Not reported Not reported Controled substance found: Controled substance cleaned: Not reported Drinking water affected: Not reported Drinking water cleaned: Not reported

Groundwater affected:

Groundwater cleaned: Not reported Lead contaminant found: Not reported Lead cleaned up: Not reported No media affected: Not reported Not reported Unknown media affected: Not reported Other cleaned up: Other metals found: Not reported Other metals cleaned: Not reported Other contaminants found: Not reported Other contams found description: Not reported PAHs found: Not reported Not reported PAHs cleaned up: PCBs found: Not reported Not reported PCBs cleaned up: Petro products found: Not reported Petro products cleaned: Not reported Sediments found: Not reported Sediments cleaned: Not reported Soil affected:

Soil cleaned up: Not reported Surface water cleaned: Not reported VOCs found: Not reported VOCs cleaned: Not reported Cleanup other description: Not reported Not reported Num. of cleanup and re-dev. jobs: Past use greenspace acreage: Not reported Past use residential acreage: Not reported

Elevation Site

Distance

ite Database(s) EPA ID Number

CENTER CITY BUSINESS PARK (69 PROPERTIES) (Continued)

1016352641

EDR ID Number

Past use commercial acreage: Not reported Not reported Past use industrial acreage: Not reported Future use greenspace acreage: Future use residential acreage: Not reported Future use commercial acreage: Not reported Not reported Future use industrial acreage: Not reported Greenspace acreage and type: Not reported Superfund Fed. landowner flag: Arsenic cleaned up: Not reported Cadmium cleaned up: Not reported Chromium cleaned up: Not reported Copper cleaned up: Not reported Not reported Iron cleaned up: Not reported mercury cleaned up: nickel cleaned up: Not reported No clean up: Not reported Not reported Pesticides cleaned up: Selenium cleaned up: Not reported SVOCs cleaned up: Not reported Unknown clean up: Not reported Arsenic contaminant found: Not reported Cadmium contaminant found: Not reported Not reported Chromium contaminant found: Copper contaminant found: Not reported Iron contaminant found: Not reported Not reported Mercury contaminant found: Nickel contaminant found: Not reported No contaminant found: Not reported Pesticides contaminant found: Not reported Not reported Selenium contaminant found: Not reported SVOCs contaminant found: Unknown contaminant found: Not reported Future Use: Multistory Not reported Media affected Bluiding Material: Not reported Not reported Media affected indoor air: Building material media cleaned up: Not reported Indoor air media cleaned up: Not reported Unknown media cleaned up: Not reported Past Use: Multistory Not reported

FINDS:

Registry ID: 110039555692

Environmental Interest/Information System

US EPA Assessment, Cleanup and Redevelopment Exchange System (ACRES) is an federal online database for Brownfields Grantees to

electronically submit data directly to EPA.

Direction Distance

Elevation Site Database(s) **EPA ID Number**

C10 **MORRIS AVENUE (ZONE 1) US BROWNFIELDS** 1012235518 N/A

South 918 HENLEY ST KNOXVILLE, TN 37902 < 1/8

0.084 mi.

443 ft. Site 2 of 4 in cluster C

Relative: Higher

US BROWNFIELDS:

Recipient name: Knoxville, City of Grant type: Assessment

Actual: Property name: MORRIS AVENUE (ZONE 1) 921 ft.

Property #: Not reported

Parcel size: 80 Property Description: Not reported Latitude: 35.960529

-83.920807 Longitude: HCM label: Not reported Map scale: Not reported Point of reference: Not reported Not reported Datum: ACRES property ID: 13567 Start date: Not reported Completed date: Not reported Acres cleaned up: Not reported Cleanup funding: Not reported Not reported Cleanup funding source: Assessment funding: Not reported Not reported Assessment funding source: Not reported Redevelopment funding: Redev. funding source: Not reported Redev. funding entity name: Not reported Redevelopment start date: Not reported Assessment funding entity: Not reported Cleanup funding entity: Not reported

Grant type:

Accomplishment type: Phase I Environmental Assessment

Not reported

Accomplishment count:

Controled substance cleaned:

99491095 Cooperative agreement #: Not reported Ownership entity: Not reported Current owner: Did owner change: Not reported Cleanup required: Not reported Video available: Not reported Photo available: Not reported Institutional controls required: Not reported IC Category proprietary controls: Not reported Not reported IC cat. info. devices: Not reported IC cat. gov. controls: IC cat. enforcement permit tools: Not reported IC in place date: Not reported IC in place: Unknown State/tribal program date: Not reported State/tribal program ID: Not reported State/tribal NFA date: Not reported Air contaminated: Not reported Not reported Air cleaned: Asbestos found: Not reported Asbestos cleaned: Not reported Controled substance found: Not reported **EDR ID Number**

Map ID MAP FINDINGS
Direction

Distance Elevation

Site Database(s) EPA ID Number

MORRIS AVENUE (ZONE 1) (Continued)

1012235518

EDR ID Number

Drinking water affected: Not reported Drinking water cleaned: Not reported Groundwater affected: Not reported Not reported Groundwater cleaned: Lead contaminant found: Not reported Lead cleaned up: Not reported No media affected: Not reported Not reported Unknown media affected: Other cleaned up: Not reported Other metals found: Not reported Other metals cleaned: Not reported Not reported Other contaminants found: Other contams found description: Not reported PAHs found: Not reported PAHs cleaned up: Not reported PCBs found: Not reported Not reported PCBs cleaned up: Petro products found: Not reported Petro products cleaned: Not reported Sediments found: Not reported Sediments cleaned: Not reported Soil affected: Not reported Soil cleaned up: Not reported Surface water cleaned: Not reported VOCs found: Not reported Not reported VOCs cleaned: Cleanup other description: Not reported Num. of cleanup and re-dev. jobs: Not reported Past use greenspace acreage: Not reported Past use residential acreage: Not reported Past use commercial acreage: Not reported Past use industrial acreage: Not reported Future use greenspace acreage: Not reported Future use residential acreage: Not reported Not reported Future use commercial acreage: Not reported Future use industrial acreage: Greenspace acreage and type: Not reported Superfund Fed. landowner flag: Not reported Arsenic cleaned up: Not reported Cadmium cleaned up: Not reported Not reported Chromium cleaned up: Copper cleaned up: Not reported Iron cleaned up: Not reported Not reported mercury cleaned up: Not reported nickel cleaned up: No clean up: Not reported Pesticides cleaned up: Not reported Selenium cleaned up: Not reported SVOCs cleaned up: Not reported Not reported Unknown clean up: Arsenic contaminant found: Not reported Cadmium contaminant found: Not reported Chromium contaminant found: Not reported Not reported Copper contaminant found: Iron contaminant found: Not reported Mercury contaminant found: Not reported Nickel contaminant found: Not reported

Direction Distance

EDR ID Number Elevation Site Database(s) **EPA ID Number**

MORRIS AVENUE (ZONE 1) (Continued)

1012235518

No contaminant found: Not reported Not reported Pesticides contaminant found: Not reported Selenium contaminant found: Not reported SVOCs contaminant found: Unknown contaminant found: Not reported Not reported Future Use: Multistory Not reported Media affected Bluiding Material: Not reported Media affected indoor air: Building material media cleaned up: Not reported Indoor air media cleaned up: Not reported Not reported Unknown media cleaned up: Past Use: Multistory Not reported

US BROWNFIELDS C11 **54 PROPERTIES** 1016352638 South 918 HENLEY ST **FINDS** N/A

< 1/8 KNOXVILLE, TN 37902

0.084 mi.

Site 3 of 4 in cluster C 443 ft.

Relative: Higher

US BROWNFIELDS: Recipient name:

Knoxville, City of Grant type: Assessment Actual: **54 PROPERTIES** Property name: 921 ft. Property #: Not reported

> Parcel size: Not reported Property Description: Not reported Latitude: 35.960529 Longitude: -83.920807 Not reported HCM label: Map scale: Not reported Point of reference: Not reported Datum: Not reported

> ACRES property ID: 13578 Not reported Start date: Completed date: Not reported Acres cleaned up: Not reported Cleanup funding: Not reported Cleanup funding source: Not reported Assessment funding: Not reported Assessment funding source: Not reported Redevelopment funding: Not reported Redev. funding source: Not reported Redev. funding entity name: Not reported Not reported Redevelopment start date: Assessment funding entity: Not reported Cleanup funding entity: Not reported

Grant type: N/A

Phase I Environmental Assessment Accomplishment type:

Accomplishment count: 0

99491095 Cooperative agreement #: Ownership entity: Not reported Not reported Current owner: Not reported Did owner change: Cleanup required: Not reported Video available: Not reported Photo available: Not reported Institutional controls required: Not reported IC Category proprietary controls: Not reported Map ID MAP FINDINGS Direction

Distance Elevation Site

Database(s)

54 PROPERTIES (Continued) 1016352638

IC cat. info. devices: Not reported Not reported IC cat. gov. controls: Not reported IC cat. enforcement permit tools: IC in place date: Not reported IC in place: Unknown State/tribal program date: Not reported State/tribal program ID: Not reported Not reported State/tribal NFA date: Air contaminated: Not reported Air cleaned: Not reported Not reported Asbestos found: Asbestos cleaned: Not reported Controled substance found: Not reported Controled substance cleaned: Not reported Drinking water affected: Not reported Drinking water cleaned: Not reported Not reported Groundwater affected: Groundwater cleaned: Not reported Lead contaminant found: Not reported Lead cleaned up: Not reported Not reported No media affected: Unknown media affected: Not reported Other cleaned up: Not reported Other metals found: Not reported Other metals cleaned: Not reported Not reported Other contaminants found: Other contams found description: Not reported PAHs found: Not reported PAHs cleaned up: Not reported PCBs found: Not reported PCBs cleaned up: Not reported Petro products found: Not reported Petro products cleaned: Not reported Sediments found: Not reported Not reported Sediments cleaned: Soil affected: Not reported Soil cleaned up: Not reported Surface water cleaned: Not reported VOCs found: Not reported VOCs cleaned: Not reported Cleanup other description: Not reported Not reported Num. of cleanup and re-dev. jobs: Past use greenspace acreage: Not reported Not reported Past use residential acreage: Not reported Past use commercial acreage: Past use industrial acreage: Not reported Not reported Future use greenspace acreage: Future use residential acreage: Not reported Future use commercial acreage: Not reported Not reported Future use industrial acreage: Greenspace acreage and type: Not reported Superfund Fed. landowner flag: Not reported Not reported Arsenic cleaned up: Cadmium cleaned up: Not reported Chromium cleaned up: Not reported Copper cleaned up: Not reported Iron cleaned up: Not reported

TC4314471.2s Page 29

EDR ID Number

EPA ID Number

Direction Distance

EDR ID Number Elevation Site Database(s) **EPA ID Number**

54 PROPERTIES (Continued)

1016352638

mercury cleaned up: Not reported Not reported nickel cleaned up: No clean up: Not reported Pesticides cleaned up: Not reported Selenium cleaned up: Not reported Not reported SVOCs cleaned up: Not reported Unknown clean up: Not reported Arsenic contaminant found: Not reported Cadmium contaminant found: Chromium contaminant found: Not reported Not reported Copper contaminant found: Iron contaminant found: Not reported Mercury contaminant found: Not reported Nickel contaminant found: Not reported No contaminant found: Not reported Not reported Pesticides contaminant found: Not reported Selenium contaminant found: SVOCs contaminant found: Not reported Unknown contaminant found: Not reported Future Use: Multistory Not reported Media affected Bluiding Material: Not reported Media affected indoor air: Not reported Building material media cleaned up: Not reported Indoor air media cleaned up: Not reported Not reported Unknown media cleaned up: Not reported Past Use: Multistory

FINDS:

Registry ID: 110039555665

Environmental Interest/Information System

US EPA Assessment, Cleanup and Redevelopment Exchange System (ACRES)

is an federal online database for Brownfields Grantees to

electronically submit data directly to EPA.

C12 **FOUNDRY AREA (ZONE 5B) US BROWNFIELDS** 1012235554 N/A

South 918 HENLEY ST < 1/8 KNOXVILLE, TN 37902

0.084 mi.

443 ft.

Site 4 of 4 in cluster C

US BROWNFIELDS: Relative:

Recipient name: Knoxville, City of Higher Grant type: Assessment

Actual: Property name: FOUNDRY AREA (ZONE 5B)

921 ft. Property #: Not reported

Parcel size: 2.2

Property Description: Scrap metal storage

35.960525 Latitude: Longitude: -83.920829 HCM label: Not reported Map scale: Not reported Point of reference: Not reported Datum: Not reported ACRES property ID: 13568

MAP FINDINGS Map ID Direction

Distance Elevation

Site Database(s) **EPA ID Number**

FOUNDRY AREA (ZONE 5B) (Continued)

1012235554

EDR ID Number

Start date: Not reported Not reported Completed date: Not reported Acres cleaned up: Not reported Cleanup funding: Cleanup funding source: Not reported Not reported Assessment funding: Assessment funding source: Not reported Not reported Redevelopment funding: Redev. funding source: Not reported Redev. funding entity name: Not reported Not reported Redevelopment start date: Assessment funding entity: Not reported Cleanup funding entity: Not reported

Grant type:

Accomplishment type: Phase I Environmental Assessment

Accomplishment count:

Cooperative agreement #: 99491095 Ownership entity: Not reported Current owner: Not reported Did owner change: Not reported Cleanup required: Not reported Video available: Not reported Photo available: Not reported Institutional controls required: Not reported IC Category proprietary controls: Not reported Not reported IC cat. info. devices: IC cat. gov. controls: Not reported IC cat. enforcement permit tools: Not reported IC in place date: Not reported IC in place: Unknown State/tribal program date: Not reported State/tribal program ID: Not reported State/tribal NFA date: Not reported Air contaminated: Not reported Not reported Air cleaned: Not reported Asbestos found: Asbestos cleaned: Not reported Controled substance found: Not reported Controled substance cleaned: Not reported Drinking water affected: Not reported Not reported Drinking water cleaned: Not reported Groundwater affected: Groundwater cleaned: Not reported Not reported Lead contaminant found:

Other metals found: Other metals cleaned: Not reported

Not reported

Not reported

Not reported

Not reported

Other contaminants found:

Lead cleaned up: No media affected:

Other cleaned up:

Unknown media affected:

Other contams found description: Mercury

PAHs found:

PAHs cleaned up: Not reported

PCBs found:

Not reported PCBs cleaned up: Petro products found: Not reported

Distance
Elevation Site

Database(s)

EDR ID Number EPA ID Number

FOUNDRY AREA (ZONE 5B) (Continued)

1012235554

Petro products cleaned: Not reported Not reported Sediments found: Not reported Sediments cleaned: Soil affected: Not reported Soil cleaned up: Not reported Surface water cleaned: Not reported VOCs found: Not reported Not reported VOCs cleaned: Cleanup other description: Not reported Num. of cleanup and re-dev. jobs: Not reported Not reported Past use greenspace acreage: Not reported Past use residential acreage: Past use commercial acreage: Not reported Past use industrial acreage: Not reported Future use greenspace acreage: Not reported Future use residential acreage: Not reported Not reported Future use commercial acreage: Future use industrial acreage: Not reported Greenspace acreage and type: Not reported Superfund Fed. landowner flag: Not reported Arsenic cleaned up: Not reported Cadmium cleaned up: Not reported Chromium cleaned up: Not reported Copper cleaned up: Not reported Iron cleaned up: Not reported mercury cleaned up: Not reported nickel cleaned up: Not reported No clean up: Not reported Pesticides cleaned up: Not reported Not reported Selenium cleaned up: SVOCs cleaned up: Not reported Unknown clean up: Not reported Arsenic contaminant found: Not reported Cadmium contaminant found: Not reported Not reported Chromium contaminant found: Not reported Copper contaminant found: Iron contaminant found: Not reported Mercury contaminant found: Not reported Nickel contaminant found: Not reported No contaminant found: Not reported Pesticides contaminant found: Not reported Not reported Selenium contaminant found: SVOCs contaminant found: Not reported Not reported Unknown contaminant found: Not reported Future Use: Multistory Media affected Bluiding Material: Not reported Media affected indoor air: Not reported Building material media cleaned up: Not reported Indoor air media cleaned up: Not reported Unknown media cleaned up: Not reported Past Use: Multistory Not reported

Direction Distance

EDR ID Number Elevation Site Database(s) **EPA ID Number**

D13 **SUNSPHERE** HIST UST U003721637 NW

810 WEST CLINCH AVENUE N/A KNOXVILLE, TN 37902

0.096 mi.

< 1/8

508 ft. Site 1 of 4 in cluster D

Relative: Lower

886 ft.

HIST UST: Facility ID:

2-471270 Facility Description: Other Actual: Owner ID: 157414

> Owner Name: KNOXVILLE PUBLIC BUILDING AUTHORITY

Owner Address: 400 Main St. Room M22 Owner City, St, Zip: Knoxville, TN 37902 (865) 215-2121 Owner Telephone: Owner Description: Local Government

Tank ID:

Tank Status: **Permanently Out of Use**

Tank Capacity: 285 Tank Contents: Diesel

Tank Material: Asphalt Coated or Bare Steel

Tank 2ndary Trait: None Tank Manual Gauge: False Tank Tightness: False Tank Inventory Control: False Tank ATG: False Tank Vapor Monitor: False Tank Groundwater Monitor: False Tank Double Walled: False Tank 2nd Contained: False Tank SIR: False Overfill Installed: False

Spill Installed: False Cathodic Protection: False Date Installed: 12/01/1981 Tank Leak Detection Listed: True Pipe Material: Bare Steel Pipe Other Material: None Safe Suction Pipe Type: Pipe Auto Line Leak Detect.: False

Pipe Vapor Monitor: False Pipe Groundwater Monitor: False Pipe Dbl Walled: Not reported Pipe 2nd Contained: False Pipe SIR: False Pipe Leak Detection Listed: True

Pipe Leak Detection Listed:

U004165563 D14 **SUNSPHERE** UST N/A

NW **810 WEST CLINCH AVENUE** KNOXVILLE, TN 37902 < 1/8

0.096 mi.

Site 2 of 4 in cluster D 508 ft.

UST: Relative:

2471270 Facility ID: Lower Facility Description: Other Actual: Owner ID: 309495

886 ft. KNOXVILLE PUBLIC BUILDING AUTHORITY Owner Name:

False

Owner Address: 400 MAIN ST. ROOM M22

Direction Distance

EDR ID Number Elevation Site Database(s) **EPA ID Number**

SUNSPHERE (Continued) U004165563

Owner Address 2: Not reported

KNOXVILLE, TN 37902 Owner City, St, Zip: Owner Description: Local Government

Tank Number: 53034 Tank ID: Tank Other Material: Not reported RSN Red Tagged: Not reported Fac Red Tagged: Not reported

Replacement: Compartment ID: 53836 Compartment Letter:

Compartment Status: Permanently Out of Use

Compartment Capacity:

Small Delivery: Not reported Tank RD: ATG NotListed

Substance Description: Diesel 12/01/1981 Date Installed: Date Last Used: 07/07/2000 Date Closed: Not reported Regulated: Regulated

Tank Material Desc: Asphalt Coated or Bare Steel

Tank Mod Desc: None

Tank Emergency: Not reported Tank No Fee:

Overfill Type: **Ball Float Valves**

Overfill Device Installed: N Spill Device Installed:

2000-07-07 00:00:00 Date Removed From Ground:

Pipe Material Desc: Bare Steel Pipe Other Material: Not reported

1YrTightTest NotListed Pipe RD:

Pipe Repaired:

Flex Piping Type: Not reported Year Flex Piping Installed: Not reported

LUST S107460469 D15 **SUNSPHERE** N/A

1a Completed Tank Closure

NW **810 CLINCH AVENUE** < 1/8 KNOXVILLE, TN 37902

0.097 mi.

511 ft. Site 3 of 4 in cluster D

Current Status:

Relative: Lower

LUST: Region: STATE Facility Id: 2471270

Actual: 887 ft.

Product Released: Not reported 09/26/2000 Discovery Date: How Discovered: 1 At Closure 2 Overfill Cause: Case Manager: Ryan Hyers Case Description: Not reported Section: Not reported Priority: Not reported

Owner ID:

Company Name: Not reported Owner Address: Not reported Owner City: Not reported

Direction Distance

Elevation Site Database(s) EPA ID Number

SUNSPHERE (Continued) S107460469

Owner State:

Owner Zip Code:

Owner Telephone:

Owner Address 2:

fadd2:

Not reported

Not reported

Not reported

Not reported

Site Number:

Contact: Not reported Cac Contact: Not reported Contact Title: Not reported Consultant Address 1: Not reported Consultant Address 2: Not reported Not reported Contact City: Contact State: Not reported Not reported Contact Phone: Contact zip: Not reported Contact cac: Not reported

 16
 FIRST MANAGEMENT CORPORATION
 RCRA NonGen / NLR
 1000883127

 ESE
 920 WEST WALNUT STREET
 FINDS
 TND003383676

 < 1/8</td>
 KNOXVILLE, TN 37902

< 1/8 0.108 mi. 570 ft.

Relative: RCRA NonGen / NLR:

Higher Date form received by agency: 03/02/1993

Facility name: FIRST MANAGEMENT CORPORATION

Actual: Facility address: 920 WEST WALNUT STREET

920 ft. KNOXVILLE, TN 37000

EPA ID: TND003383676

Mailing address: PO BOX 52607 KNOXVILLE, TN 37950

Contact: GLENN PRUITT

Contact address: 920 WEST WALNUT STREET

KNOXVILLE, TN 37000

Contact country: US

Contact telephone: (615) 588-8544 Contact email: Not reported

EPA Region: 04

Land type: Facility is not located on Indian land. Additional information is not known.

Classification: Non-Generator

Description: Handler: Non-Generators do not presently generate hazardous waste

Handler Activities Summary:

U.S. importer of hazardous waste: No Mixed waste (haz. and radioactive): No Recycler of hazardous waste: No Transporter of hazardous waste: No Treater, storer or disposer of HW: No Underground injection activity: No On-site burner exemption: No Furnace exemption: No Used oil fuel burner: No Used oil processor: No User oil refiner: No Used oil fuel marketer to burner: No Used oil Specification marketer: No Used oil transfer facility: Nο **EDR ID Number**

Direction Distance

Elevation Site Database(s) EPA ID Number

FIRST MANAGEMENT CORPORATION (Continued)

1000883127

EDR ID Number

Used oil transporter: No

Facility Has Received Notices of Violations:

Regulation violated: SR - .10(1)(g)1(i)
Area of violation: LDR - General
Date violation determined: 06/07/1993
Date achieved compliance: Violation lead agency: State

Enforcement action: WRITTEN INFORMAL

Enforcement action date: 06/07/1993
Enf. disposition status: Not reported
Enf. disp. status date: Not reported
Enforcement lead agency: State
Proposed penalty amount: Not reported
Final penalty amount: Not reported
Paid penalty amount: Not reported

Regulation violated: SR - .08(4)

Area of violation: Generators - General

Date violation determined: 03/08/1993
Date achieved compliance: 04/20/1993
Violation lead agency: State

Enforcement action date:

Enforcement action: WRITTEN INFORMAL

03/08/1993

Enf. disposition status:

Enf. disp. status date:

Enforcement lead agency:

Proposed penalty amount:

Final penalty amount:

Paid penalty amount:

Not reported

Not reported

Not reported

Not reported

Regulation violated: SR - .10(1)(g)1(vii)
Area of violation: LDR - General
Date violation determined: 03/08/1993
Date achieved compliance: 06/07/1993
Violation lead agency: State

Enforcement action: WRITTEN INFORMAL

Enforcement action date: 03/08/1993
Enf. disposition status: Not reported
Enf. disp. status date: Not reported
Enforcement lead agency: State
Proposed penalty amount: Not reported
Final penalty amount: Not reported
Paid penalty amount: Not reported

Regulation violated: SR - 11-.03(5)(b)1;0432

Area of violation: Generators - Records/Reporting

Date violation determined: 01/06/1993
Date achieved compliance: 04/20/1993
Violation lead agency: State

Enforcement action: WRITTEN INFORMAL

Enforcement action date: 01/25/1993
Enf. disposition status: Not reported
Enf. disp. status date: Not reported
Enforcement lead agency: State
Proposed penalty amount: Not reported
Final penalty amount: Not reported

Direction Distance

Elevation Site Database(s) EPA ID Number

FIRST MANAGEMENT CORPORATION (Continued)

1000883127

EDR ID Number

Paid penalty amount: Not reported

Regulation violated: SR - 11-.07(1)(b)1(ii);3510
Area of violation: TSD - General Facility Standards

Date violation determined: 09/19/1991
Date achieved compliance: 10/09/1991
Violation lead agency: State

Enforcement action: WRITTEN INFORMAL

Enforcement action date: 09/19/1991
Enf. disposition status: Not reported
Enf. disp. status date: Not reported
Enforcement lead agency: State
Proposed penalty amount: Not reported
Final penalty amount: Not reported
Paid penalty amount: Not reported

Regulation violated: Not reported

Area of violation: Generators - Pre-transport

Date violation determined: 09/19/1991
Date achieved compliance: 10/09/1991
Violation lead agency: State

Enforcement action: WRITTEN INFORMAL

Enforcement action date: 09/19/1991
Enf. disposition status: Not reported
Enf. disp. status date: Not reported
Enforcement lead agency: State
Proposed penalty amount: Not reported
Final penalty amount: Not reported
Paid penalty amount: Not reported

Regulation violated: SR - 11-.03(5)(b)1;0435

Area of violation: Generators - Records/Reporting

Date violation determined: 08/30/1991
Date achieved compliance: 11/15/1991
Violation lead agency: State

Enforcement action: WRITTEN INFORMAL

Enforcement action date: 08/30/1991
Enf. disposition status: Not reported
Enf. disp. status date: Not reported
Enforcement lead agency: State
Proposed penalty amount: Not reported
Final penalty amount: Not reported
Paid penalty amount: Not reported

Regulation violated: SR - 11-.03(5)(b)1;0435

Area of violation: Generators - Records/Reporting

Date violation determined: 08/30/1991
Date achieved compliance: 11/15/1991
Violation lead agency: State

Enforcement action: WRITTEN INFORMAL

Enforcement action date: 04/20/1988
Enf. disposition status: Not reported
Enf. disp. status date: Not reported
Enforcement lead agency: State
Proposed penalty amount: Not reported
Final penalty amount: Not reported
Paid penalty amount: Not reported

Distance

Elevation Site Database(s) EPA ID Number

FIRST MANAGEMENT CORPORATION (Continued)

1000883127

EDR ID Number

Regulation violated: SR - 11-.03(4)(b)1(v);0100
Area of violation: Generators - General

Date violation determined: 01/11/1991
Date achieved compliance: 09/19/1991
Violation lead agency: State

Enforcement action: WRITTEN INFORMAL

Enforcement action date: 01/28/1991
Enf. disposition status: Not reported
Enf. disp. status date: Not reported
Enforcement lead agency: State
Proposed penalty amount: Not reported
Final penalty amount: Not reported
Paid penalty amount: Not reported

Regulation violated: Not reported
Area of violation: Generators - General

Date violation determined: 01/11/1991
Date achieved compliance: 09/19/1991

Date achieved compliance: 09/19/19
Violation lead agency: State

Enforcement action: WRITTEN INFORMAL

Enforcement action date:

Enf. disposition status:

Enf. disp. status date:

Enforcement lead agency:

Proposed penalty amount:

Final penalty amount:

Paid penalty amount:

O1/28/1991

Not reported

Not reported

Not reported

Not reported

Not reported

Regulation violated: SR - 11-.03(2)(d);0027 Area of violation: Generators - General

Date violation determined: 04/18/1988
Date achieved compliance: 04/28/1988
Violation lead agency: State

Enforcement action: WRITTEN INFORMAL

Enforcement action date: 08/30/1991
Enf. disposition status: Not reported
Enf. disp. status date: Not reported
Enforcement lead agency: State
Proposed penalty amount: Not reported
Final penalty amount: Not reported
Paid penalty amount: Not reported

Regulation violated: Not reported

Area of violation: Generators - General

Date violation determined: 04/18/1988
Date achieved compliance: 04/28/1988

Violation lead agency: State

Enforcement action: WRITTEN INFORMAL Enforcement action date: 04/20/1988
Enf. disposition status: Not reported Enforcement lead agency: State
Proposed penalty amount: Not reported

Proposed penalty amount: Not reported Final penalty amount: Not reported Paid penalty amount: Not reported Not reported

Regulation violated: SR - 11-.03(2)(d);0027

Direction Distance

Elevation Site Database(s) EPA ID Number

FIRST MANAGEMENT CORPORATION (Continued)

1000883127

EDR ID Number

Area of violation: Generators - General

Date violation determined: 04/18/1988
Date achieved compliance: 04/28/1988
Violation lead agency: State

Enforcement action: WRITTEN INFORMAL

Enforcement action date: 04/20/1988
Enf. disposition status: Not reported
Enf. disp. status date: Not reported
Enforcement lead agency: State
Proposed penalty amount: Not reported
Final penalty amount: Not reported
Paid penalty amount: Not reported

Evaluation Action Summary:

Evaluation date: 02/08/1994

Evaluation: COMPLIANCE EVALUATION INSPECTION ON-SITE

Area of violation:

Date achieved compliance:

Evaluation lead agency:

Not reported

Not reported

State

Evaluation date: 06/07/1993

Evaluation: NON-FINANCIAL RECORD REVIEW

Area of violation: LDR - General Date achieved compliance: 06/07/1993 Evaluation lead agency: State

Evaluation date: 06/07/1993

Evaluation: COMPLIANCE SCHEDULE EVALUATION

Area of violation:
Date achieved compliance:
Evaluation lead agency:
Not reported
State

Evaluation date: 04/20/1993

Evaluation: NOT A SIGNIFICANT NON-COMPLIER

Area of violation:

Date achieved compliance:

Evaluation lead agency:

Not reported

Not reported

State

Evaluation date: 04/20/1993

Evaluation: COMPLIANCE SCHEDULE EVALUATION

Area of violation:

Date achieved compliance:

Evaluation lead agency:

Not reported

Not reported

State

Evaluation date: 03/08/1993

Evaluation: NON-FINANCIAL RECORD REVIEW

Area of violation: LDR - General Date achieved compliance: 06/07/1993 Evaluation lead agency: State

Evaluation date: 03/08/1993

Evaluation: NON-FINANCIAL RECORD REVIEW

Area of violation: Generators - General

Date achieved compliance: 04/20/1993 Evaluation lead agency: State

Evaluation date: 01/06/1993

Direction Distance

Elevation Site Database(s) EPA ID Number

FIRST MANAGEMENT CORPORATION (Continued)

1000883127

EDR ID Number

Evaluation: GROUNDWATER MONITORING EVALUATION

Area of violation: Not reported
Date achieved compliance: Not reported
Evaluation lead agency: State

Evaluation date: 01/06/1993

Evaluation: FOCUSED COMPLIANCE INSPECTION

Area of violation:

Date achieved compliance:

Evaluation lead agency:

Not reported

State

Evaluation date: 01/06/1993

Evaluation: COMPLIANCE EVALUATION INSPECTION ON-SITE

Area of violation: Generators - Records/Reporting

Date achieved compliance: 04/20/1993 Evaluation lead agency: State

Evaluation date: 01/06/1993

Evaluation: SIGNIFICANT NON-COMPLIER

Area of violation:

Date achieved compliance:

Evaluation lead agency:

Not reported

Not reported

State

Evaluation date: 11/15/1991

Evaluation: COMPLIANCE SCHEDULE EVALUATION

Area of violation:

Date achieved compliance:

Evaluation lead agency:

Not reported

Not reported

State

Evaluation date: 09/19/1991

Evaluation: COMPLIANCE SCHEDULE EVALUATION

Area of violation: TSD - General Facility Standards

Date achieved compliance: 10/09/1991 Evaluation lead agency: State

Evaluation date: 09/19/1991

Evaluation: COMPLIANCE SCHEDULE EVALUATION

Area of violation:

Date achieved compliance:

Evaluation lead agency:

Not reported

Not reported

State

Evaluation date: 09/19/1991

Evaluation: COMPLIANCE SCHEDULE EVALUATION

Area of violation: Generators - General

Date achieved compliance: 09/19/1991 Evaluation lead agency: State

Evaluation date: 09/19/1991

Evaluation: COMPLIANCE SCHEDULE EVALUATION

Area of violation: Generators - Pre-transport

Date achieved compliance: 10/09/1991 Evaluation lead agency: State

Evaluation date: 08/30/1991

Evaluation: NON-FINANCIAL RECORD REVIEW

Area of violation: Not reported Date achieved compliance: Not reported

Direction Distance

Elevation Site Database(s) **EPA ID Number**

FIRST MANAGEMENT CORPORATION (Continued)

1000883127

EDR ID Number

Evaluation lead agency: State

Evaluation date: 01/11/1991

COMPLIANCE EVALUATION INSPECTION ON-SITE Evaluation:

Area of violation: Generators - General

Date achieved compliance: 09/19/1991 Evaluation lead agency: State

01/11/1991 Evaluation date:

Evaluation: FOCUSED COMPLIANCE INSPECTION

Area of violation: Not reported Date achieved compliance: Not reported Evaluation lead agency: State

Evaluation date: 04/28/1988

Evaluation: COMPLIANCE SCHEDULE EVALUATION

Not reported Area of violation: Date achieved compliance: Not reported Evaluation lead agency: State

Evaluation date: 04/18/1988

Evaluation: COMPLIANCE EVALUATION INSPECTION ON-SITE

Area of violation: Generators - General

Date achieved compliance: 04/28/1988 Evaluation lead agency: State

Evaluation date: 04/18/1988

Evaluation: COMPLIANCE EVALUATION INSPECTION ON-SITE

Area of violation: Generators - Records/Reporting

Date achieved compliance: 11/15/1991 Evaluation lead agency: State

FINDS:

Registry ID: 110007847893

Environmental Interest/Information System

RCRAInfo is a national information system that supports the Resource Conservation and Recovery Act (RCRA) program through the tracking of events and activities related to facilities that generate, transport, and treat, store, or dispose of hazardous waste. RCRAInfo allows RCRA program staff to track the notification, permit, compliance, and

corrective action activities required under RCRA.

D17 STUBLEY-KNOX LITHO CO RCRA NonGen / NLR 1000916681 NW **500 HENLEY FINDS** TND055579650

< 1/8 KNOXVILLE, TN 37901

0.121 mi.

639 ft. Site 4 of 4 in cluster D

RCRA NonGen / NLR: Relative:

Date form received by agency: 11/19/1980 Lower

Facility name: STUBLEY-KNOX LITHO CO

Actual: Facility address: 500 HENLEY

909 ft. KNOXVILLE, TN 37901

> EPA ID: TND055579650 Mailing address: PO BOX 1948

Direction Distance

Elevation Site Database(s) EPA ID Number

STUBLEY-KNOX LITHO CO (Continued)

1000916681

EDR ID Number

KNOXVILLE, TN 37901

Contact: STUBLEY-KNOX LITHO

Contact address: 500 HENLEY

KNOXVILLE, TN 37901

Contact country: US

Contact telephone: (615) 555-1212 Contact email: Not reported

EPA Region: 04

Land type: Facility is not located on Indian land. Additional information is not known.

Classification: Non-Generator

Description: Handler: Non-Generators do not presently generate hazardous waste

Handler Activities Summary:

U.S. importer of hazardous waste: No Mixed waste (haz. and radioactive): No Recycler of hazardous waste: No Transporter of hazardous waste: No Treater, storer or disposer of HW: No Underground injection activity: No On-site burner exemption: No Furnace exemption: No Used oil fuel burner: No Used oil processor: No User oil refiner: No Used oil fuel marketer to burner: No Used oil Specification marketer: No Used oil transfer facility: No Used oil transporter: No

Violation Status: No violations found

Evaluation Action Summary:

Evaluation date: 06/13/1985

Evaluation: COMPLIANCE EVALUATION INSPECTION ON-SITE

Area of violation:

Date achieved compliance:

Evaluation lead agency:

Not reported

Not reported

State

FINDS:

Registry ID: 110004968973

Environmental Interest/Information System

RCRAInfo is a national information system that supports the Resource Conservation and Recovery Act (RCRA) program through the tracking of events and activities related to facilities that generate, transport, and treat, store, or dispose of hazardous waste. RCRAInfo allows RCRA program staff to track the notification, permit, compliance, and corrective action activities required under RCRA.

Direction Distance

Elevation Site Database(s) **EPA ID Number**

E18 STARLIGHT DESIGNS RCRA NonGen / NLR 1000914948 NNE 510 W CLINCH **FINDS** TND003380730

1/8-1/4 KNOXVILLE, TN 37902

0.137 mi.

938 ft.

722 ft. Site 1 of 2 in cluster E

RCRA NonGen / NLR: Relative: Higher

Date form received by agency: 11/19/1980

STARLIGHT DESIGNS Facility name: Actual: Facility address: 510 W CLINCH

KNOXVILLE, TN 37902

EPA ID: TND003380730

Mailing address: W CLINCH

KNOXVILLE, TN 37902 STARLIGHT DESIGNS Contact:

Contact address: 510 W CLINCH

KNOXVILLE, TN 37902

Contact country: US

Contact telephone: (615) 555-1212 Contact email: Not reported

EPA Region: 04

Facility is not located on Indian land. Additional information is not known. Land type:

Classification: Non-Generator

Description: Handler: Non-Generators do not presently generate hazardous waste

Handler Activities Summary:

U.S. importer of hazardous waste: No Mixed waste (haz. and radioactive): No Recycler of hazardous waste: No Transporter of hazardous waste: No Treater, storer or disposer of HW: No Underground injection activity: No On-site burner exemption: Nο Furnace exemption: No Used oil fuel burner: No Used oil processor: No User oil refiner: No Used oil fuel marketer to burner: No Used oil Specification marketer: No Used oil transfer facility: No Used oil transporter: No

Violation Status: No violations found

Evaluation Action Summary:

Evaluation date: 07/05/1985

COMPLIANCE EVALUATION INSPECTION ON-SITE Evaluation:

Area of violation: Not reported Date achieved compliance: Not reported Evaluation lead agency: State

FINDS:

Registry ID: 110004957565

Environmental Interest/Information System

RCRAInfo is a national information system that supports the Resource Conservation and Recovery Act (RCRA) program through the tracking of events and activities related to facilities that generate, transport,

EDR ID Number

Direction Distance

Elevation Site Database(s) EPA ID Number

STARLIGHT DESIGNS (Continued)

1000914948

EDR ID Number

and treat, store, or dispose of hazardous waste. RCRAInfo allows RCRA program staff to track the notification, permit, compliance, and corrective action activities required under RCRA.

E19 QUICKWAY PRINTING CENTER RCRA NonGen / NLR 1000916980
NNE 507 CLINCH AVENUE FINDS TND061006292

1/8-1/4 KNOXVILLE, TN 37902

0.139 mi.

733 ft. Site 2 of 2 in cluster E

Relative: RCRA NonGen / NLR:

Higher Date form received by agency: 11/19/1980

Facility name: QUICKWAY PRINTING CENTER

Actual: Facility address: 507 CLINCH AVENUE

938 ft. SON CLINCH AVENUE SON CLINCH AVENUE KNOXVILLE, TN 37902

EPA ID: TND061006292

Mailing address: CLINCH AVE

KNOXVILLE, TN 37902

Contact: QUICKWAY PRINTING
Contact address: 507 CLINCH AVENUE

KNOXVILLE, TN 37902

Contact country: US

Contact telephone: (615) 555-1212 Contact email: Not reported

EPA Region: 04

Land type: Facility is not located on Indian land. Additional information is not known.

Classification: Non-Generator

Description: Handler: Non-Generators do not presently generate hazardous waste

Handler Activities Summary:

U.S. importer of hazardous waste: No Mixed waste (haz. and radioactive): No Recycler of hazardous waste: No Transporter of hazardous waste: No Treater, storer or disposer of HW: No Underground injection activity: No On-site burner exemption: No Furnace exemption: No Used oil fuel burner: No Used oil processor: No User oil refiner: No Used oil fuel marketer to burner: No Used oil Specification marketer: No Used oil transfer facility: No Used oil transporter: No

Violation Status: No violations found

Evaluation Action Summary:

Evaluation date: 05/20/1985

Evaluation: COMPLIANCE EVALUATION INSPECTION ON-SITE

Area of violation:
Date achieved compliance:
Evaluation lead agency:

Not reported
Not reported
State

FINDS:

Direction Distance

EDR ID Number Elevation Site Database(s) **EPA ID Number**

QUICKWAY PRINTING CENTER (Continued)

1000916980

Registry ID: 110004970719

Environmental Interest/Information System

RCRAInfo is a national information system that supports the Resource Conservation and Recovery Act (RCRA) program through the tracking of events and activities related to facilities that generate, transport, and treat, store, or dispose of hazardous waste. RCRAInfo allows RCRA program staff to track the notification, permit, compliance, and corrective action activities required under RCRA.

20 **CENTRAL VETERINARY HOSPITAL** RCRA NonGen / NLR 1000918288 **FINDS** TND079014718

1004 W MAIN ST KNOXVILLE, TN 37902

1/8-1/4 0.139 mi. 735 ft.

SW

RCRA NonGen / NLR: Relative:

Date form received by agency: 11/19/1980 Lower

CENTRAL VETERINARY HOSPITAL Facility name:

Actual: Facility address: 1004 W MAIN ST 855 ft. KNOXVILLE, TN 37902

EPA ID: TND079014718

Mailing address: W MAIN ST

KNOXVILLE, TN 37902

CENTRAL VETERINARY Contact:

Contact address: 1004 W MAIN ST

KNOXVILLE, TN 37902

Contact country: US

Contact telephone: (615) 555-1212 Contact email: Not reported

EPA Region: 04

Classification: Non-Generator

Description: Handler: Non-Generators do not presently generate hazardous waste

Handler Activities Summary:

U.S. importer of hazardous waste: No Mixed waste (haz. and radioactive): No Recycler of hazardous waste: Nο Transporter of hazardous waste: No Treater, storer or disposer of HW: No Underground injection activity: No On-site burner exemption: No Furnace exemption: No Used oil fuel burner: No Used oil processor: No User oil refiner: No Used oil fuel marketer to burner: No Used oil Specification marketer: No Used oil transfer facility: No Used oil transporter: No

Violation Status: No violations found

FINDS:

Registry ID: 110004978098

Direction Distance

EDR ID Number Elevation Site Database(s) **EPA ID Number**

CENTRAL VETERINARY HOSPITAL (Continued)

1000918288

Environmental Interest/Information System

RCRAInfo is a national information system that supports the Resource Conservation and Recovery Act (RCRA) program through the tracking of events and activities related to facilities that generate, transport, and treat, store, or dispose of hazardous waste. RCRAInfo allows RCRA program staff to track the notification, permit, compliance, and corrective action activities required under RCRA.

KNOXVILLE & HOLSTON RIVER RAILROAD 21 NW

RCRA NonGen / NLR 1006811541 TNR000008219 **FINDS**

401 HENLEY ST KNOXVILLE, TN 37902

1/8-1/4 0.149 mi. 786 ft.

RCRA NonGen / NLR: Relative:

Date form received by agency: 12/21/2006 Lower

> Facility name: KNOXVILLE & HOLSTON RIVER RAILROAD

Actual: Facility address: 401 HENLEY ST 906 ft.

SUITE 5

KNOXVILLE, TN 37902

EPA ID: TNR000008219 Mailing address: **HENLEY ST**

SUITE 5

KNOXVILLE, TN 37902

ED SHOUSE Contact: Contact address: **HENLEY ST SUITE 5** KNOXVILLE, TN 37902

Contact country: US

(865) 525-9400 Contact telephone: Contact email: Not reported EPA Region: 04

Land type: Private Classification: Non-Generator

Description: Handler: Non-Generators do not presently generate hazardous waste

Owner/Operator Summary:

Owner/Op end date:

GULF & OHIO RAILWAYS HOLDING CO INC Owner/operator name:

Owner/operator address: HENLEY ST SUITE 5 KNOXVILLE, TN 37902

Owner/operator country: US

Owner/operator telephone: (865) 525-9400 Legal status: Private

Owner/Operator Type: Operator Owner/Op start date: 08/01/1998

Not reported **GULF & OHIO RAILWAYS HOLDING CO INC** Owner/operator name:

Not reported

Owner/operator address: HENLEY ST SUITE 5 KNOXVILLE, TN 37902

Owner/operator country: US

Owner/operator telephone: (865) 525-9400 Legal status: Private Owner/Operator Type: Owner Owner/Op start date: 08/01/1998 Owner/Op end date:

Distance Elevation

Site Database(s) EPA ID Number

KNOXVILLE & HOLSTON RIVER RAILROAD (Continued)

1006811541

EDR ID Number

Handler Activities Summary:

U.S. importer of hazardous waste: No Mixed waste (haz. and radioactive): No Recycler of hazardous waste: No Transporter of hazardous waste: Yes Treater, storer or disposer of HW: No Underground injection activity: No On-site burner exemption: No Furnace exemption: No Used oil fuel burner: No Used oil processor: No User oil refiner: Nο Used oil fuel marketer to burner: No Used oil Specification marketer: No Used oil transfer facility: No Used oil transporter: No

Historical Generators:

Date form received by agency: 03/03/2003

Site name: KNOXVILLE & HOLSTON RIVER RAILROAD

Classification: Large Quantity Generator

Violation Status: No violations found

Evaluation Action Summary:

Evaluation date: 07/29/2005

Evaluation: COMPLIANCE EVALUATION INSPECTION ON-SITE

Area of violation: Not reported Date achieved compliance: Not reported

Evaluation lead agency: EPA-Initiated Oversight/Observation/Training Actions

Evaluation date: 07/29/2005

Evaluation: COMPLIANCE EVALUATION INSPECTION ON-SITE

Area of violation:

Date achieved compliance:

Evaluation lead agency:

Not reported

Not reported

State

FINDS:

Registry ID: 110014438938

Environmental Interest/Information System

RCRAInfo is a national information system that supports the Resource Conservation and Recovery Act (RCRA) program through the tracking of events and activities related to facilities that generate, transport, and treat, store, or dispose of hazardous waste. RCRAInfo allows RCRA program staff to track the notification, permit, compliance, and corrective action activities required under RCRA.

Direction Distance

Elevation Site Database(s) **EPA ID Number**

F22 **EVANS BUILDING** UST U004162572 North **524 UNION AVENUE** N/A

1/8-1/4 KNOXVILLE, TN 37902 0.168 mi.

889 ft. Site 1 of 2 in cluster F

Relative: Higher

UST:

Facility ID: 470177 Facility Description: Not Listed Actual: Owner ID: 300050

941 ft. Owner Name: TENNESSEE VALLEY AUTHORITY

Owner Address: 1101 MARKET STREET

BR BE C Owner Address 2:

CHATTANOOGA, TN 37402 Owner City, St, Zip:

Federal Government Owner Description:

Tank Number: Tank ID: 1166 Tank Other Material: Not reported RSN Red Tagged: Not reported Fac Red Tagged: Not reported Not reported

Replacement: Compartment ID: 1172 Compartment Letter: Α

Compartment Status: Permanently Out of Use

Compartment Capacity:

Small Delivery: Not reported Tank RD: NotListed Substance Description: Diesel Date Installed: 07/08/1986 Date Last Used: 08/31/1993 Date Closed: Not reported Regulated: Owner Uncertain

Tank Material Desc: Asphalt Coated or Bare Steel

Tank Mod Desc: Tank Emergency: Not reported

Tank No Fee:

Overfill Type: Not reported

Overfill Device Installed: Spill Device Installed:

Date Removed From Ground: 1993-07-30 00:00:00

Pipe Material Desc: Other Pipe Other Material: Not reported Pipe RD: NotListed Pipe Repaired: Ν

Flex Piping Type: Not reported Year Flex Piping Installed: Not reported

Tank Number: 2 Tank ID: 1167

Tank Other Material: Not reported Not reported RSN Red Tagged: Fac Red Tagged: Not reported Not reported Replacement: Compartment ID: 1173 Compartment Letter:

Compartment Status: Permanently Out of Use

Compartment Capacity: 5000 **EDR ID Number**

Direction Distance Elevation

nce EDR ID Number tition Site Database(s) EPA ID Number

EVANS BUILDING (Continued)

U004162572

Small Delivery:

Tank RD:

Substance Description:

Date Installed:

Date Last Used:

Date Closed:

Regulated:

Tank Material Desc:

Not reported

Not reported

Owner Uncertain

Unknown

Tank Material Desc: Unknown
Tank Mod Desc: None
Tank Emergency: Not reported

Tank No Fee: Y

Overfill Type: Not reported

Overfill Device Installed: N
Spill Device Installed: N

Date Removed From Ground:
Pipe Material Desc:
Unknown
Pipe Other Material:
Pipe RD:
NotListed
Pipe Repaired:
Not reported
NotListed

Flex Piping Type: Not reported Year Flex Piping Installed: Not reported

Tank Number: 3
Tank ID: 1168

Tank Other Material:

RSN Red Tagged:

Fac Red Tagged:

Replacement:

Compartment ID:

Not reported

Not reported

Not reported

Not reported

Not reported

A

Compartment Status: Permanently Out of Use

Compartment Capacity: 5000

Small Delivery: Not reported

Tank RD: NotListed

Substance Description: Gasoline

Date Installed: 07/08/1971

Date Last Used: 01/12/1981

Date Closed: Not reported

Regulated: Owner Uncertain

Tank Material Desc: Unknown
Tank Mod Desc: None
Tank Emergency: Not reported

Tank No Fee: Y

Overfill Type: Not reported

Overfill Device Installed: N Spill Device Installed: N

Date Removed From Ground:
Pipe Material Desc:
Unknown
Pipe Other Material:
Pipe RD:
Not reported
NotListed
NotListed
N

Flex Piping Type: Not reported Year Flex Piping Installed: Not reported

Direction Distance

Elevation Site Database(s) EPA ID Number

F23 EVANS BUILDING HIST UST U003608575
North 524 UNION AVENUE N/A

1/8-1/4 KNOXVILLE, TN 37902 0.168 mi.

889 ft. Site 2 of 2 in cluster F

Relative: Higher HIST UST:
Facility ID: 0-470177
Facility Description: Not Listed
Owner ID: 14290

Actual: Owner ID: 14290 941 ft. Owner Name: Tennessee Valley Authority

Owner Address: Attn: Aaron Nix 1101 Market St., EB3G-C

Owner City,St,Zip: Chattanooga, TN 37401
Owner Telephone: (423) 751-7175
Owner Description: Federal Government

Tank ID:

Tank Status: Permanently Out of Use

Tank Capacity: 5000 Tank Contents: Gasoline Tank Material: Unknown Tank 2ndary Trait: None Tank Manual Gauge: False Tank Tightness: False Tank Inventory Control: False Tank ATG: False Tank Vapor Monitor: False Tank Groundwater Monitor: False Tank Double Walled: False Tank 2nd Contained: False Tank SIR: False Overfill Installed: False Spill Installed: False Cathodic Protection: False Date Installed: 07/08/1971 Tank Leak Detection Listed: True Pipe Material: Unknown Pipe Other Material: None Not Listed Pipe Type: Pipe Auto Line Leak Detect.: False Pipe Leak Detection Listed: False Pipe Vapor Monitor: False Pipe Groundwater Monitor: False Pipe Dbl Walled: Not reported Pipe 2nd Contained: False Pipe SIR: False

Tank ID:

Pipe Leak Detection Listed:

Tank Status: Permanently Out of Use

True

Tank Capacity: 5000 Tank Contents: Gasoline Tank Material: Unknown Tank 2ndary Trait: None Tank Manual Gauge: False Tank Tightness: False Tank Inventory Control: False Tank ATG: False

EDR ID Number

Direction Distance

EDR ID Number Elevation Site Database(s) **EPA ID Number**

EVANS BUILDING (Continued)

U003608575

Tank Vapor Monitor: False Tank Groundwater Monitor: False Tank Double Walled: False Tank 2nd Contained: False Tank SIR: False Overfill Installed: False Spill Installed: False Cathodic Protection: False Date Installed: 07/08/1971 Tank Leak Detection Listed: True Pipe Material: Unknown Pipe Other Material: None Pipe Type: Not Listed Pipe Auto Line Leak Detect .: False Pipe Leak Detection Listed: False Pipe Vapor Monitor: False Pipe Groundwater Monitor: False Pipe Dbl Walled: Not reported Pipe 2nd Contained: False Pipe SIR: False Pipe Leak Detection Listed: True

Tank ID:

Permanently Out of Use Tank Status:

Tank Capacity: 285 Tank Contents: Diesel

Tank Material: Asphalt Coated or Bare Steel

True

Tank 2ndary Trait: None Tank Manual Gauge: False Tank Tightness: False Tank Inventory Control: False Tank ATG: False Tank Vapor Monitor: False Tank Groundwater Monitor: False Tank Double Walled: False Tank 2nd Contained: False Tank SIR: False Overfill Installed: False Spill Installed: False Cathodic Protection: False Date Installed: 07/08/1986 Tank Leak Detection Listed: True Pipe Material: Other Pipe Other Material: None Pipe Type: Not Listed Pipe Auto Line Leak Detect.: False Pipe Leak Detection Listed: False Pipe Vapor Monitor: False Pipe Groundwater Monitor: False Pipe Dbl Walled: Not reported Pipe 2nd Contained: False Pipe SIR: False

Pipe Leak Detection Listed:

Direction Distance

Elevation Site Database(s) EPA ID Number

24 KNOXVILLE GASLIGHT CO EDR MGP 1008408781
SSE FRONT STREET N/A

SSE FRONT STREET
1/8-1/4 KNOXVILLE, TN 37902

0.195 mi. 1032 ft.

Relative: Manufactured Gas Plants:

Lower No additional information available

Actual: 845 ft.

G25 PRYOR BROWN GARAGE HIST UST U003610837

G25 PRYOR BROWN GARAGE
NE 314 CHURCH AVENUE SOUTHWEST

1/8-1/4 KNOXVILLE, TN 37902

0.197 mi.

1041 ft. Site 1 of 4 in cluster G

Relative: Higher HIST UST:
Facility ID: 2-470534
Facility Description: Commercial

Actual: Owner ID: 10898 934 ft. Owner Name: B O K F

Owner Name: B.O.K. BUILDING-PARTNER LTD.

Owner Address: 5500 Lomas Road
Owner City,St,Zip: Knoxville, TN 37909
Owner Telephone: (423) 584-3967
Owner Description: Not Listed

Tank ID: 2

Tank Status: Permanently Out of Use

Tank Capacity: 1000 Tank Contents: Gasoline Tank Material: Unknown Tank 2ndary Trait: None Tank Manual Gauge: False Tank Tightness: False Tank Inventory Control: False Tank ATG: False Tank Vapor Monitor: False Tank Groundwater Monitor: False Tank Double Walled: False Tank 2nd Contained: False Tank SIR: False Overfill Installed: False Spill Installed: False Cathodic Protection: False Date Installed: 05/13/1951 Tank Leak Detection Listed: True

Pipe Material: Galvanized Steel

Pipe Other Material: None Pipe Type: Not Listed Pipe Auto Line Leak Detect.: False Pipe Leak Detection Listed: False Pipe Vapor Monitor: False Pipe Groundwater Monitor: False Pipe Dbl Walled: Not reported Pipe 2nd Contained: False Pipe SIR: False Pipe Leak Detection Listed: True

EDR ID Number

N/A

Direction Distance

EDR ID Number Elevation Site Database(s) **EPA ID Number**

PRYOR BROWN GARAGE (Continued)

U003610837

Tank ID:

Tank Status: **Permanently Out of Use**

Tank Capacity: 1000 Tank Contents: Gasoline Tank Material: Unknown Tank 2ndary Trait: None Tank Manual Gauge: False Tank Tightness: False Tank Inventory Control: False Tank ATG: False Tank Vapor Monitor: False Tank Groundwater Monitor: False Tank Double Walled: False Tank 2nd Contained: False Tank SIR: False Overfill Installed: False Spill Installed: False Cathodic Protection: False Date Installed: 05/13/1951

Pipe Material: Galvanized Steel

True

Tank Leak Detection Listed:

Pipe Other Material: None Not Listed Pipe Type: Pipe Auto Line Leak Detect.: False Pipe Leak Detection Listed: False Pipe Vapor Monitor: False Pipe Groundwater Monitor: False Pipe Dbl Walled: Not reported Pipe 2nd Contained: False Pipe SIR: False

Pipe Leak Detection Listed: True

G26 **PRYOR BROWN GARAGE**

NE **314 CHURCH AVENUE SOUTHWEST**

1/8-1/4 KNOXVILLE, TN 37902

0.197 mi.

Site 2 of 4 in cluster G 1041 ft.

Relative: Higher

LUST:

Actual: 934 ft.

STATE Region: Facility Id: 2470534 **Current Status:** 8 Case Closed Product Released: Not reported Discovery Date: 10/23/1992 How Discovered: 3 On-site Impact Cause: 7 Unknown

JAF Case Manager: Case Description: Not reported Section: TECH Priority: Not reported

Owner ID:

B.O.K. BUILDING-PART Company Name: Owner Address: 5500 LOMAS ROAD

KNOXVILLE Owner City: Owner State: ΤN 37909 Owner Zip Code:

(615) 584-3967 Owner Telephone: Owner Address 2: Not reported

LUST

UST

U004165215

N/A

Direction Distance

Elevation Site Database(s) EPA ID Number

PRYOR BROWN GARAGE (Continued)

U004165215

EDR ID Number

fadd2: Not reported

Site Number: 1

Contact: Not reported Cac Contact: Not reported Contact Title: Not reported

Consultant Address 1: 2501 Byington-Beaver Ridge Road

Consultant Address 2: Not reported Contact City: Knoxville Contact State: TN

Contact Phone: 615-691-9282
Contact zip: 37931
Contact cac: CAC

UST:

Facility ID: 2470534
Facility Description: Commercial
Owner ID: 302055

Owner Name: B.O.K. BUILDING PARTNER LTD.

Owner Address: 5500 LOMAS ROAD

Owner Address 2: Not reported

Owner City,St,Zip: KNOXVILLE, TN 37909

Owner Description: Not Listed

Tank Number: 1
Tank ID: 12075
Tank Other Material: Not reported
RSN Red Tagged: Not reported
Fac Red Tagged: Not reported
Replacement: Not reported
Compartment ID: 12219
Compartment Letter: A

Compartment Status: Permanently Out of Use

Compartment Capacity: 1000

Small Delivery: Not reported Tank RD: NotListed Gasoline Substance Description: Date Installed: 05/13/1951 Date Last Used: 09/19/1989 Date Closed: Not reported Regulated: Regulated Tank Material Desc: Unknown Tank Mod Desc: None Tank Emergency: Not reported

Tank No Fee:

Overfill Type: Not reported

Overfill Device Installed: N
Spill Device Installed: N

Date Removed From Ground: 1989-09-21 00:00:00
Pipe Material Desc: Galvanized Steel
Pipe Other Material: Not reported
Pipe RD: NotListed
Pipe Repaired: N

Flex Piping Type: Not reported Year Flex Piping Installed: Not reported

Tank Number: 2

Direction Distance

EDR ID Number Elevation Site Database(s) **EPA ID Number**

PRYOR BROWN GARAGE (Continued)

U004165215

Tank ID: 12076 Tank Other Material: Not reported RSN Red Tagged: Not reported Fac Red Tagged: Not reported Replacement: Not reported Compartment ID: 12220 Compartment Letter:

Compartment Status: Permanently Out of Use

Compartment Capacity: 1000 Small Delivery: Not reported Tank RD: NotListed Substance Description: Gasoline Date Installed: 05/13/1951 Date Last Used: 07/31/1978 Date Closed: Not reported Regulated: Regulated Tank Material Desc: Unknown Tank Mod Desc: None Tank Emergency: Not reported

Tank No Fee:

Overfill Type: Not reported Overfill Device Installed: Ν

Spill Device Installed: Ν

1995-02-24 00:00:00 Date Removed From Ground: Pipe Material Desc: Galvanized Steel Pipe Other Material: Not reported Pipe RD: NotListed Pipe Repaired:

Flex Piping Type: Not reported Year Flex Piping Installed: Not reported

H27 L & L MFG JEWELERS RCRA NonGen / NLR 1000916246 TND045480027 NNE **424 UNION AVENUE FINDS**

1/8-1/4 0.198 mi.

1044 ft. Site 1 of 2 in cluster H

KNOXVILLE, TN 37902

RCRA NonGen / NLR: Relative:

Date form received by agency: 11/19/1980 Higher Facility name: L & L MFG JEWELERS

Actual: Facility address: **424 UNION AVENUE** 940 ft. KNOXVILLE, TN 37902 EPA ID: TND045480027

Mailing address: UNION AVE

KNOXVILLE, TN 37902

Contact: L&L MFG Contact address:

424 UNION AVENUE KNOXVILLE, TN 37902

Contact country: US

Contact telephone: (615) 555-1212 Contact email: Not reported

EPA Region: 04

Land type: Facility is not located on Indian land. Additional information is not known.

Classification: Non-Generator

Description: Handler: Non-Generators do not presently generate hazardous waste

Handler Activities Summary:

Direction Distance

EDR ID Number Elevation Site Database(s) **EPA ID Number**

L & L MFG JEWELERS (Continued)

1000916246

U.S. importer of hazardous waste: No Mixed waste (haz. and radioactive): No Recycler of hazardous waste: No Transporter of hazardous waste: No Treater, storer or disposer of HW: No Underground injection activity: No On-site burner exemption: No Furnace exemption: Nο Used oil fuel burner: No Used oil processor: No User oil refiner: No Used oil fuel marketer to burner: No Used oil Specification marketer: No Used oil transfer facility: No Used oil transporter: No

Violation Status: No violations found

Evaluation Action Summary:

03/06/1985 Evaluation date:

Evaluation: COMPLIANCE EVALUATION INSPECTION ON-SITE

Area of violation: Not reported Date achieved compliance: Not reported Evaluation lead agency: State

FINDS:

Registry ID: 110004966555

Environmental Interest/Information System

RCRAInfo is a national information system that supports the Resource Conservation and Recovery Act (RCRA) program through the tracking of events and activities related to facilities that generate, transport, and treat, store, or dispose of hazardous waste. RCRAInfo allows RCRA program staff to track the notification, permit, compliance, and

corrective action activities required under RCRA.

H28 **DIFTLERS JEWELERS** RCRA NonGen / NLR 1000915914 429 N S01T63 TND034692541

NNE 1/8-1/4 KNOXVILLE, TN 37902

0.199 mi.

1050 ft. Site 2 of 2 in cluster H

RCRA NonGen / NLR: Relative: Date form received by agency: 11/19/1980 Higher

DIFTLERS JEWELERS Facility name:

Actual: Facility address: 429 N S01T63 941 ft.

KNOXVILLE, TN 37902 EPA ID: TND034692541

Mailing address: MARKET ST

KNOXVILLE, TN 37902 **DIFTLERS JEWELERS** Contact:

Contact address: 429 N S01T63

KNOXVILLE, TN 37902

Contact country: US

(615) 555-1212 Contact telephone: Contact email: Not reported

Direction Distance

EDR ID Number Elevation Site Database(s) **EPA ID Number**

DIFTLERS JEWELERS (Continued)

1000915914

EPA Region: 04

Classification: Non-Generator

Description: Handler: Non-Generators do not presently generate hazardous waste

Handler Activities Summary:

U.S. importer of hazardous waste: No Mixed waste (haz. and radioactive): No Recycler of hazardous waste: No Transporter of hazardous waste: No Treater, storer or disposer of HW: No Underground injection activity: No On-site burner exemption: Nο Furnace exemption: No Used oil fuel burner: No Used oil processor: No User oil refiner: No Used oil fuel marketer to burner: No Used oil Specification marketer: No Used oil transfer facility: No Used oil transporter: No

Violation Status: No violations found

INSTANT PRTG COPY SV KNOX INC 29

RCRA NonGen / NLR 1000916771 **FINDS** TND057050510

ENE 801 S GAY ST

1/8-1/4 0.205 mi. 1085 ft.

KNOXVILLE, TN 37902

RCRA NonGen / NLR: Relative:

Date form received by agency: 11/19/1980 Lower

Facility name: INSTANT PRTG COPY SV KNOX INC

Actual: Facility address: 914 ft.

801 S GAY ST KNOXVILLE, TN 37902

TND057050510 EPA ID:

Mailing address: S GAY ST

KNOXVILLE, TN 37902

Contact: **INSTANT PRTG**

Contact address: 801 S GAY ST

KNOXVILLE, TN 37902

Contact country: US

Contact telephone: (615) 555-1212 Contact email: Not reported

EPA Region: 04

Land type: Facility is not located on Indian land. Additional information is not known.

Classification: Non-Generator

Description: Handler: Non-Generators do not presently generate hazardous waste

Handler Activities Summary:

U.S. importer of hazardous waste: No Mixed waste (haz. and radioactive): No Recycler of hazardous waste: No Transporter of hazardous waste: Nο Treater, storer or disposer of HW: No Underground injection activity: No On-site burner exemption: No Furnace exemption: No Used oil fuel burner: No

Direction Distance

EDR ID Number Elevation Site Database(s) **EPA ID Number**

INSTANT PRTG COPY SV KNOX INC (Continued)

1000916771

1000914960

TND003381050

Used oil processor: No User oil refiner: No Used oil fuel marketer to burner: No Used oil Specification marketer: No Used oil transfer facility: No Used oil transporter: No

Violation Status: No violations found

Evaluation Action Summary:

Evaluation date: 01/31/1985

Evaluation: COMPLIANCE EVALUATION INSPECTION ON-SITE

Area of violation: Not reported Date achieved compliance: Not reported Evaluation lead agency: State

FINDS:

Registry ID: 110004969464

Environmental Interest/Information System

RCRAInfo is a national information system that supports the Resource Conservation and Recovery Act (RCRA) program through the tracking of events and activities related to facilities that generate, transport, and treat, store, or dispose of hazardous waste. RCRAInfo allows RCRA program staff to track the notification, permit, compliance, and

corrective action activities required under RCRA.

30 **SAVAGE W J CO INC** West 912-16 W CLINCH AVE KNOXVILLE, TN 37901

1/8-1/4 0.205 mi. 1085 ft.

RCRA NonGen / NLR: Relative:

Lower Date form received by agency: 11/19/1980

Facility name: SAVAGE W J CO INC Actual: 912-16 W CLINCH AVE Facility address: 876 ft. KNOXVILLE, TN 37901

EPA ID: TND003381050 Mailing address: W CLINCH AVE KNOXVILLE, TN 37901

Contact: SAVAGE W J CO INC Contact address: 912-16 W CLINCH AVE

KNOXVILLE, TN 37901

Contact country: US

Contact telephone: (615) 555-1212 Contact email: Not reported

EPA Region: 04

Classification:

Description: Handler: Non-Generators do not presently generate hazardous waste

Handler Activities Summary:

U.S. importer of hazardous waste: No Mixed waste (haz. and radioactive): No Recycler of hazardous waste: Nο RCRA NonGen / NLR

FINDS

Direction Distance

EDR ID Number Elevation Site Database(s) **EPA ID Number**

SAVAGE W J CO INC (Continued)

1000914960

Transporter of hazardous waste: No Treater, storer or disposer of HW: No Underground injection activity: No On-site burner exemption: No Furnace exemption: No Used oil fuel burner: No Used oil processor: No User oil refiner: No Used oil fuel marketer to burner: No Used oil Specification marketer: No Used oil transfer facility: No Used oil transporter: No

Violation Status: No violations found

FINDS:

Registry ID: 110004957707

Environmental Interest/Information System

RCRAInfo is a national information system that supports the Resource Conservation and Recovery Act (RCRA) program through the tracking of events and activities related to facilities that generate, transport, and treat, store, or dispose of hazardous waste. RCRAInfo allows RCRA program staff to track the notification, permit, compliance, and corrective action activities required under RCRA.

I31 TRAILWAYS INC East **315 MAIN ST.** 1/8-1/4 KNOXVILLE, TN 37920

0.206 mi.

1090 ft. Site 1 of 4 in cluster I

Relative: Higher

Actual:

HIST UST:

Facility ID: 2-470687 Facility Description: Not Listed Owner ID: 9306

922 ft.

TRAILWAYS INC Owner Name: Owner Address: 13760 Noel Road Owner City,St,Zip: Dallas, TX 75240 Owner Telephone: (214) 655-7810 Owner Description: Private

Tank ID:

Tank Status: **Permanently Out of Use**

Tank Capacity: 10000 Tank Contents: Diesel

Tank Material: Asphalt Coated or Bare Steel

Tank 2ndary Trait: None Tank Manual Gauge: False Tank Tightness: False Tank Inventory Control: False False Tank ATG: Tank Vapor Monitor: False Tank Groundwater Monitor: False Tank Double Walled: False Tank 2nd Contained: False HIST UST U002099869

N/A

Direction
Distance

Elevation Site Database(s) EPA ID Number

TRAILWAYS INC (Continued)

U002099869

EDR ID Number

Tank SIR: False Overfill Installed: False Spill Installed: False Cathodic Protection: False Date Installed: 05/01/1972 Tank Leak Detection Listed: True Pipe Material: Unknown Pipe Other Material: None Not Listed Pipe Type: Pipe Auto Line Leak Detect.: False Pipe Leak Detection Listed: False Pipe Vapor Monitor: False Pipe Groundwater Monitor: False Pipe Dbl Walled: Not reported Pipe 2nd Contained: False Pipe SIR: False Pipe Leak Detection Listed: True

Tank ID: 3

Tank Status: Permanently Out of Use

Tank Capacity: 6000
Tank Contents: Diesel

Tank Material: Asphalt Coated or Bare Steel

Tank 2ndary Trait: None Tank Manual Gauge: False Tank Tightness: False Tank Inventory Control: False Tank ATG: False Tank Vapor Monitor: False Tank Groundwater Monitor: False Tank Double Walled: False Tank 2nd Contained: False Tank SIR: False Overfill Installed: False Spill Installed: False Cathodic Protection: False Date Installed: 05/01/1966 Tank Leak Detection Listed: True Pipe Material: Unknown Pipe Other Material: None Not Listed Pipe Type: Pipe Auto Line Leak Detect .: False Pipe Leak Detection Listed: False Pipe Vapor Monitor: False Pipe Groundwater Monitor: False Pipe Dbl Walled: Not reported Pipe 2nd Contained: False

Tank ID: 2

Pipe Leak Detection Listed:

Pipe SIR:

Tank Status: Permanently Out of Use

Tank Capacity: 1000
Tank Contents: Motor Oil

Tank Material: Asphalt Coated or Bare Steel

False

True

Direction Distance

Elevation Site Database(s) EPA ID Number

TRAILWAYS INC (Continued)

U002099869

EDR ID Number

Tank 2ndary Trait: None Tank Manual Gauge: False Tank Tightness: False Tank Inventory Control: False Tank ATG: False Tank Vapor Monitor: False Tank Groundwater Monitor: False Tank Double Walled: False Tank 2nd Contained: False Tank SIR: False Overfill Installed: False Spill Installed: False Cathodic Protection: False Date Installed: 05/01/1972 Tank Leak Detection Listed: True Pipe Material: Unknown Pipe Other Material: None Pipe Type: Not Listed Pipe Auto Line Leak Detect .: False Pipe Leak Detection Listed: False Pipe Vapor Monitor: False Pipe Groundwater Monitor: False Pipe Dbl Walled: Not reported Pipe 2nd Contained: False Pipe SIR: False Pipe Leak Detection Listed: True

 I32
 TRAILWAYS INC
 UST U004165310

 East 315 MAIN ST.
 N/A

1/8-1/4 KNOXVILLE, TN 37920

0.206 mi.

1090 ft. Site 2 of 4 in cluster I

Relative: UST:

 Higher
 Facility ID:
 2470687

 Facility Description:
 Not Listed

 Actual:
 Owner ID:
 301882

 922 ft.
 Owner Name:
 TRAIL WAY

Owner Name: TRAILWAYS, INC.
Owner Address: 13760 NOEL ROAD
Owner Address 2: Not reported
Owner City, St, Zip: DALLAS, TX 75240

Owner Description: Private

Tank Number: 1
Tank ID: 11127
Tank Other Material: Not reported
RSN Red Tagged: Not reported
Fac Red Tagged: Not reported
Replacement: Not reported
Compartment ID: 11260

Compartment Letter: A

Compartment Status: Permanently Out of Use

Compartment Capacity: 10000
Small Delivery: Not reported
Tank RD: NotListed
Substance Description: Diesel
Date Installed: 05/01/1972
Date Last Used: 08/30/1990

Direction Distance Elevation

ion Site Database(s) EPA ID Number

TRAILWAYS INC (Continued)

U004165310

EDR ID Number

Date Closed: Not reported Regulated: Owner Uncertain

Tank Material Desc: Asphalt Coated or Bare Steel

Tank Mod Desc: None
Tank Emergency: Not reported

Tank No Fee:

Overfill Type: Not reported

Overfill Device Installed: N Spill Device Installed: N

Date Removed From Ground: 1990-08-30 00:00:00

Pipe Material Desc:

Pipe Other Material:

Pipe RD:

Pipe Repaired:

NotListed

NotListed

Flex Piping Type: Not reported Year Flex Piping Installed: Not reported

Tank Number: 2
Tank ID: 11128
Tank Other Material: Not reported
RSN Red Tagged: Not reported
Fac Red Tagged: Not reported
Replacement: Not reported
Compartment ID: 11261
Compartment Letter: A

Compartment Status: Permanently Out of Use

Compartment Capacity: 1000

Small Delivery:

Tank RD:

Substance Description:

Date Installed:

Date Last Used:

Date Closed:

Regulated:

Not reported

Not or Oil

05/01/1972

08/30/1990

Not reported

Owner Uncertain

Tank Material Desc: Asphalt Coated or Bare Steel

Tank Mod Desc: None
Tank Emergency: Not reported
Tank No Fee: Y

Overfill Type: Not reported Overfill Device Installed: N

Spill Device Installed: N

Date Removed From Ground: 1990-08-30 00:00:00

Pipe Material Desc: Unknown
Pipe Other Material: Not reported
Pipe RD: NotListed

Pipe Repaired: N

Flex Piping Type: Not reported Year Flex Piping Installed: Not reported

Tank Number: 3
Tank ID: 11129
Tank Other Material: Not reported
RSN Red Tagged: Not reported
Fac Red Tagged: Not reported
Replacement: Not reported

Direction Distance

EDR ID Number Elevation Site Database(s) **EPA ID Number**

TRAILWAYS INC (Continued) U004165310

Compartment ID: 11262 Compartment Letter:

Compartment Status: Permanently Out of Use

Compartment Capacity: 6000 Small Delivery: Not reported Tank RD: NotListed Substance Description: Diesel Date Installed: 05/01/1966 Date Last Used: 08/30/1990 Date Closed: Not reported Regulated: Owner Uncertain

Tank Material Desc: Asphalt Coated or Bare Steel

Tank Mod Desc: None Tank Emergency: Not reported

Tank No Fee:

Overfill Type: Not reported

Overfill Device Installed: Ν Spill Device Installed: Ν

Date Removed From Ground: 1990-08-30 00:00:00

Pipe Material Desc: Unknown Pipe Other Material: Not reported Pipe RD: NotListed Pipe Repaired: Ν

Flex Piping Type: Not reported Year Flex Piping Installed: Not reported

G33 RCRA NonGen / NLR 1000919085 **MERCHANTS GROUP INC** TND990653024 ΝE **631 S GAY ST** FINDS

1/8-1/4 KNOXVILLE, TN 37902

0.218 mi.

1151 ft. Site 3 of 4 in cluster G

RCRA NonGen / NLR: Relative: Date form received by agency: 11/19/1980 Higher

MERCHANTS GROUP INC Facility name:

Actual: Facility address: 631 S GAY ST

939 ft. KNOXVILLE, TN 37902

EPA ID: TND990653024 S GAY ST

Mailing address: KNOXVILLE, TN 37902

Contact: MERCHANTS GROUP

Contact address: 631 S GAY ST KNOXVILLE, TN 37902

US Contact country:

(615) 555-1212 Contact telephone: Contact email: Not reported

EPA Region: 04

Land type: Facility is not located on Indian land. Additional information is not known.

Classification: Non-Generator

Description: Handler: Non-Generators do not presently generate hazardous waste

Handler Activities Summary:

U.S. importer of hazardous waste: No Mixed waste (haz. and radioactive): No Recycler of hazardous waste: No Transporter of hazardous waste: No Treater, storer or disposer of HW: No

Direction Distance

Elevation Site Database(s) EPA ID Number

MERCHANTS GROUP INC (Continued)

1000919085

EDR ID Number

Underground injection activity: No On-site burner exemption: No Furnace exemption: No Used oil fuel burner: No Used oil processor: No User oil refiner: No Used oil fuel marketer to burner: No Used oil Specification marketer: No Used oil transfer facility: No Used oil transporter: No

Violation Status: No violations found

Evaluation Action Summary:

Evaluation date: 03/27/1985

Evaluation: COMPLIANCE EVALUATION INSPECTION ON-SITE

Area of violation:

Date achieved compliance:

Evaluation lead agency:

Not reported

Not reported

State

FINDS:

Registry ID: 110005000346

Environmental Interest/Information System

RCRAInfo is a national information system that supports the Resource Conservation and Recovery Act (RCRA) program through the tracking of events and activities related to facilities that generate, transport, and treat, store, or dispose of hazardous waste. RCRAInfo allows RCRA program staff to track the notification, permit, compliance, and

corrective action activities required under RCRA.

I34 ANDREW JOHNSON BUILDING UST U003611091
East 912 SOUTH GAY ST. HIST UST N/A

1/8-1/4 0.220 mi.

1159 ft. Site 3 of 4 in cluster I

KNOXVILLE, TN 37902

Relative: Higher UST:

Facility ID: 2471152

Facility Description: Local Government

 Actual:
 Owner ID:
 302056

 921 ft.
 Owner Name:
 PUBLIC

Owner Name: PUBLIC BUILDING AUTHORITY

Owner Address: 610 RICHARDS ST.
Owner Address 2: Not reported

Owner City,St,Zip: KNOXVILLE, TN 37921
Owner Description: Local Government

Tank Number: 1
Tank ID: 15306
Tank Other Material: Not reported
RSN Red Tagged: Not reported

Fac Red Tagged: N

Replacement: Not reported Compartment ID: 15492 Compartment Letter: A

Compartment Status: Permanently Out of Use

Direction Distance Elevation

ation Site Database(s) EPA ID Number

ANDREW JOHNSON BUILDING (Continued)

U003611091

EDR ID Number

Compartment Capacity: 500

Small Delivery: Not reported

Tank RD: Deferred OtherMethod

Substance Description:

Date Installed:

Date Last Used:

Date Closed:

Regulated:

Diesel

06/04/1982

08/20/1998

Not reported

Regulated:

Regulated

Tank Material Desc: Asphalt Coated or Bare Steel

Tank Mod Desc: None
Tank Emergency: Not reported

Tank No Fee: Y

Overfill Type: Not reported

Overfill Device Installed: N Spill Device Installed: N

Date Removed From Ground: 1998-08-20 00:00:00
Pipe Material Desc: Galvanized Steel
Pipe Other Material: Not reported
Pipe RD: NotReq
Pipe Repaired: N

Flex Piping Type: Not reported Year Flex Piping Installed: Not reported

Tank Number: 2
Tank ID: 15307
Tank Other Material: Not reported RSN Red Tagged: Not reported

Fac Red Tagged: N
Replacement: N
Compartment ID: 15493
Compartment Letter: A

Compartment Status: Currently In Use

Compartment Capacity: 550
Small Delivery: N

Tank RD: OtherMethod
Substance Description: Diesel
Date Installed: 03/01/1999
Date Last Used: Not reported
Date Closed: Not reported
Regulated: Regulated

Tank Material Desc: Fiberglass Reinforced Plastic

Tank Mod Desc: None
Tank Emergency: N
Tank No Fee: Y

Overfill Type: Automatic Shut Off Device

Overfill Device Installed: Y
Spill Device Installed: Y

Date Removed From Ground:
Pipe Material Desc:
Pipe Other Material:
Pipe RD:
Pipe Repaired:
Not reported
NotReq
NotReq
N

Flex Piping Type:
Year Flex Piping Installed:
Not reported
Not reported

Direction Distance

EDR ID Number Elevation Site Database(s) **EPA ID Number**

ANDREW JOHNSON BUILDING (Continued)

U003611091

HIST UST:

Facility ID: 2-471152 Facility Description: Other Owner ID: 12004

Owner Name: Knox County Government c/o Public Building Auth.

Owner Address: 400 Main Street Suite M22 Knoxville, TN 37902 Owner City, St, Zip: (865) 215-2121 Owner Telephone: Owner Description: Local Government

Tank ID:

Tank Status: **Permanently Out of Use**

Tank Capacity: 500 Tank Contents: Diesel

Tank Material: Asphalt Coated or Bare Steel

None Tank 2ndary Trait: Tank Manual Gauge: False Tank Tightness: False Tank Inventory Control: False Tank ATG: False Tank Vapor Monitor: False Tank Groundwater Monitor: False Tank Double Walled: False Tank 2nd Contained: False Tank SIR: False Overfill Installed: False Spill Installed: False Cathodic Protection: False 06/04/1982 Date Installed: Tank Leak Detection Listed: False

Galvanized Steel Pipe Material:

Pipe Other Material: None Pipe Type: Safe Suction Pipe Auto Line Leak Detect.: False Pipe Leak Detection Listed: False Pipe Vapor Monitor: False Pipe Groundwater Monitor: False Pipe Dbl Walled: Not reported Pipe 2nd Contained: False False

Pipe SIR: Pipe Leak Detection Listed: False

Tank ID:

Tank Status: Currently In Use

550 Tank Capacity: Tank Contents: Diesel

Composite (Steel w/ FRP) Tank Material:

Tank 2ndary Trait: None Tank Manual Gauge: True Tank Tightness: True Tank Inventory Control: False Tank ATG: False Tank Vapor Monitor: False Tank Groundwater Monitor: False Tank Double Walled: False Tank 2nd Contained: False

Direction Distance

Distance Elevation Site EDR ID Number

EDR ID Number

EPA ID Number

ANDREW JOHNSON BUILDING (Continued)

U003611091

LUST S107460438

N/A

Tank SIR: False
Overfill Installed: True
Spill Installed: True
Cathodic Protection: True
Date Installed: 03/01/1999
Tank Leak Detection Listed: False

Flexible Plastic Pipe Material: Pipe Other Material: Double-Walled Pipe Type: U.S. Suction Pipe Auto Line Leak Detect.: False Pipe Leak Detection Listed: False Pipe Vapor Monitor: False Pipe Groundwater Monitor: False Pipe Dbl Walled: Not reported Pipe 2nd Contained: False Pipe SIR: False Pipe Leak Detection Listed: False

135 ANDREW JOHNSON OFFICES

East 912 S GAY STREET 1/8-1/4 KNOXVILLE, TN 37902

0.220 mi.

1159 ft. Site 4 of 4 in cluster I

Relative: Higher

Region: STATE
Facility Id: 2471152

Actual: 921 ft.

Current Status: 8 Case Closed Product Released: Not reported Discovery Date: 11/12/1998 How Discovered: Not reported Cause: Not reported Case Manager: Ravendra Awasthi Case Description: Not reported Section: FO Priority: Not reported

Owner ID:

Company Name: ANDREW JOHNSON OFFICES
Owner Address: 912 S GAY STREET SUITE L500

Owner City: Knoxville
Owner State: TN
Owner Zip Code: 37902
Owner Telephone: (423) 523-8389
Owner Address 2: Not reported
fadd2: Not reported

Site Number: 1

Not reported Contact: Not reported Cac Contact: Not reported Contact Title: Not reported Consultant Address 1: Consultant Address 2: Not reported Not reported Contact City: Not reported Contact State: Contact Phone: Not reported Contact zip: Not reported Contact cac: Not reported

Direction Distance

Elevation Site Database(s) **EPA ID Number**

G36 **JOAN ALLEN** LUST S107460480 N/A

NE 618 S. GAY STREET 1/8-1/4 KNOXVILLE, TN 0.223 mi.

1176 ft. Site 4 of 4 in cluster G

Relative: Higher

LUST:

Actual: 940 ft.

STATE Region: 2479003 Facility Id: Current Status: 8 Case Closed Product Released: Not reported Discovery Date: 08/28/1990 How Discovered: 1 At Closure 3 Human Error Cause:

Case Manager: Steve Wilson Case Description: Not reported Section:

Priority: Not reported

Owner ID:

Company Name: JOAN ALLEN

Owner Address: 618 S. GAY STREET

KNOXVILLE Owner City: Owner State: TN

Owner Zip Code: Not reported Owner Telephone: Not reported Owner Address 2: Not reported fadd2: Not reported

Site Number:

Contact: Not reported Cac Contact: Not reported Contact Title: Not reported Consultant Address 1: Not reported Not reported Consultant Address 2: Not reported Contact City: Contact State: Not reported Contact Phone: Not reported Not reported Contact zip: Contact cac: Not reported

J37 **BLOOD ALLIANCE INC**

North 22.4 N T06

1/8-1/4 KNOXVILLE, TN 37902

0.227 mi.

1199 ft. Site 1 of 5 in cluster J

RCRA NonGen / NLR: Relative:

Date form received by agency: 11/19/1980 Higher **BLOOD ALLIANCE INC** Facility name:

Actual: Facility address: 22.4 N T06

927 ft.

KNOXVILLE, TN 37902

EPA ID: TND071525547 Mailing address: WESTERN AVENUE KNOXVILLE, TN 37902

BLOOD ALLIANCE

Contact:

Contact address: 22.4 N T06

KNOXVILLE, TN 37902

Contact country:

(615) 555-1212 Contact telephone: Contact email: Not reported

EPA Region: 04 1000917713

TND071525547

RCRA NonGen / NLR

EDR ID Number

Direction Distance

EDR ID Number Elevation Site Database(s) **EPA ID Number**

BLOOD ALLIANCE INC (Continued)

1000917713

Classification: Non-Generator

Description: Handler: Non-Generators do not presently generate hazardous waste

Handler Activities Summary:

U.S. importer of hazardous waste: No Mixed waste (haz. and radioactive): No Recycler of hazardous waste: No Transporter of hazardous waste: No Treater, storer or disposer of HW: No Underground injection activity: No On-site burner exemption: No Furnace exemption: Nο Used oil fuel burner: No Used oil processor: No User oil refiner: No Used oil fuel marketer to burner: No Used oil Specification marketer: No Used oil transfer facility: No Used oil transporter: No

Violation Status: No violations found

J38 **MEDIC INC** RCRA NonGen / NLR 1000918366 **526 WESTERN AVE** TND079039574 North **FINDS**

1/8-1/4 KNOXVILLE, TN 37902 0.232 mi.

1224 ft. Site 2 of 5 in cluster J

RCRA NonGen / NLR: Relative:

Higher

Date form received by agency: 11/19/1980 Facility name: MEDIC INC

Actual: 929 ft.

Facility address: 526 WESTERN AVE

EPA ID: TND079039574

Mailing address: WESTERN AVE

KNOXVILLE, TN 37902

KNOXVILLE, TN 37902

Contact: MEDIC INC

Contact address: 526 WESTERN AVE

KNOXVILLE, TN 37902

Contact country: US

Contact telephone: (615) 555-1212 Contact email: Not reported

EPA Region: 04

Classification: Non-Generator

Description: Handler: Non-Generators do not presently generate hazardous waste

Handler Activities Summary:

U.S. importer of hazardous waste: No Mixed waste (haz. and radioactive): No Recycler of hazardous waste: No Transporter of hazardous waste: No Treater, storer or disposer of HW: No Underground injection activity: Nο On-site burner exemption: No Furnace exemption: No Used oil fuel burner: No Used oil processor: No User oil refiner: No

Direction Distance

EDR ID Number Elevation Site Database(s) **EPA ID Number**

MEDIC INC (Continued) 1000918366

Used oil fuel marketer to burner: No Used oil Specification marketer: No Used oil transfer facility: No Used oil transporter: No

Violation Status: No violations found

FINDS:

Registry ID: 110004978490

Environmental Interest/Information System

RCRAInfo is a national information system that supports the Resource Conservation and Recovery Act (RCRA) program through the tracking of events and activities related to facilities that generate, transport, and treat, store, or dispose of hazardous waste. RCRAInfo allows RCRA program staff to track the notification, permit, compliance, and

corrective action activities required under RCRA.

J39 **SERUM RESEARCH ASSOCIATES**

RCRA NonGen / NLR 1000918342 **FINDS** TND079034864

North **520 WESTERN AVE** KNOXVILLE, TN 37902 1/8-1/4

0.233 mi.

1229 ft. Site 3 of 5 in cluster J

Relative:

RCRA NonGen / NLR:

Date form received by agency: 11/19/1980 Higher

SERUM RESEARCH ASSOCIATES Facility name:

Actual: Facility address: 930 ft.

520 WESTERN AVE KNOXVILLE, TN 37902

EPA ID: TND079034864 Mailing address: WESTERN AVE

KNOXVILLE, TN 37902

SERUM RESEARCH Contact: Contact address: 520 WESTERN AVE

KNOXVILLE, TN 37902

Contact country: US

Contact telephone: (615) 555-1212 Contact email: Not reported

EPA Region: 04

Classification: Non-Generator

Description: Handler: Non-Generators do not presently generate hazardous waste

Handler Activities Summary:

U.S. importer of hazardous waste: No Mixed waste (haz. and radioactive): No Recycler of hazardous waste: No Transporter of hazardous waste: No Treater, storer or disposer of HW: No Underground injection activity: No On-site burner exemption: No Furnace exemption: Nο Used oil fuel burner: No Used oil processor: No User oil refiner: No Used oil fuel marketer to burner: No Used oil Specification marketer: No

Direction Distance

EDR ID Number Elevation Site Database(s) **EPA ID Number**

SERUM RESEARCH ASSOCIATES (Continued)

1000918342

1000917374

TND066707340

Used oil transfer facility: No Used oil transporter: No

Violation Status: No violations found

FINDS:

Registry ID: 110009447964

Environmental Interest/Information System

RCRAInfo is a national information system that supports the Resource Conservation and Recovery Act (RCRA) program through the tracking of events and activities related to facilities that generate, transport, and treat, store, or dispose of hazardous waste. RCRAInfo allows RCRA program staff to track the notification, permit, compliance, and

corrective action activities required under RCRA.

J40 PLASMA ALLIANCE, INC. RCRA NonGen / NLR North **520 WESTERN AVENUE**

1/8-1/4

0.233 mi. Site 4 of 5 in cluster J 1229 ft.

Relative:

RCRA NonGen / NLR:

KNOXVILLE, TN 37902

Date form received by agency: 11/19/1980 Higher

Facility name: PLASMA ALLIANCE, INC. Actual: Facility address: 520 WESTERN AVENUE 930 ft.

KNOXVILLE, TN 37902

TND066707340 EPA ID: Mailing address: WESTERN AVENUE

KNOXVILLE, TN 37902

Contact: PLASMA ALLIANCE Contact address: **520 WESTERN AVENUE**

KNOXVILLE, TN 37902

Contact country: US

Contact telephone: (615) 555-1212 Contact email: Not reported

EPA Region: 04

Classification: Non-Generator

Description: Handler: Non-Generators do not presently generate hazardous waste

Handler Activities Summary:

U.S. importer of hazardous waste: No Mixed waste (haz. and radioactive): No Recycler of hazardous waste: No Transporter of hazardous waste: No Treater, storer or disposer of HW: No Underground injection activity: No On-site burner exemption: No Furnace exemption: No Used oil fuel burner: No Used oil processor: Nο User oil refiner: No Used oil fuel marketer to burner: No Used oil Specification marketer: No Used oil transfer facility: No Used oil transporter: No

Direction Distance

EDR ID Number Elevation Site Database(s) **EPA ID Number**

PLASMA ALLIANCE, INC. (Continued)

1000917374

Violation Status: No violations found

J41 TVA LIBERTY BUILDING RCRA NonGen / NLR 1000462192 North **415 WALNUT ST FINDS** TN6640090019

1/8-1/4 KNOXVILLE, TN 37902

0.236 mi.

1244 ft. Site 5 of 5 in cluster J

RCRA NonGen / NLR: Relative:

Date form received by agency: 02/27/1995 Higher

Facility name: TVA LIBERTY BUILDING Facility address: 415 WALNUT ST

Actual: 935 ft. KNOXVILLE, TN 37902

> EPA ID: TN6640090019

Mailing address: WEST SUMMIT HILL DRIVE

KNOXVILLE, TN 37902

Contact: JOHN HOMA Contact address: 415 WALNUT ST

KNOXVILLE, TN 37902

Contact country: US

(615) 632-3564 Contact telephone: Contact email: Not reported

EPA Region:

Land type: Facility is not located on Indian land. Additional information is not known.

Classification: Non-Generator

Handler: Non-Generators do not presently generate hazardous waste Description:

Handler Activities Summary:

U.S. importer of hazardous waste: No Mixed waste (haz. and radioactive): No Recycler of hazardous waste: No Transporter of hazardous waste: No Treater, storer or disposer of HW: No Underground injection activity: No On-site burner exemption: No Furnace exemption: No Used oil fuel burner: No Used oil processor: No User oil refiner: No Used oil fuel marketer to burner: No Used oil Specification marketer: No Used oil transfer facility: No Used oil transporter: Nο

Violation Status: No violations found

Evaluation Action Summary:

Evaluation date: 08/25/1992

COMPLIANCE SCHEDULE EVALUATION Evaluation:

Not reported Area of violation: Date achieved compliance: Not reported Evaluation lead agency: State

Evaluation date: 07/29/1992

Evaluation: NON-FINANCIAL RECORD REVIEW

Area of violation: Not reported Date achieved compliance: Not reported Evaluation lead agency: State

Direction Distance

EDR ID Number Elevation Site Database(s) **EPA ID Number**

TVA LIBERTY BUILDING (Continued)

1000462192

FINDS:

Registry ID: 110004954103

Environmental Interest/Information System

RCRAInfo is a national information system that supports the Resource Conservation and Recovery Act (RCRA) program through the tracking of events and activities related to facilities that generate, transport, and treat, store, or dispose of hazardous waste. RCRAInfo allows RCRA program staff to track the notification, permit, compliance, and corrective action activities required under RCRA.

42 SPRAGUE ELECTRIC COMPANY NNE

CERC-NFRAP 1000146313 . N 0.1 Y H03 Y Y RCRA NonGen / NLR TND074917287

1/4-1/2 CLINTON, TN 37716

0.254 mi. 1340 ft.

CERC-NFRAP: Relative:

0403779 Site ID: Higher

Federal Facility: Not a Federal Facility Actual: NPL Status: Not on the NPL

927 ft. Non NPL Status: NFRAP-Site does not qualify for the NPL based on existing information

CERCLIS-NFRAP Site Contact Details:

Contact Sequence ID: 4319404.00000 Person ID: 4000108.00000

Contact Sequence ID: 4321512.00000 Person ID: 4000580.00000

Contact Sequence ID: 4323010.00000 Person ID: 4000566.00000

Contact Sequence ID: 4329957.00000 Person ID: 4000150.00000

Contact Sequence ID: 4698254.00000 Person ID: 4270652.00000

Contact Sequence ID: 4756980.00000 Person ID: 4000275.00000

Contact Sequence ID: 4782531.00000 Person ID: 13002428.00000

Contact Sequence ID: 4866171.00000 Person ID: 4272764.00000

Contact Sequence ID: 13064860.00000 Person ID: 4272870.00000

CERCLIS-NFRAP Site Alias Name(s):

Alias Name: SPRAGUE ELECTRIC COMPANY

Alias Address: Not reported

Direction Distance

EDR ID Number Elevation Site Database(s) **EPA ID Number**

SPRAGUE ELECTRIC COMPANY (Continued)

1000146313

ANDERSON, TN

CERCLIS-NFRAP Assessment History:

Action: DISCOVERY

Date Started:

Date Completed: 08/01/80 Priority Level: Not reported

Action: PRELIMINARY ASSESSMENT

Date Started:

Date Completed: 08/01/84

Priority Level: Low priority for further assessment

SITE INSPECTION Action:

Date Started: //

Date Completed: 01/11/90

Priority Level: NFRAP-Site does not qualify for the NPL based on existing information

Action: ARCHIVE SITE

Date Started: 11 Date Completed: 01/11/90 Priority Level: Not reported

RCRA NonGen / NLR:

Date form received by agency: 02/02/1981

Facility name: SPRAGUE ELECTRIC COMPANY

Facility address: . N 0.1 Y H03 Y Y

CLINTON, TN 37716

EPA ID: TND074917287 PO BOX 458 Mailing address:

CLINTON, TN 37716

Contact: SPRAGUE ELECTRIC Contact address: . N 0.1 Y H03 Y Y

CLINTON, TN 37716

Contact country: US

Contact telephone: (615) 555-1212 Contact email: Not reported

EPA Region: 04

Classification: Non-Generator

Description: Handler: Non-Generators do not presently generate hazardous waste

Handler Activities Summary:

U.S. importer of hazardous waste: No Mixed waste (haz. and radioactive): No Recycler of hazardous waste: No Transporter of hazardous waste: No Treater, storer or disposer of HW: No Underground injection activity: No On-site burner exemption: No Furnace exemption: No Used oil fuel burner: No Used oil processor: No User oil refiner: No Used oil fuel marketer to burner: No Used oil Specification marketer: No Used oil transfer facility: No

Direction Distance

EDR ID Number Elevation Site Database(s) **EPA ID Number**

SPRAGUE ELECTRIC COMPANY (Continued)

1000146313

Used oil transporter: No

Violation Status: No violations found

KNOXVILLE NEWS-SENTINEL CO 1000876067 K43 LUST ΝE **208 W CHURCH AVE HIST_LUST CO** N/A

STATE

1/4-1/2 KNOXVILLE, TN 37902

0.266 mi.

1405 ft. Site 1 of 2 in cluster K

LUST: Relative: Region: Lower

Facility Id: 2470406 Actual: Current Status: 8 Case Closed 916 ft. Product Released: Not reported 02/05/1990 Discovery Date: How Discovered: 1 At Closure

Cause: 2 Overfill Case Manager: Steve Wilson Not reported Case Description: Section: FO Priority: Medium Owner ID:

Company Name: KNOXVILLE NEWS-SENTI Owner Address: 208 W CHURCH AVE

KNOXVILLE Owner City: Owner State: TN Owner Zip Code: 37902 Owner Telephone: (615) 523-3131 Owner Address 2: Not reported fadd2: Not reported

Site Number:

Contact: Not reported Cac Contact: Not reported Contact Title: Not reported

Consultant Address 1: 1725 Louisville Drive

Consultant Address 2: 445 Metroplex Dr.-Nash.-37211

Contact City: Knoxville Contact State: TN Contact Phone: 615-588-8544 37921

Contact zip: Contact cac: CAC

HIST_LUST CO:

COLUMBIA Region: Facility ID: 2-470406

KNOXVILLE NEWS-SENTINEL CO Owner:

Leak ID: Investigator: STW

Direction Distance

EDR ID Number Elevation Site Database(s) **EPA ID Number**

K44 **KNOXVILLE NEWS SENTINEL COMPANY** RCRA NonGen / NLR 1001030782 NE **208 WEST CHURCH AVENUE FINDS** TN0000090506

LUST TRUST

1/4-1/2 KNOXVILLE, TN 37902

0.266 mi.

1405 ft. Site 2 of 2 in cluster K

Relative: Lower

RCRA NonGen / NLR: Date form received by agency: 02/23/2006

KNOXVILLE NEWS SENTINEL COMPANY Facility name:

Actual: Facility address: 208 WEST CHURCH AVENUE 916 ft.

KNOXVILLE, TN 37902

EPA ID: TN0000090506

Mailing address: P.O. BOX 59038 KNOXVILLE, TN 37950-9038

Contact: SANDRA ZACHARY

Contact address: P.O. BOX 59038

KNOXVILLE, TN 37950-9038

Contact country: US

Contact telephone: (865) 342-6970

ZACHARY@KNEWS.COM Contact email:

EPA Region: 04 Land type: Private Classification: Non-Generator

Description: Handler: Non-Generators do not presently generate hazardous waste

Owner/Operator Summary:

Owner/operator name: JOHN MCNEIL Owner/operator address: Not reported

Not reported

Owner/operator country: Not reported Owner/operator telephone: (865) 342-6717 Legal status: Private Owner/Operator Type: Operator Owner/Op start date: 02/23/2006

Owner/Op end date: Not reported

E. W. SCRIPPS Owner/operator name:

Owner/operator address: WALNUT STREET, 28TH FLOOR

CINNCINNATI, OH 45202

Owner/operator country: US

Owner/operator telephone: (513) 977-3000 Legal status: Private Owner/Operator Type: Owner Owner/Op start date: 01/01/1926 Owner/Op end date: Not reported

Handler Activities Summary:

U.S. importer of hazardous waste: No Mixed waste (haz. and radioactive): No Recycler of hazardous waste: No Transporter of hazardous waste: No Treater, storer or disposer of HW: No Underground injection activity: No On-site burner exemption: No Furnace exemption: No Used oil fuel burner: No Used oil processor: No User oil refiner: No

Direction Distance

Elevation Site Database(s) EPA ID Number

KNOXVILLE NEWS SENTINEL COMPANY (Continued)

1001030782

EDR ID Number

Used oil fuel marketer to burner: No
Used oil Specification marketer: No
Used oil transfer facility: No
Used oil transporter: No

. Waste code: D011 . Waste name: SILVER

Historical Generators:

Date form received by agency: 02/20/2004

Site name: KNOXVILLE NEWS SENTINEL COMPANY

Classification: Not a generator, verified

. Waste code: D011 . Waste name: SILVER

Date form received by agency: 04/23/2003

Site name: KNOXVILLE NEWS SENTINEL COMPANY
Classification: Conditionally Exempt Small Quantity Generator

. Waste code: D011 . Waste name: SILVER

Date form received by agency: 04/23/2003

Site name: KNOXVILLE NEWS SENTINEL COMPANY
Classification: Conditionally Exempt Small Quantity Generator

. Waste code: D011 . Waste name: SILVER

Date form received by agency: 03/01/1999

Site name: KNOXVILLE NEWS SENTINEL L.P.

Classification: Not a generator, verified

Facility Has Received Notices of Violations: Regulation violated: SR - .03(5)(b)1

Area of violation: Generators - Records/Reporting

Date violation determined: 03/01/1994
Date achieved compliance: 04/13/1994
Violation lead agency: State

Enforcement action: WRITTEN INFORMAL

Enforcement action date: 03/01/1994
Enf. disposition status: Not reported
Enf. disp. status date: Not reported
Enforcement lead agency: State

Proposed penalty amount: Not reported Final penalty amount: Not reported Paid penalty amount: Not reported

Regulation violated: SR - .03(5)(b)1

Area of violation: Generators - Records/Reporting

Date violation determined: 03/01/1994
Date achieved compliance: 04/13/1994
Violation lead agency: State

Enforcement action: INITIAL 3008(A) COMPLIANCE

Enforcement action date: 06/13/1996

Direction Distance

Elevation Site Database(s) EPA ID Number

KNOXVILLE NEWS SENTINEL COMPANY (Continued)

1001030782

EDR ID Number

Enf. disposition status: Not reported Enf. disp. status date: Not reported Enforcement lead agency: State Proposed penalty amount: 500 Final penalty amount: 500 Food State Paid penalty amount: 500

Evaluation Action Summary:

Evaluation date: 05/07/2003

Evaluation: NOT A SIGNIFICANT NON-COMPLIER

Area of violation: Not reported
Date achieved compliance: Not reported
Evaluation lead agency: State

Evaluation date: 04/29/2003

Evaluation: SIGNIFICANT NON-COMPLIER

Area of violation:

Date achieved compliance:

Evaluation lead agency:

Not reported

Not reported

State

Evaluation date: 03/09/1995

Evaluation: COMPLIANCE EVALUATION INSPECTION ON-SITE

Area of violation:

Date achieved compliance:

Evaluation lead agency:

Not reported

Not reported

State

Evaluation date: 03/01/1994

Evaluation: NON-FINANCIAL RECORD REVIEW Area of violation: Generators - Records/Reporting

Date achieved compliance: 04/13/1994 Evaluation lead agency: State

FINDS:

Registry ID: 110004951892

Environmental Interest/Information System

RCRAInfo is a national information system that supports the Resource Conservation and Recovery Act (RCRA) program through the tracking of events and activities related to facilities that generate, transport, and treat, store, or dispose of hazardous waste. RCRAInfo allows RCRA program staff to track the notification, permit, compliance, and

corrective action activities required under RCRA.

LUST TRUST:

Facility Id: 2470406
Case Number: 1
Application Num: 94056

Tank Owner: Knoxville News sentinel Co

Owner Id: 301939

Deductible: \$50,000.00

Applied Requested: Not reported
Applied Not Eligible: Not reported
Applied Net Pay: Not reported
Applied Deductible: Not reported
Applied Payment: Not reported

Direction Distance

Distance Elevation Site EDR ID Number

EDR ID Number

EPA ID Number

KNOXVILLE NEWS SENTINEL COMPANY (Continued)

1001030782

U004165138

N/A

LUST

UST

 Total Requested:
 1034126.88

 Total Not Eligible:
 \$225,613.36

 Total Paid:
 \$758,513.52

 Total Net Pay:
 \$808,513.52

 Case Status:
 Closed

L45 TVA WEST TOWER GARAGE
North 400 WEST SUMMIT HILL DRIVE
1/4-1/2 KNOXVILLE, TN 37902

0.352 mi.

1856 ft. Site 1 of 3 in cluster L

Relative: Higher

Actual:

955 ft.

LUST:

Region: STATE
Facility Id: 2470700
Current Status: 8 Case Closed
Product Released: Not reported
Discovery Date: 10/30/1989
How Discovered: 5 Site Check

Cause: 6 Mechanical Failure
Case Manager: Debbie Mann
Case Description: Not reported
Section: TECH
Priority: Not reported

Owner ID: 0

Company Name: TENNESSEE VALLEY AUT
Owner Address: 1101 MARKET STREET, (BR 5-D)

Owner City: CHATTANOOGA

Owner State: TN Owner Zip Code: 37402

Owner Telephone: (615) 751-8760
Owner Address 2: Not reported fadd2: Not reported

Site Number:

Contact: Not reported Cac Contact: Not reported Contact Title: Not reported Not reported Consultant Address 1: Not reported Consultant Address 2: Contact City: Not reported Contact State: Not reported Contact Phone: Not reported Contact zip: Not reported Contact cac: Not reported

UST:

Facility ID: 2470407
Facility Description: Other
Owner ID: 300126

Owner Name: TVA WATTS BAR FOSSIL PLANT WBF

Owner Address: 1101 MARKET ST., BR 4A

Owner Address 2: Not reported

Owner City,St,Zip: CHATTANOOGA, TN 37402
Owner Description: Federal Government

Tank Number: 1 Tank ID: 11400

Direction Distance

Elevation Site Database(s) EPA ID Number

TVA WEST TOWER GARAGE (Continued)

U004165138

EDR ID Number

Tank Other Material:

RSN Red Tagged:

Fac Red Tagged:

Replacement:

Compartment ID:

Compartment Letter:

Not reported

Not reported

11537

Compartment Status: Permanently Out of Use

Compartment Capacity: 5000 Small Delivery: Not reported Tank RD: NotListed Substance Description: Gasoline 07/08/1976 Date Installed: Date Last Used: 06/30/1989 Date Closed: Not reported Regulated: Regulated

Tank Material Desc: Cathodically Protected Steel StiP3

Tank Mod Desc: None
Tank Emergency: Not reported

Tank No Fee: Y

Overfill Type: Not reported

Overfill Device Installed: N Spill Device Installed: N

Date Removed From Ground:

Pipe Material Desc:
Pipe Other Material:
Pipe RD:
Pipe Repaired:
Pipe Repaired:
Not reported
NotListed
Not reported
Year Flex Piping Installed:
Not reported

Tank Number: 2 Tank ID: 11401 Tank Other Material: Not reported Not reported RSN Red Tagged: Fac Red Tagged: Not reported Replacement: Not reported Compartment ID: 11538 Compartment Letter: Α

Compartment Status: Permanently Out of Use

Compartment Capacity: 5000 Small Delivery: Not reported Tank RD: NotListed Gasoline Substance Description: 07/08/1976 Date Installed: 06/30/1989 Date Last Used: Date Closed: Not reported Regulated: Regulated

Tank Material Desc: Cathodically Protected Steel StiP3

Tank Mod Desc: None
Tank Emergency: Not reported
Tank No Fee: Y
Overfill Type: Not reported

Overfill Device Installed: N Spill Device Installed: N

Date Removed From Ground: 1993-04-19 00:00:00
Pipe Material Desc: Galvanized Steel

Direction Distance

EDR ID Number Elevation Site Database(s) **EPA ID Number**

TVA WEST TOWER GARAGE (Continued)

U004165138

Pipe Other Material: Not reported NotListed Pipe RD:

Pipe Repaired: Ν

Flex Piping Type: Not reported Year Flex Piping Installed: Not reported

Tank Number: 3 Tank ID: 11402 Tank Other Material: Not reported Not reported RSN Red Tagged: Not reported Fac Red Tagged: Replacement: Not reported Compartment ID: 11539 Compartment Letter:

Compartment Status: Permanently Out of Use

Compartment Capacity: 250

Small Delivery: Not reported Tank RD: NotListed Substance Description: Diesel Date Installed: 06/30/1976 Date Last Used: 03/29/1993 Date Closed: Not reported Regulated: Regulated

Tank Material Desc: Asphalt Coated or Bare Steel

Tank Mod Desc: None

Tank Emergency: Not reported

Tank No Fee:

Overfill Type: Not reported

Overfill Device Installed: Ν Spill Device Installed: Ν

Date Removed From Ground: 1993-03-29 00:00:00

Pipe Material Desc: Unknown Pipe Other Material: Not reported Pipe RD: NotListed Pipe Repaired:

Flex Piping Type: Not reported Year Flex Piping Installed: Not reported

L46 TVA WEST TOWER GARAGE North **400 SUMMIT HILL DRIVE** KNOXVILLE, TN 37902

1/4-1/2 0.352 mi.

1856 ft. Site 2 of 3 in cluster L

Relative: Higher

Actual:

955 ft.

LUST:

STATE Region: Facility Id: 470700 Current Status: 8 Case Closed Product Released: Not reported Discovery Date: Not reported

How Discovered: Not reported Not reported Cause: Debbie Mann Case Manager: Case Description: Not reported TECH Section: Priority: Not reported

Owner ID: 0 LUST S107459668

N/A

Direction Distance

EDR ID Number Elevation Site Database(s) **EPA ID Number**

TVA WEST TOWER GARAGE (Continued)

S107459668

Company Name: TVA TOWERS LTD

C/O TRIAD DEVELOPMENT CO Owner Address:

Owner City: **KNOXVILLE** Owner State: ΤN Owner Zip Code: 37902

Owner Telephone: (615) 524-2200 Owner Address 2: Not reported fadd2: Not reported

Site Number:

Contact: Not reported Cac Contact: Not reported Not reported Contact Title: Not reported Consultant Address 1: Not reported Consultant Address 2: Contact City: Not reported Contact State: Not reported Contact Phone: Not reported Contact zip: Not reported Contact cac: Not reported

L47 TVA WEST TOWER GARAGE HIST_LUST CO \$101135032 North 400 W SUMMIT HILL DR N/A

1/4-1/2 0.352 mi.

1856 ft. Site 3 of 3 in cluster L

HIST LUST CO: Relative:

Higher Region: **COLUMBIA**

2-470700 Facility ID: Actual: Owner: Not reported

KNOXVILLE, TN 37902

955 ft. Leak ID: Investigator: STW

M48 **BP STATION #24401 LUST TRUST** S101135001 NNW **100 BROADWAY** HIST_LUST CO N/A KNOXVILLE, TN 37902 1/4-1/2

0.389 mi.

2053 ft. Site 1 of 2 in cluster M

LUST TRUST: Relative:

2470282 Facility Id: Lower Case Number:

Actual: Application Num: 93206 917 ft. Tank Owner: Frank Bender

Owner Id: 302157 Deductible: \$20,000.00 Applied Requested: Not reported Applied Not Eligible: Not reported Applied Net Pay: Not reported Applied Deductible: Not reported Applied Payment: Not reported Total Requested: 445601.49 Total Not Eligible: \$81.178.04 Total Paid: \$344,086.68 Total Net Pay: \$364,423.45 Case Status: Closed

Direction Distance

Elevation Site Database(s) **EPA ID Number**

BP STATION #24401 (Continued)

S101135001

N/A

EDR ID Number

HIST_LUST CO:

COLUMBIA Region: Facility ID: 2-470282

Owner: **BP OIL COMPANY**

Leak ID: STW Investigator:

U004165058 M49 FRANK'S DOWNTOWN BP LUST NNW **100 SOUTH BROADWAY** UST

1/4-1/2 0.389 mi. 2053 ft.

KNOXVILLE, TN 37902 Site 2 of 2 in cluster M

LUST: Relative:

Region: STATE Lower Facility Id: 2470282

Actual: **Current Status:** 1a Completed Tank Closure 917 ft.

Product Released: Not reported Discovery Date: Not reported How Discovered: Not reported Not reported Cause: Case Manager: Ryan Hyers Case Description: Not reported Section: FO

Priority: Not reported

Owner ID:

Company Name: Not reported Owner Address: Not reported Owner City: Not reported Owner State: Not reported Owner Zip Code: Not reported Owner Telephone: Not reported Owner Address 2: Not reported Not reported fadd2:

Site Number:

Contact: Not reported Cac Contact: Not reported Contact Title: Not reported Consultant Address 1: Not reported Consultant Address 2: Not reported Contact City: Not reported Not reported Contact State: Contact Phone: Not reported Contact zip: Not reported Contact cac: Not reported

Region: STATE Facility Id: 2470282 Current Status: 8 Case Closed Product Released: Not reported 07/11/1991 Discovery Date: How Discovered: 1 At Closure Cause: 7 Unknown Case Manager: Steve Wilson Case Description: Not reported FO

Section: Medium Priority:

Direction Distance

Elevation Site Database(s) EPA ID Number

FRANK'S DOWNTOWN BP (Continued)

U004165058

EDR ID Number

Owner ID: 0

Company Name: BP Products NA, Inc.
Owner Address: 4636 Lebanon Pike

Owner City: Hermitage
Owner State: TN
Owner Zip Code: 37076
Owner Telephone: (615) 773-1058
Owner Address 2: Not reported
fadd2: Not reported

Site Number: 1
Contact: Not reported
Cac Contact: Not reported
Contact Title: Not reported

Consultant Address 1: 2603 Corporate Avenue, Suite 100

Consultant Address 2: Not reported Contact City: Memphis Contact State: TN

Contact Phone: 901-345-1788
Contact zip: 38132
Contact cac: CAC

UST:

Facility ID: 2470282
Facility Description: Gas Station
Owner ID: 302157

Owner Name: FRANK BENDER

Owner Address: 100 SOUTH BROADWAY

Owner Address 2: Not reported

Owner City,St,Zip: KNOXVILLE, TN 37902

Owner Description: Private

Tank Number: 1
Tank ID: 12614
Tank Other Material: Not reported
RSN Red Tagged: Not reported
Fac Red Tagged: Not reported
Replacement: Not reported
Compartment ID: 12766

Compartment Letter: A
Compartment Status: Permanently Out of Use

Compartment Capacity: 550
Small Delivery: Not reported
Tank RD: MTG
Substance Description: Used Oil
Date Installed: 05/07/1968
Date Last Used: 10/21/1991
Date Closed: Not reported

Regulated: Regulated
Tank Material Desc: Asphalt Coated or Bare Steel

Tank Mod Desc: None
Tank Emergency: Not reported

Tank No Fee: Y

Overfill Type: Not reported

Overfill Device Installed: N
Spill Device Installed: N

Date Removed From Ground: 1991-10-21 00:00:00
Pipe Material Desc: Galvanized Steel

Direction Distance Elevation

vation Site Database(s) EPA ID Number

FRANK'S DOWNTOWN BP (Continued)

U004165058

EDR ID Number

Pipe Other Material:
Pipe RD:
NotListed
Pipe Repaired:
N

Flex Piping Type: Not reported Year Flex Piping Installed: Not reported

Tank Number: 2
Tank ID: 12615
Tank Other Material: Not reported
RSN Red Tagged: Not reported
Fac Red Tagged: Not reported
Replacement: Not reported
Compartment ID: 12767
Compartment Letter: A

Compartment Status: Permanently Out of Use

Compartment Capacity: 6000 Small Delivery: Not reported

Tank RD: GroundWaterMonit MTG

Substance Description: Gasoline
Date Installed: 05/07/1968
Date Last Used: 10/21/1991
Date Closed: Not reported
Regulated: Regulated

Tank Material Desc: Asphalt Coated or Bare Steel

Tank Mod Desc: None
Tank Emergency: Not reported

Tank No Fee:

Talik No Fee.

Overfill Type: Not reported

Overfill Device Installed: N Spill Device Installed: N

Date Removed From Ground: 1991-10-21 00:00:00
Pipe Material Desc: Galvanized Steel
Pipe Other Material: Not reported

Pipe RD: 1YrTightTest AutoLineLeakDet

Pipe Repaired: N

Flex Piping Type: Not reported Year Flex Piping Installed: Not reported

Tank Number: 3
Tank ID: 12616
Tank Other Material: Not reported
RSN Red Tagged: Not reported
Fac Red Tagged: Not reported
Replacement: Not reported
Compartment ID: 12768
Compartment Letter: A

Compartment Status: Permanently Out of Use

Compartment Capacity: 6000 Small Delivery: Not reported

Tank RD: GroundWaterMonit MTG InvControl

Substance Description: Gasoline
Date Installed: 05/07/1968
Date Last Used: 10/21/1991
Date Closed: Not reported
Regulated: Regulated

Direction Distance Elevation

Site Database(s) **EPA ID Number**

FRANK'S DOWNTOWN BP (Continued)

U004165058

EDR ID Number

Tank Material Desc: Asphalt Coated or Bare Steel

Tank Mod Desc: None Tank Emergency: Not reported Tank No Fee:

Overfill Type: Not reported

Overfill Device Installed: Spill Device Installed:

1991-10-21 00:00:00 Date Removed From Ground: Pipe Material Desc: Galvanized Steel Pipe Other Material: Not reported

1YrTightTest AutoLineLeakDet Pipe RD:

Pipe Repaired:

Flex Piping Type: Not reported Year Flex Piping Installed: Not reported

Tank Number: 4 Tank ID: 12617 Tank Other Material: Not reported Not reported RSN Red Tagged: Fac Red Tagged: Not reported Not reported Replacement: Compartment ID: 12769

Compartment Letter:

Permanently Out of Use Compartment Status:

Compartment Capacity: 6000

Small Delivery: Not reported

Tank RD: GroundWaterMonit MTG InvControl

Substance Description: Gasoline 05/07/1968 Date Installed: Date Last Used: 10/21/1991 Date Closed: Not reported Regulated: Regulated

Tank Material Desc: Asphalt Coated or Bare Steel

Tank Mod Desc: None Tank Emergency: Not reported

Tank No Fee:

Overfill Type: Not reported

Overfill Device Installed: Ν Spill Device Installed:

1991-10-21 00:00:00 Date Removed From Ground: Pipe Material Desc: Galvanized Steel Pipe Other Material: Not reported

1YrTightTest AutoLineLeakDet Pipe RD:

Pipe Repaired: Ν

Flex Piping Type: Not reported Year Flex Piping Installed: Not reported

Tank Number: 5 Tank ID: 12618 Tank Other Material: Not reported RSN Red Tagged: Not reported Fac Red Tagged: Not reported Replacement: Not reported Compartment ID: 12770 Compartment Letter: Α

Map ID MAP FINDINGS
Direction

Elevation Site

Distance

Site Database(s) EPA ID Number

FRANK'S DOWNTOWN BP (Continued)

U004165058

EDR ID Number

Compartment Status: Permanently Out of Use

Compartment Capacity: 600

Small Delivery:

Tank RD:

Substance Description:

Date Installed:

Date Last Used:

Date Closed:

Regulated:

Not reported

MTG InvControl

Used Oil

11/01/1991

01/09/1993

Not reported

Regulated:

Regulated

Tank Material Desc: Fiberglass Reinforced Plastic

Tank Mod Desc: Double Walled Tank Emergency: Not reported

Tank No Fee: Y

Overfill Type: Not reported

Overfill Device Installed: Y
Spill Device Installed: Y

Date Removed From Ground: 1993-09-30 00:00:00

Pipe Material Desc: Not Listed
Pipe Other Material: Not reported

Pipe RD: InterstitialDW AutoLineLeakDet

Pipe Repaired: N

Flex Piping Type: Not reported Year Flex Piping Installed: Not reported

Tank Number: 6
Tank ID: 12619
Tank Other Material: Not reported
RSN Red Tagged: Not reported
Fac Red Tagged: Not reported
Replacement: Not reported
Compartment ID: 12771
Compartment Letter: A

Compartment Status: Permanently Out of Use

Compartment Capacity: 10000 Small Delivery: Not reported Tank RD: MTG InvControl Substance Description: Gasoline Date Installed: 11/01/1991 Date Last Used: 01/09/1993 Date Closed: Not reported Regulated: Regulated

Tank Material Desc: Fiberglass Reinforced Plastic

Tank Mod Desc: Double Walled
Tank Emergency: Not reported
Tank No Fee: Y

Overfill Type: Not reported

Overfill Device Installed: Y
Spill Device Installed: Y

Date Removed From Ground: 1993-09-30 00:00:00
Pipe Material Desc: Not Listed

Pipe Material Desc: Not Listed
Pipe Other Material: Not reported

Pipe RD: InterstitialDW AutoLineLeakDet

Pipe Repaired: N

Flex Piping Type: Not reported Year Flex Piping Installed: Not reported

Map ID MAP FINDINGS
Direction

Distance Elevation

ion Site Database(s) EPA ID Number

FRANK'S DOWNTOWN BP (Continued)

U004165058

EDR ID Number

Tank Number: 7
Tank ID: 12620
Tank Other Material: Not reported RSN Red Tagged: Not reported Fac Red Tagged: Not reported Replacement: Not reported Compartment ID: 12772
Compartment Letter: A

Compartment Status: Permanently Out of Use

Compartment Capacity: 10000 Small Delivery: Not reported MTG InvControl Tank RD: Substance Description: Gasoline Date Installed: 11/01/1991 Date Last Used: 01/09/1993 Date Closed: Not reported Regulated Regulated:

Tank Material Desc: Fiberglass Reinforced Plastic

Tank Mod Desc: Double Walled Tank Emergency: Not reported

Tank No Fee:

Overfill Type: Not reported

Overfill Device Installed: Y
Spill Device Installed: Y

Date Removed From Ground: 1993-09-30 00:00:00

Pipe Material Desc: Not Listed
Pipe Other Material: Not reported

Pipe RD: InterstitialDW AutoLineLeakDet

Pipe Repaired: N

Flex Piping Type: Not reported Year Flex Piping Installed: Not reported

Tank Number: 8 12621 Tank ID: Tank Other Material: Not reported RSN Red Tagged: Not reported Fac Red Tagged: Not reported Replacement: Not reported Compartment ID: 12773 Compartment Letter: Α

Compartment Status: Permanently Out of Use

Compartment Capacity: 10000 Small Delivery: Not reported Tank RD: InvControl Substance Description: Gasoline Date Installed: 11/01/1991 Date Last Used: 01/09/1993 Date Closed: Not reported Regulated: Regulated

Tank Material Desc: Fiberglass Reinforced Plastic

Tank Mod Desc: Double Walled Tank Emergency: Not reported

Tank No Fee:

Overfill Type: Not reported

Overfill Device Installed: Y
Spill Device Installed: Y

Direction Distance Elevation

vation Site Database(s) EPA ID Number

FRANK'S DOWNTOWN BP (Continued)

U004165058

EDR ID Number

Date Removed From Ground: 1993-09-30 00:00:00

Pipe Material Desc: Not Listed
Pipe Other Material: Not reported
Pipe RD: AutoLineLeakDet

Pipe Repaired:

Flex Piping Type: Not reported Year Flex Piping Installed: Not reported

Tank Number:

Tank ID:

Tank ID:

12622

Tank Other Material:

RSN Red Tagged:

Fac Red Tagged:

Replacement:

Compartment ID:

Compartment Letter:

Not reported

12774

Compartment Status: Permanently Out of Use

Compartment Capacity: 10000 Small Delivery: Not reported

Tank RD: ATG Tank_Tightness

Substance Description: Gasoline
Date Installed: 03/01/1997
Date Last Used: 04/26/2005
Date Closed: Not reported
Regulated: Regulated

Tank Material Desc: Fiberglass Reinforced Plastic

Tank Mod Desc: None
Tank Emergency: Not reported

Tank No Fee: Y

Overfill Type: Not reported

Overfill Device Installed: Y
Spill Device Installed: Y

Date Removed From Ground: 2005-04-27 00:00:00
Pipe Material Desc: Flexible Plastic
Pipe Other Material: Not reported

Pipe RD: 1YrTightTest AutoLineLeakDet

Pipe Repaired: N

Flex Piping Type: Total Containment Inc. TCI

Year Flex Piping Installed: 1997

Tank Number: 10
Tank ID: 12623
Tank Other Material: Not reported RSN Red Tagged: Not reported Fac Red Tagged: Not reported Replacement: Not reported Compartment ID: 12775
Compartment Letter: A

Compartment Status: Permanently Out of Use

Compartment Capacity: 10000
Small Delivery: Not reported

Tank RD: ATG Tank_Tightness

Substance Description: Gasoline
Date Installed: 03/01/1997
Date Last Used: 04/26/2005

Map ID MAP FINDINGS

Direction Distance

Elevation Site Database(s) **EPA ID Number**

FRANK'S DOWNTOWN BP (Continued)

U004165058

EDR ID Number

Date Closed: Not reported Regulated: Regulated

Tank Material Desc: Fiberglass Reinforced Plastic

Tank Mod Desc: None Tank Emergency: Not reported

Tank No Fee:

Overfill Type: Not reported

Overfill Device Installed: Spill Device Installed:

Date Removed From Ground: 2005-04-27 00:00:00 Pipe Material Desc: Flexible Plastic Pipe Other Material: Not reported

Pipe RD: 1YrTightTest AutoLineLeakDet

Pipe Repaired:

Flex Piping Type: Total Containment Inc. TCI

Year Flex Piping Installed: 1997

50 **FORMER BAPTIST HOSPITAL - PARCEL 2** SSE **211 BLOUNT AVENUE**

US BROWNFIELDS 1016361902

FINDS N/A

1/4-1/2 KNOXVILLE, TN 37920 0.467 mi. 2466 ft.

US BROWNFIELDS: Relative:

Recipient name: Knoxville, City of Lower

Grant type: Assessment

Actual: Property name: FORMER BAPTIST HOSPITAL - PARCEL 2

902 ft. Property #: 109AA00201

Parcel size: 3

Property Description: The property is currently developed with a vacant medical

> professional building, associated parking lots, and a concrete water cooling structure. The medical professional building primarily contains medical office suites on seven floors. Historical

documentation indicates the property has been occupied by medical

facilities in the past. Prior to construction of the professional building in 1956, the property appears to have been vacant.

Latitude: 35.955368 -83.916149 Longitude:

HCM label: Address Matching-Other

Map scale: Not reported

Point of reference: Center of a Facility or Station Datum: North American Datum of 1983

ACRES property ID: 131944 Not reported Start date: Completed date: Not reported Acres cleaned up: Not reported Cleanup funding: Not reported Cleanup funding source: Not reported Assessment funding: 2574

US EPA - Brownfields Assessment Cooperative Agreement Assessment funding source:

Redevelopment funding: Not reported Not reported Redev. funding source: Not reported Redev. funding entity name: Redevelopment start date: Not reported Assessment funding entity: **EPA**

Cleanup funding entity: Not reported

Grant type:

Accomplishment type: Phase I Environmental Assessment Map ID MAP FINDINGS
Direction

Distance Elevation

Site Database(s) EPA ID Number

FORMER BAPTIST HOSPITAL - PARCEL 2 (Continued)

1016361902

EDR ID Number

Accomplishment count:

Cooperative agreement #: 95443509
Ownership entity: Not reported
Current owner: Not reported
Did owner change: Not reported

Cleanup required: No

Video available: Not reported Photo available: Not reported

Institutional controls required: U

IC Category proprietary controls: Not reported IC cat. info. devices: Not reported IC cat. gov. controls: Not reported IC cat. enforcement permit tools: Not reported IC in place date: Not reported IC in place: Not reported State/tribal program date: Not reported State/tribal program ID: Not reported State/tribal NFA date: Not reported Air contaminated: Not reported Air cleaned: Not reported Not reported Asbestos found: Asbestos cleaned: Not reported Controled substance found: Not reported Controled substance cleaned: Not reported Drinking water affected: Not reported Not reported Drinking water cleaned: Groundwater affected: Not reported Groundwater cleaned: Not reported Lead contaminant found: Not reported Lead cleaned up: Not reported

No media affected: Y

Unknown media affected: Not reported Other cleaned up: Not reported Other metals found: Not reported Other metals cleaned: Not reported Not reported Other contaminants found: Other contams found description: Not reported PAHs found: Not reported PAHs cleaned up: Not reported PCBs found: Not reported PCBs cleaned up: Not reported Not reported Petro products found: Petro products cleaned: Not reported Not reported Sediments found: Sediments cleaned: Not reported Soil affected: Not reported Soil cleaned up: Not reported Surface water cleaned: Not reported VOCs found: Not reported Not reported VOCs cleaned: Cleanup other description: Not reported Num. of cleanup and re-dev. jobs: Not reported Not reported Past use greenspace acreage: Past use residential acreage: Not reported Past use commercial acreage: Not reported Past use industrial acreage: Not reported Future use greenspace acreage: Not reported

MAP FINDINGS Map ID

Direction Distance

EDR ID Number Elevation Site Database(s) **EPA ID Number**

FORMER BAPTIST HOSPITAL - PARCEL 2 (Continued)

1016361902

Future use residential acreage: Not reported Future use commercial acreage: Not reported Not reported Future use industrial acreage: Not reported Greenspace acreage and type: Superfund Fed. landowner flag: Not reported Arsenic cleaned up: Not reported Not reported Cadmium cleaned up: Not reported Chromium cleaned up: Copper cleaned up: Not reported Iron cleaned up: Not reported mercury cleaned up: Not reported nickel cleaned up: Not reported No clean up: Not reported Pesticides cleaned up: Not reported Selenium cleaned up: Not reported SVOCs cleaned up: Not reported Not reported Unknown clean up: Arsenic contaminant found: Not reported Cadmium contaminant found: Not reported Chromium contaminant found: Not reported Not reported Copper contaminant found: Iron contaminant found: Not reported Not reported Mercury contaminant found: Nickel contaminant found: Not reported No contaminant found: Not reported Not reported Pesticides contaminant found: Selenium contaminant found: Not reported SVOCs contaminant found: Not reported Unknown contaminant found: Not reported Not reported Future Use: Multistory Media affected Bluiding Material: Not reported Media affected indoor air: Not reported Building material media cleaned up: Not reported Indoor air media cleaned up: Not reported Not reported Unknown media cleaned up: Past Use: Multistory Not reported

FINDS:

Registry ID: 110045012641

Environmental Interest/Information System

US EPA Assessment, Cleanup and Redevelopment Exchange System (ACRES) is an federal online database for Brownfields Grantees to

electronically submit data directly to EPA.

51 **FORMER BAPTIST HOSPITAL - PARCEL 6** **US BROWNFIELDS** 1016361905

101, 138 BLOUNT AVENUE FINDS N/A KNOXVILLE, TN 37920

1/4-1/2 0.482 mi. 2546 ft.

SE

US BROWNFIELDS: Relative:

Recipient name: Knoxville, City of Lower Grant type: Assessment

Actual: FORMER BAPTIST HOSPITAL - PARCEL 6 Property name:

904 ft.

Map ID MAP FINDINGS

Direction Distance Elevation

vation Site Database(s) EPA ID Number

FORMER BAPTIST HOSPITAL - PARCEL 6 (Continued)

1016361905

EDR ID Number

Property #: 109AA001

Parcel size: 6

Property Description: The property is currently developed with the vacant Baptist Medical

Tower on the north side of Blount Avenue and a multi-level garage and surface parking on the south side. The Tower building contains eight

stories and a ground floor. Historical records have identified hospital buildings, a gas station, and retail businesses on the

property in the past

Latitude: 35.956307 Longitude: -83.914075

HCM label: Address Matching-Other

Map scale: Not reported

Point of reference: Center of a Facility or Station
Datum: North American Datum of 1983

ACRES property ID: 131949
Start date: Not reported
Completed date: Not reported
Acres cleaned up: Not reported
Cleanup funding: Not reported
Cleanup funding source: Not reported

Assessment funding: 3361

Assessment funding source: US EPA - Brownfields Assessment Cooperative Agreement

Redevelopment funding: Not reported Redev. funding source: Not reported Redev. funding entity name: Not reported Redevelopment start date: Not reported

Assessment funding entity: EPA

Cleanup funding entity: Not reported

Grant type:

Accomplishment type: Phase I Environmental Assessment

Accomplishment count: 1

Cooperative agreement #: 95443509

Ownership entity: Not reported

Current owner: Not reported

Did owner change: Not reported

Cleanup required: Unknown

Video available: Not reported

Photo available: Not reported

Institutional controls required: U

IC Category proprietary controls: Not reported IC cat. info. devices: Not reported IC cat. gov. controls: Not reported IC cat. enforcement permit tools: Not reported IC in place date: Not reported IC in place: Not reported State/tribal program date: Not reported State/tribal program ID: Not reported State/tribal NFA date: Not reported Air contaminated: Not reported Not reported Air cleaned: Asbestos found: Not reported Asbestos cleaned: Not reported Controled substance found: Not reported Controled substance cleaned: Not reported Drinking water affected: Not reported Drinking water cleaned: Not reported Groundwater affected: Not reported Map ID MAP FINDINGS
Direction

Distance Elevation Site

Database(s)

FORMER BAPTIST HOSPITAL - PARCEL 6 (Continued)

1016361905

EDR ID Number

EPA ID Number

Groundwater cleaned:

Lead contaminant found:

Lead cleaned up:

Not reported

Other cleaned up: Not reported Other metals found: Not reported Other metals cleaned: Not reported Other contaminants found: Not reported Other contams found description: Not reported Not reported PAHs found: PAHs cleaned up: Not reported PCBs found: Not reported PCBs cleaned up: Not reported Petro products found: Not reported Petro products cleaned: Not reported Not reported Sediments found: Sediments cleaned: Not reported Soil affected: Not reported Soil cleaned up: Not reported Surface water cleaned: Not reported VOCs found: Not reported VOCs cleaned: Not reported Cleanup other description: Not reported Num. of cleanup and re-dev. jobs: Not reported Past use greenspace acreage: Not reported Past use residential acreage: Not reported Past use commercial acreage: Not reported Past use industrial acreage: Not reported Future use greenspace acreage: Not reported Future use residential acreage: Not reported Future use commercial acreage: Not reported Not reported Future use industrial acreage: Greenspace acreage and type: Not reported Not reported Superfund Fed. landowner flag: Arsenic cleaned up: Not reported Cadmium cleaned up: Not reported Chromium cleaned up: Not reported Copper cleaned up: Not reported Iron cleaned up: Not reported Not reported mercury cleaned up: nickel cleaned up: Not reported No clean up: Not reported Not reported Pesticides cleaned up: Not reported Selenium cleaned up: SVOCs cleaned up: Not reported Unknown clean up: Not reported Arsenic contaminant found: Not reported Cadmium contaminant found: Not reported Not reported Chromium contaminant found: Copper contaminant found: Not reported Iron contaminant found: Not reported Mercury contaminant found: Not reported Not reported Nickel contaminant found: No contaminant found: Not reported Pesticides contaminant found: Not reported Selenium contaminant found: Not reported

MAP FINDINGS Map ID

Direction Distance

EDR ID Number Elevation Site Database(s) **EPA ID Number**

FORMER BAPTIST HOSPITAL - PARCEL 6 (Continued)

1016361905

SVOCs contaminant found: Not reported Not reported Unknown contaminant found: Future Use: Multistory Not reported Media affected Bluiding Material: Not reported Media affected indoor air: Not reported Building material media cleaned up: Not reported Indoor air media cleaned up: Not reported Not reported Unknown media cleaned up: Past Use: Multistory Not reported

FINDS:

Registry ID: 110045012678

Environmental Interest/Information System

US EPA Assessment, Cleanup and Redevelopment Exchange System (ACRES)

is an federal online database for Brownfields Grantees to

electronically submit data directly to EPA.

52 **OUTPATIENT DIAGNOSTIC CENTER VCP** S117691548 N/A

ENE 601 HALL OF FAME DRIVE

1/4-1/2 KNOXVILLE, TN

0.487 mi. 2571 ft.

VCP: Relative:

Facility ID: 47605 Lower

Facility Status: VOAP/COMPLETED

Actual:

867 ft.

53 **FORMER BAPTIST HOSPITAL - PARCEL 1 US BROWNFIELDS** 1016361901 SSE **303 BLOUNT AVENUE FINDS** N/A

KNOXVILLE, TN 37920 1/4-1/2

0.488 mi. 2576 ft.

US BROWNFIELDS: Relative:

Knoxville, City of Recipient name: Lower Grant type: Assessment

Actual: Property name: FORMER BAPTIST HOSPITAL - PARCEL 1

866 ft. 109AA003 Property #: Parcel size: 2.4

> Property Description: The property is currently developed with an asphalt paved parking

> > lot. According to observations made during the site reconnaissance, interviews, and historical documentation, the subject property has been used as a parking lot and was occupied by a cola bottling

company in the past.

Latitude: 35.954412 Longitude: -83.917828

HCM label: Address Matching-Other

Map scale: Not reported

Center of a Facility or Station Point of reference: Datum: North American Datum of 1983

ACRES property ID: 131942 Start date: Not reported Completed date: Not reported Map ID MAP FINDINGS

Direction Distance Elevation

ce EDR ID Number on Site Database(s) EPA ID Number

FORMER BAPTIST HOSPITAL - PARCEL 1 (Continued)

1016361901

Acres cleaned up: Not reported Cleanup funding: Not reported Cleanup funding source: Not reported Assessment funding: 4871

Assessment funding source: US EPA - Brownfields Assessment Cooperative Agreement

Redevelopment funding:
Redev. funding source:
Redev. funding entity name:
Redevelopment start date:
Assessment funding entity:
Cleanup funding entity:

Not reported
Not reported
Not reported
Pea

Grant type:

Accomplishment type: Phase I Environmental Assessment

Accomplishment count: 1

Cooperative agreement #: 95443509
Ownership entity: Not reported
Current owner: Not reported
Did owner change: Not reported
Cleanup required: Unknown
Video available: Not reported
Photo available: Not reported

Institutional controls required: U

IC Category proprietary controls: Not reported IC cat. info. devices: Not reported IC cat. gov. controls: Not reported IC cat. enforcement permit tools: Not reported IC in place date: Not reported IC in place: Not reported State/tribal program date: Not reported State/tribal program ID: Not reported State/tribal NFA date: Not reported Air contaminated: Not reported Air cleaned: Not reported Asbestos found: Not reported Not reported Asbestos cleaned: Not reported Controled substance found: Controled substance cleaned: Not reported Drinking water affected: Not reported Drinking water cleaned: Not reported Groundwater affected: Not reported Not reported Groundwater cleaned: Not reported Lead contaminant found: Lead cleaned up: Not reported Not reported No media affected:

Unknown media affected:

Other cleaned up: Not reported Other metals found: Not reported Other metals cleaned: Not reported Other contaminants found: Not reported Not reported Other contams found description: PAHs found: Not reported PAHs cleaned up: Not reported Not reported PCBs found: PCBs cleaned up: Not reported Petro products found: Not reported Petro products cleaned: Not reported Sediments found: Not reported Map ID MAP FINDINGS

Distance
Elevation Site

Database(s) EPA ID Number

FORMER BAPTIST HOSPITAL - PARCEL 1 (Continued)

1016361901

EDR ID Number

Sediments cleaned: Not reported Soil affected: Not reported Soil cleaned up: Not reported Surface water cleaned: Not reported VOCs found: Not reported VOCs cleaned: Not reported Cleanup other description: Not reported Num. of cleanup and re-dev. jobs: Not reported Past use greenspace acreage: Not reported Past use residential acreage: Not reported Not reported Past use commercial acreage: Not reported Past use industrial acreage: Future use greenspace acreage: Not reported Future use residential acreage: Not reported Future use commercial acreage: Not reported Future use industrial acreage: Not reported Not reported Greenspace acreage and type: Superfund Fed. landowner flag: Not reported Arsenic cleaned up: Not reported Cadmium cleaned up: Not reported Chromium cleaned up: Not reported Copper cleaned up: Not reported Iron cleaned up: Not reported mercury cleaned up: Not reported nickel cleaned up: Not reported Not reported No clean up: Pesticides cleaned up: Not reported Selenium cleaned up: Not reported SVOCs cleaned up: Not reported Not reported Unknown clean up: Arsenic contaminant found: Not reported Cadmium contaminant found: Not reported Chromium contaminant found: Not reported Copper contaminant found: Not reported Not reported Iron contaminant found: Not reported Mercury contaminant found: Nickel contaminant found: Not reported No contaminant found: Not reported Pesticides contaminant found: Not reported Selenium contaminant found: Not reported Not reported SVOCs contaminant found: Not reported Unknown contaminant found: Future Use: Multistory Not reported Not reported Media affected Bluiding Material: Media affected indoor air: Not reported Building material media cleaned up: Not reported Indoor air media cleaned up: Not reported Unknown media cleaned up: Not reported Past Use: Multistory Not reported

FINDS:

Registry ID: 110045012632

Environmental Interest/Information System

US EPA Assessment, Cleanup and Redevelopment Exchange System (ACRES) is an federal online database for Brownfields Grantees to

MAP FINDINGS Map ID

Direction Distance

EDR ID Number Elevation Site Database(s) **EPA ID Number**

FORMER BAPTIST HOSPITAL - PARCEL 1 (Continued)

1016361901

electronically submit data directly to EPA.

54 NORFORK SOUTHERN RAILROAD COMPANY LUST S107460457 N/A

JACKSON AVE. AND GAY STREET 1/4-1/2 KNOXVILLE, TN

0.488 mi.

North

2577 ft.

LUST: Relative: Region:

STATE Lower Facility Id: 2471238 Actual: **Current Status:** 8 Case Closed 900 ft. Product Released: Not reported 04/28/1997 Discovery Date:

How Discovered: 1 At Closure Cause: 7 Unknown Case Manager: Ryan Hyers Case Description: Not reported Section: FO

Priority: Not reported Owner ID:

Company Name: Tiffany shaw

Norfolk Southern Railway Company Owner Address:

Owner City: Roanoke Owner State: VA Owner Zip Code: 24042 Owner Telephone: 540-981-4993 Owner Address 2: Not reported fadd2: Not reported

Site Number:

Contact: Not reported Cac Contact: Not reported Contact Title: Not reported Consultant Address 1: Not reported Not reported Consultant Address 2: Contact City: Not reported Not reported Contact State: Not reported Contact Phone: Not reported Contact zip: Contact cac: Not reported

55 DIXIE BARREL & DRUM CO. SHWS S107713090 **ESE 2120 JONES STREET LIENS** N/A

KNOXVILLE, TN 1/2-1

0.725 mi. 3828 ft.

SHWS: Relative:

Region: Κ Lower Facility ID: 47573 Actual: STATE Status: 863 ft. Federal: No

> Promulgated Date: 09/09/2006

Promulgated List:

MAP FINDINGS Map ID

Direction Distance

EDR ID Number Elevation Site Database(s) **EPA ID Number**

DIXIE BARREL & DRUM CO. (Continued)

S107713090

LIENS:

47573 Site Id: 6/9/2010 Lien Signed Date: Lien Filed Date: 6/22/2010 Additional Liens Filed Date: Not reported Not reported Additional Liens Date: 201006220079354 Lien Instrument Number: Lien Book: Not reported Lien Page Number: Not reported Additional Liens Details: Not reported Lien Removal Signed Date: Not reported Lien Removal Filed Date: Not reported Lien Removal Instrument Number: Not reported Lien Removal Book: Not reported Lien Removal Page: Not reported Deed Book: 1525 Instrument Number: Not reported Page Number: 556

PHILIP METALS, INC. 56 NNW **822 RICHARDS STREET** KNOXVILLE, TN 37921 1/2-1

U003610769 SWRCY **HIST UST** N/A

DEL SHWS

0.886 mi. 4679 ft.

SWRCY: Relative:

Contact Name: Larry McDonald Lower

> Mailing Address: P.O. Box 3247, Knoxville, TN 37927-3247

Actual: Contact Phone: (865) 637-0911 893 ft. Counties Service: All of Tennessee

> **Business Type:** Collector, Processor, Broker,

Operation Radius: Nationwide Provides Transportation: ves

URL: http://www.cisdb.tennessee.edu/cgi-bin/RMD/companyDisplay.pl?pk1=156

Comments: Not reported

Registered Materials: Metals (Ferrous), Metals (Non-Ferrous), Other Metals (Scrap Iron and

Metal for Recycling), Metals (White Goods)

HIST UST:

Facility ID: 2-470403 Facility Description: Commercial Owner ID: 5559

KNOX METALS CORPORATION Owner Name:

Owner Address: 822 Richards St. Owner City, St, Zip: Knoxville, TN 37921 Owner Telephone: (423) 637-4353

Owner Description: Private

Tank ID:

Tank Status: **Permanently Out of Use**

Tank Capacity: 2000 Tank Contents: Diesel

Tank Material: Asphalt Coated or Bare Steel

Tank 2ndary Trait: None Tank Manual Gauge: False Tank Tightness: False Tank Inventory Control: False Map ID MAP FINDINGS

Direction Distance

Elevation Site Database(s) EPA ID Number

PHILIP METALS, INC. (Continued)

U003610769

EDR ID Number

Tank ATG: False Tank Vapor Monitor: False Tank Groundwater Monitor: False Tank Double Walled: False Tank 2nd Contained: False Tank SIR: False Overfill Installed: False Spill Installed: False Cathodic Protection: False 05/05/1981 Date Installed: Tank Leak Detection Listed: True Pipe Material: Bare Steel Pipe Other Material: None Pipe Type: Not Listed Pipe Auto Line Leak Detect .: False Pipe Leak Detection Listed: False Pipe Vapor Monitor: False Pipe Groundwater Monitor: False Pipe Dbl Walled: Not reported Pipe 2nd Contained: False Pipe SIR: False Pipe Leak Detection Listed: True

Tank ID:

Tank 2ndary Trait:

Tank Status: Permanently Out of Use

Tank Capacity: 500
Tank Contents: Gasoline

Tank Material: Asphalt Coated or Bare Steel

None

True

Tank Manual Gauge: False Tank Tightness: False Tank Inventory Control: False Tank ATG: False Tank Vapor Monitor: False Tank Groundwater Monitor: False Tank Double Walled: False Tank 2nd Contained: False Tank SIR: False Overfill Installed: False Spill Installed: False Cathodic Protection: False Date Installed: 05/05/1981 Tank Leak Detection Listed: True Pipe Material: Bare Steel Pipe Other Material: None Pipe Type: Not Listed Pipe Auto Line Leak Detect .: False Pipe Leak Detection Listed: False Pipe Vapor Monitor: False Pipe Groundwater Monitor: False Pipe Dbl Walled: Not reported Pipe 2nd Contained: False Pipe SIR: False

Pipe Leak Detection Listed:

MAP FINDINGS Map ID

Direction Distance

EDR ID Number Elevation Site Database(s) **EPA ID Number**

PHILIP METALS, INC. (Continued)

U003610769

S100807341

N/A

SHWS

LIENS

VCP

DEL SHWS:

47585 Site Id: Promulgated List: Ν

Date Placed On Promulgated List: Not reported Date Delisted: Not reported

57 **SANITARY LAUNDRY & DRY CLEANERS**

North 1/2-1 0.918 mi. 4846 ft.

625 N. BROADWAY

KNOXVILLE, TN

SHWS: Relative:

Lower Region: Κ Facility ID: 47545

Actual: Status: **FORMER VOAP**

913 ft. Federal: No

> Promulgated Date: 07/30/1994

Promulgated List:

LIENS:

47545 Site Id: Lien Signed Date: 8/15/1997 Lien Filed Date: 9/12/1997 Additional Liens Filed Date: Not reported Additional Liens Date: Not reported Lien Instrument Number: 18225 Lien Book: L65 Lien Page Number: 808

Additional Liens Details: Not reported Lien Removal Signed Date: 12/31/2013 Lien Removal Filed Date: 1/8/2014

Lien Removal Instrument Number: 201401080041028 Not reported Lien Removal Book: Not reported Lien Removal Page: Deed Book: 1236 Instrument Number: Not reported

Page Number: 94

Site Id: 47545 Lien Signed Date: 8/15/1997 Lien Filed Date: 9/12/1997 Additional Liens Filed Date: Not reported Additional Liens Date: Not reported Lien Instrument Number: 18221 Lien Book: L65 Lien Page Number: 804

Not reported Additional Liens Details: Lien Removal Signed Date: Not reported Lien Removal Filed Date: Not reported Lien Removal Instrument Number: Not reported Not reported Lien Removal Book: Lien Removal Page: Not reported

Deed Book: 625

Not reported Instrument Number:

Page Number: 661 Map ID MAP FINDINGS

Direction Distance Elevation

ance EDR ID Number vation Site Database(s) EPA ID Number

SANITARY LAUNDRY & DRY CLEANERS (Continued)

S100807341

Site Id: 47545 Lien Signed Date: 8/15/1997 Lien Filed Date: 9/12/1997 Additional Liens Filed Date: Not reported Additional Liens Date: Not reported 18222 Lien Instrument Number: Lien Book: L65 Lien Page Number: 805

Additional Liens Details:
Lien Removal Signed Date:
Lien Removal Filed Date:
Lien Removal Instrument Number:
Lien Removal Book:
Lien Removal Page:
Not reported
Not reported
Not reported
Not reported

Deed Book: 567

Instrument Number: Not reported

Page Number: 289

Site Id: 47545 Lien Signed Date: 8/15/1997 Lien Filed Date: 9/12/1997 Additional Liens Filed Date: Not reported Additional Liens Date: Not reported Lien Instrument Number: 18223 Lien Book: L65 Lien Page Number: 806

Additional Liens Details: Not reported Lien Removal Signed Date: 12/31/2013 Lien Removal Filed Date: 1/8/2014

Lien Removal Instrument Number: 201401080041027
Lien Removal Book: Not reported
Lien Removal Page: Not reported

Deed Book: 822

Instrument Number: Not reported

Page Number: 561

Site Id: 47545 Lien Signed Date: 8/15/1997 Lien Filed Date: 9/12/1997 Additional Liens Filed Date: Not reported Additional Liens Date: Not reported Lien Instrument Number: 18224 Lien Book: L65 807 Lien Page Number:

Additional Liens Details: Not reported Lien Removal Signed Date: 12/31/2013 Lien Removal Filed Date: 1/8/2014

Lien Removal Instrument Number: 201401080041026
Lien Removal Book: Not reported
Lien Removal Page: Not reported
Deed Book: 897
Instrument Number: Not reported

Page Number: 595

VCP:

Facility ID: 47545

Facility Status: FORMER VOAP

Count: 9 records. ORPHAN SUMMARY

City	EDR ID	Site Name	Site Address	Zip	Database(s)
KNOX COUNTY	S107031147	RIVERSIDE C&D LANDFILL, LLC	RIVERSIDE C&D LANDFILL, LLC		SWF/LF
KNOXVILLE	S101135026	RULE AMOCO	RT. 29 CHAPMAN HWY	37920	LUST, LUST TRUST, HIST_LUST CO
KNOXVILLE	S113913704	MERCY HEALTH/PARCEL 1	303 BLOUNT AVENUE		VCP
KNOXVILLE	S113913703	DOWNTOWN RIVERFRONT REDEV	BLOUNT AVENUE		VCP
KNOXVILLE	S105585867	CONOCO #-42082	1701 WEST BROADWAY	37917	LUST TRUST
KNOXVILLE	U004165183	MICHEL TIRE CO	2324 BROADWAY	37917	LUST, UST
KNOXVILLE	S109376516	SOUTHERN FOUNDRY SUPPLY/CENTRAL PA	NORTH CENTRAL STREET		VCP
KNOXVILLE	S107460265	K-MART #3360	CHAPMAN HWY S	37920	LUST
KNOXVILLE	U003378310	VOLUNTEER LANDING MARINA	956 VOLUNTEER LANDING MARINA	37915	LUST, HIST UST

ZIP	EDR-ID	Facility ID	Name	Address	Map/Dir/Dist	City	State	Databases
** - Indi	cates location	may or may not be	e in requested radius. Site has not been assig	ned a latitude/longitude coordinate. Furth	ner review recommende	d.		
37902	1009774068	110027771917	RADISSON HOTEL KNOXVILLE		**	KNOXVILLE	TN	FINDS
37902	1009701256	110027771917 110027698677	RADISSON HOTEL KNOXVILLE FIRE DEPARTMENT HEADQUARTERS		**	KNOXVILLE	TN	FINDS
37902	1009699963	110027659781	KNOXVILLE NEWS-SENTINEL CO		**	KNOXVILLE	TN	FINDS
37902	1009693625	110027750066	KNOXVILLE NEWS-SENTINEL CO ANDREW JOHNSON OFFICES WATSON ERECTION CO, INC. TVA WEST TOWER GARAGE BP STATION #24403 KWIK FUEL CENTER KELSAN PRODUCTS CO PRYOR BROWN GARAGE		**	KNOXVILLE	TN	FINDS
37902	1009676016	110027720000 110027722524 110027611555	WATSON ERECTION CO, INC.		**	KNOXVILLE	<u>TN</u>	FINDS
37902	1009656695	110027611555	TVA WEST TOWER GARAGE		**	1010)()()()	TN	FINDS
37902	1009794426	110027788641	BP STATION #24403		**	KNOXVILLE	TN	FINDS
37902 37902	1009700771	110027716719 110027735976 110027616060	KWIK FUEL CENTER		**	KNOXVILLE KNOXVILLE	TN TN	FINDS FINDS
37902	1009692895 1009656336	110027733970	PRYOR BROWN GARAGE		**	KNOXVILLE	TN	FINDS
37902	1009667260	110027610000			**	KNOXVILLE	TN	FINDS
37902	1009676058	110027633498 110027732345 110027656285	WEIGEL S# 37 FRANK S DOWNTOWN BP		**	KNOXVILLE	ŤŇ	FINDS
37902	1009665734	110027656285	EVANS BUILDING		**	KNOXVILLE	TN	FINDS
37902	1009660038	110027648099	GENERAL SERVICES ADMINISTRATION		**	KNOXVILLE	TN	FINDS
37902	1009693906 1009666509	110027627245	LEECH S 66		**	KNOXVILLE	<u>TN</u>	FINDS
37902	1009666509	110027698427	NORFOLK SOUTHERN RAILWAY CO. MEDIC REGIONAL BLOOD CITY COUNTY BUILDING		**	KNOXVILLE	TN	FINDS
37902	1009774623	110027767138	MEDIC REGIONAL BLOOD		**	KNOXVILLE	TN	FINDS
37902 37902	1009661101 1015731927	110027632024 TN3640006752	TVA PARIS GARAGE	.0000 .0000	**	KNOXVILLE KNOXVILLE	TN TN	FINDS CERCLIS, RCRA-NonGen
37902	1000121460	TN1640011754	TVA FARIS GARAGE TVA KNOXVILLE GARAGE	.0000 .0000		KNOXVILLE	TN	CERCLIS, RCRA-NonGen
37902	1014979498	1111040011734	I VA KNOAVILLE GARAGE	117 S 17TH ST	**	KNOXVILLE	TN	CERCEIS-NI RAF, RCRA-NOIIGEII
37902	S107460366	2470902	MEDIC REGIONAL BLOOD	117 S 17TH ST 17TH & WESTERN AVE		KNOXVILLE KNOXVILLE	TN	LUST
37902	U003610978	2-470902	MEDIC REGIONAL BLOOD	17TH AND WESTERN AVENUE 17TH AND WESTERN AVENUE	**	KNOXVILLE	TN	HIST UST
37902	U004165384		MEDIC REGIONAL BLOOD	17TH AND WESTERN AVENUE	**	KNOXVILLE KNOXVILLE	TN	UST
37902	1015698059			HIGHWAY 33 & DORIS CIR I 40 PILOT T.S. ANDREW JOHNSON BLDG 7609 A BLUEBERRY RD	**	KNOXVILLE	TN	
37902	2009055545		I 40 PILOT T.S.	I 40 PILOT T.S.	**	KNOXVILLE	<u>TN</u>	HMIRS
37902	S104780915	2471152	PUBLIC BUILDING AUTHORITY	ANDREW JOHNSON BLDG	**	KNOXVILLE KNOXVILLE	TN	LUST TRUST
37902	1015094260	TNDOOGEOTOO	CENIE TOVE INC	7609 A BLUEBERRY RD	**	KNOXVILLE	TN	RCRA-NonGen
37902 37902	1000918912 1016257226	TND990650723	GENIE TOYS INC GENIE TOYS INC	PO BOX 1270 PO BOX 1270 PO BOX 1846 PO BOX 1846	**	KNOXVILLE	TN TN	FINDS
37902	1016241683	110008129319 110007853019	PROSTETIC SERVICE CO	PO BOX 1270	**	KNOXVILLE KNOXVILLE	TN	FINDS
37902	1000915923	TND034704973	PROSTETIC SERVICE CO	PO BOX 1846	**	KNOXVILLE	TN	RCRA-NonGen
37902	1000919331	TND990656407	TOPSY-TURVY TOYS INC	PO BOX 308	**	KNOXVILLE	ŤŇ	RCRA-NonGen
37902	1000919331 1016257413	TND034704973 TND990656407 110008131280	PROSTETIC SERVICE CO PROSTETIC SERVICE CO TOPSY-TURVY TOYS INC TOPSY-TURVY TOYS INC	PO BOX 308	**	KNOXVILLE	TN	FINDS
37902	S101135001	2-470282	BP STATION #24401 BP OIL COMPANY	100 BROADWAY	M, NNW, 1/4 - 1/2	KNOXVILLE	TN	HIST_LUST CO, LUST TRUST
37902	1001483777	110008127302	BP OIL COMPANY	100 BROADWAY AT JACKSON	**	KNOXVILLE	TN	RCRA-NonGen, FINDS
37902	1015119268		EDALUGO DOMANTONAMA DE	100 S BROADWAY ST		KNOXVILLE	TN	
37902	U004165058	0.470000	FRANK'S DOWNTOWN BP	100 SOUTH BROADWAY 100 SOUTH BROADWAY	M, NNW, 1/4 - 1/2	KNOXVILLE	TN TN	LUST, UST HIST UST
37902 37902	U003179049 U004165335	2-470282	FRANK'S DOWNTOWN BP WATSON ERECTION CO, INC.		**	KNOXVILLE KNOXVILLE	TN	UST
37902	U003610938	2-470729	WATSON ERECTION CO, INC.	CASH ROAD	**	KNOXVILLE	TN	HIST UST
37902	1000917672	110004974519	WATSON ERECTION CO, INC. GOLDEN WEST CO	135 CENTRAL ST SW		KNOXVILLE	ŤŇ	RCRA-NonGen FINDS
37902	1000876067	2-470406	KNOXVILLE NEWS-SENTINEL CO	208 W CHURCH AVE	K, ENE, 1/4 - 1/2	KNOXVILLE KNOXVILLE	TN	RCRA-NonGen, FINDS HIST_LUST CO, LUST
37902	U003610771	2-470406	KNOXVILLE NEWS-SENTINEL CO KNOXVILLE NEWS-SENTINEL CO KNOXVILLE NEWS SENTINEL CO	CASH ROAD CASH ROAD 135 CENTRAL ST SW 208 W CHURCH AVE 208 WEST CHURCH AVENUE 208 WEST CHURCH AVENUE	.,,	KNOXVILLE	TN	HIST UST
37902	U004165137		KNOXVILLE NEWS SENTINEL CO	208 WEST CHURCH AVENUE		KNOXVILLE	TN	UST
37902	1001030782	110004951892	KNOXVILLE NEWS SENTINEL COMPANY	208 WEST CHURCH AVENUE	K, ENE, 1/4 - 1/2	KNOXVILLE	TN	LUST TRUST, RCRA-NonGen,
.=			DDV/0D DD0/444 04D405		0 515 4/0 4/4	1010101115		FINDS
37902 37902	U004165215	0.470504	PRYOR BROWN GARAGE	314 CHURCH AVENUE SOUTHWEST 314 CHURCH AVENUE SOUTHWEST	G, ENE, 1/8 - 1/4	KNOXVILLE	TN	LUST, UST
37902 37902	U003610837	2-470534 2470535	PRYOR BROWN GARAGE PUBLIC BUILDING AUTHORITY QUICKWAY PRINTING CENTER STARLIGHT DESIGNS SUNSPHERE SUNSPHERE SUNSPHERE TENNESSEE BUREAU OF INVESTIGATION GREYHOUND GARAGE WALLACE SAW WORKS KNOYYUL E GASLIGHT CO	STA CHUKCH AVENUE SUUTHWEST	G, ENE, 1/8 - 1/4	KNOXVILLE KNOXVILLE	TN TN	HIST ÚST LUST TRUST
37902 37902	S104780913 1000916980	110004970719	OURCEWAY PRINTING CENTER	507 CLINCH AVENUE	E NNE 1/8 - 1/4	KNOXVILLE	TN	RCRA-NonGen, FINDS
37902	1000914948	110004970719	STARLIGHT DESIGNS	510 W CLINCH	E, NNE, 1/8 - 1/4 E, NNE, 1/8 - 1/4	KNOXVILLE	TN	RCRA-NonGen, FINDS
37902	S107460469	2471270	SUNSPHERE	810 CLINCH AVENUE	D NW 0 - 1/8	KNOXVILLE	TN	LUST
37902	U004165563		SUNSPHERE	810 WEST CLINCH AVENUE	D, NW, 0 - 1/8 D, NW, 0 - 1/8 D, NW, 0 - 1/8	KNOXVILLE KNOXVILLE KNOXVILLE	ŤŇ	UST
37902	U003721637	2-471270	SUNSPHERE	810 WEST CLINCH AVENUE	D, NW, 0 - 1/8	KNOXVILLE	TN	HIST UST
37902	1010683639	110033194816	TENNESSEE BUREAU OF INVESTIGATION	617 WEST CUMBERLAND AVENUE,	• •	KNOXVILLE	TN	FINDS
37902	U001314868 U002016281	2470688	GREYHOUND GARAGE	2011 DAVENPORT ROAD		KNOXVILLE	TN	LUST TRUST
37902		2-470725	WALLACE SAW WORKS	708 EAST DEPOT STREET	04 005 4/2 4/3	KNOXVILLE	TN	HIST UST, LUST TRUST
37902	1008408781		KNOXVILLE GASLIGHT CO	TROM STREET	24, SSE, 1/8 - 1/4	KNOXVILLE	TN	Manufactured Gas Plants
37902	1015058373	110015747004	DUSINESS TELECOM INC. (DTI)	418 S GAY ST		KNOXVILLE	TN	ICIE EINDE
37902 37902	1007121884	110015747824 110005000346	BUSINESS TELECOM, INC. (BTI) MERCHANTS GROUP INC	625 GAY STREET, SUITE 520	G, NE, 1/8 - 1/4	KNOXVILLE KNOXVILLE	TN TN	ICIS, FINDS RCRA-NonGen, FINDS
37902	1000919085 1000916771	110005000346	INSTANT PRTG COPY SV KNOX INC	631 S GAY ST 801 S GAY ST	29, East, 1/8 - 1/4	KNOXVILLE	TN	RCRA-NonGen, FINDS RCRA-NonGen, FINDS
37902	1014197679	110004303404	ALCOA PRIMARY METALS DIVISIONS	900 S. GAY STREET	23, Last, 1/0 - 1/4	KNOXVILLE	TN	TSCA
37902	1010350154	110030910423	GREEN HILLS APTS - AMERICAN APT MG	900 SO GAY STREET		KNOXVILLE	TN	FINDS
37902	1005624363		GREEN HILLS APTS - AMERICAN APT MG	900 SO GAY STREET		KNOXVILLE	ŤŇ	FTTS
37902	1016948077		ALCOA INC.	900 SOUTH GAY STREET		KNOXVILLE	TN	TSCA
37902	1006290304	0.454.455	TABERNACLE APTS - AMERICAN APT MG	900 SOUTH GAY STREET		KNOXVILLE	TN	FTTS
37902	S107460438	2471152	ANDREW JOHNSON OFFICES	912 S GAY STREET	I, East, 1/8 - 1/4	KNOXVILLE	TN	LUST

ZIP	EDR-ID	Facility ID	Name	Address	Map/Dir/Dist	City	State	Databases
37902	U003611091	2-471152	ANDREW JOHNSON BUILDING KNOX COUNTY SCHOOL DISTRICT	912 SOUTH GAY ST.	I, East, 1/8 - 1/4	KNOXVILLE	TN	HIST UST, UST
37902 37902	1004596753 1016134570	110004954032	KNOX COUNTY SCHOOL DISTRICT	912 SOUTH GAY STREET 912 SOUTH GAY STREET		KNOXVILLE KNOXVILLE	TN TN	FTTS FINDS
37902	U004165111	0.470074	KELSAN PRODUCTS CO KELSAN PRODUCTS CO	2103 2109 GRAND AVENUE		KNOXVILLE	TN	UST
37902 37902	U003610747 1000121461	2-470374 110004954041	TVA KNOXVILLE POWER STORE	2103 2109 GRAND AVENUE 2103-2109 GRAND AVENUE 124 GREENWAY DRIVE		KNÓXVILLE KNOXVILLE	TN TN	HIST UST RCRA-NonGen, FINDS
37902	U004162582		TVA GARAGE	4216 GREENWAY DRIVE 4216 GREENWAY DRIVE		KNOXVILLE	TN	LUST, UST
37902 37902	U002016131 1010037099	0-470699 110028248395	TVA GARAGE NW SECTOR HIGH SCHOOL			KNOXVILLE KNOXVILLE	TN TN	HIST ÚST FINDS
37902	1008230015	110020989974	NW SECTOR HIGH SCHOOL KNOXVILLE & HOLSTON RIVER RAILROAL	1530 HENLEY STREET	**	KNOXVILLE	TN	FINDS
37902 37902	1006811541 1016352635	110014438938 110039555629	KNOXVILLE & HOLSTON RIVER RAILROAL MORRIS AVENUE (ZONE 1)	401 HENLEY ST 918 HENLEY ST	21, NNW, 1/8 - 1/4	KNOXVILLE KNOXVILLE	TN TN	RCRA-NonGen, FINDS FINDS
37902	1012235554		FOUNDRY AREA (ŻONE 5B)	918 HENLEY ST	C, South, 0 - 1/8 C, South, 0 - 1/8	KNOXVILLE	TN	US BROWNFIELDS US BROWNFIELDS, FINDS
37902	1016352638	110039555665 110039555647	54 PROPERTIES	918 HENLEY ST 918 HENLEY ST	C, South, 0 - 1/8	KNOXVILLE	TN	US BROWNFIELDS, FINDS
37902 37902	1016352637 1016352641	110039555692	FOUNDRY AREA (ZONE 5B) CENTER CITY BUSINESS PARK (69 PROPI MORRIS AVENUE (ZONE 1)	918 HENLEY ST	C. South. 0 - 1/8	KNOXVILLE KNOXVILLE	TN TN	FINDS US BROWNFIELDS. FINDS
37902	1012235518		MORRIS AVENUE (ZONE 1)	918 HENLEY ST	C, South, 0 - 1/8 C, South, 0 - 1/8	KNOXVILLE	TN	US BROWNFIELDS, FINDS US BROWNFIELDS
37902 37902	1000919004 1000916556	110004999949 110004968250	KNOX KREATIONS INC SOUTHERN CARTAGE INC	114-116 W JACKSON 401 JACKSON AVENUE WEST 402 WEST JACKSON		KNOXVILLE KNOXVILLE	TN TN	RCRA-NonGen, FINDS RCRA-NonGen, FINDS
37902	1000918302	110004978132	BUILDING COMPNT MACHRY CO INC	402 WEST JACKSON		KNOXVILLE	TN	RCRA-NonGen, FINDS RCRA-NonGen, FINDS
37902 37902	U004165556 U003611128	2-471238	NORFOLK SOUTHERN RAILWAY CO. NORFOLK SOUTHERN RAILWAY CO. WALNUT STREET PARKING GARAGE	JACKSON AVENUE AND GAY ST.	**	KNOXVILLE KNOXVILLE	TN TN	UST HIST UST
37902	S116563011	2-47 1230	WALNUT STREET PARKING GARAGE	400 LOCUST STREET		KNOXVILLE	TN	NPDES
37902	U004162609	0.474445	GENERAL SERVICES ADMINISTRATION GENERAL SERVICES ADMINISTRATION	JACKSON AVENUE AND GAY ST. JACKSON AVENUE AND GAY ST. 400 LOCUST STREET 710 LOCUST ST. ROOM 101 710 LOCUST ST. ROOM 101 1618 LUNDY LANE	A, NNE, 0 - 1/8	KNOXVILLE	TN	UST
37902 37902	U003608621 1016278645	0-471115 110009311707		1618 LUNDY LANE	A, NNE, 0 - 1/8	KNOXVILLE KNOXVILLE	TN TN	HIST UST FINDS
37902	1000893445	TN0000590794	LUNDY LANE DRUM	1618 LUNDY LANE	**	KNOXVILLE	TN	CERCLIS
37902 37902	99618056 1000918288	110004978098	CENTRAL VETERINARY HOSPITAL	1618 LUNDY LANE 1618 LUNDY LANE LUVELL ROAD AT I40 1004 W MAIN ST 400 MAIN AVE 400 WEST MAIN ST 400 WEST MAIN ST 618 MAIN ST 618 W. MAIN ST 618 W. MAIN STREET 501 MAINSTREET FEDERAL COURT HOUS	20, SW, 1/8 - 1/4	KNOXVILLE KNOXVILLE	TN TN	ERNS RCRA-NonGen, FINDS
37902	U002016130	2-470535	PUBLIC BUILDING AUTHORITY	400 MAIN AVE	20, 011, 1/0 1/1	KNOXVILLE	TN	HIST UST, LUST, UST
37902 37902	1008183315 1010006007		KNOX COUNTY SCHOOL DISTRICT KNOX COUNTY SCHOOL DISTRICT	400 WEST MAIN ST		KNOXVILLE KNOXVILLE	TN TN	FTTS
37902	U004165060		BP STATION #24403	618 MAIN ST	B, SSE, 0 - 1/8	KNOXVILLE	TN	LUST. UST
37902 37902	U003610702 1008381725	2-470292 110022478200	BP STATION #24403 SACHCHIDANAND LODGING, LLC (KNOX F	618 MAIN ST.	B, SSE, 0 - 1/8	KNOXVILLE KNOXVILLE	TN TN	HIST ÚST FINDS
37902	1016991030	110022478200	SACHCHIDANAND LODGING, LLC (KNOX F	501 MAINSTREET FEDERAL COURT HOU	**	KNOXVILLE	TN	FINDS
37902	1016241681	110007852966	DIFTLERS JEWELERS THE LITTLE JOY CORP/VILLAGE CLEANER	503 MARKET ST		KNOXVILLE	TN	FINDS
37902 37902	1000276172 S116233482	110004964272	THE LITTLE JOY CORP/VILLAGE CLEANER	2811 MARTIN LITHER KING IR AVENIJE		KNOXVILLE KNOXVILLE	TN TN	RCRA-NonGen, FINDS
37902	U004165461	0.474045	LEECH'S 66	MAYNARDVILLE HIGHWAY MAYNARDVILLE HIGHWAY 15 MILES SOUTHWEST OF KINGSPOR NEW SPRANKLE BLDG NEW SPRANKLE BLDG	**	KNOXVILLE	TN	UST
37902 37902	U003611039 1000883028	2-471045 110007843824	LEECH'S 66 TVA PHIPPS BEND NUCLEAR PLANT	MAYNARDVILLE HIGHWAY 15 MII ES SOUTHWEST OF KINGSPOR	**	KNÓXVILLE KNOXVILLE	TN TN	HIST UST RCRA-NonGen, FINDS
37902	1000914520	TND000352195	TVA	NEW SPRANKLE BLDG	**	KNOXVILLE	TN	RCRA-NonGen
37902 37902	1016241048 1015672848	110007844413	TVA	NEW SPRANKLE BLDG 9129 OAK RIDGE HWY	**	KNOXVILLE KNOXVILLE	TN TN	FINDS
37902	1000917378	110004972753	P G C DENTAL LABORATORY	924 OAK AVENUE		KNOX\/II I F	TN	RCRA-NonGen, FINDS
37902 37902	S104780797 2009058748	2470495	PANTRY #379 PALESTINE LANE	924 OAK AVENUE 104 OLD MARYVILLE PIKE	**	KNOXVILLE KNOXVILLE	TN TN	RCRA-NonGen, FINDS LUST TRUST, LUST HMIRS
37902	1007297231		TVA POWER SERVICE CENTER	PALESTINE LANE RESERVATION RD PO BOX 1010	**	MUSCLE SHOALS	AL	FTTS
37902	1016241314	110007848017	TVA POWER SERVICE CENTER LOTSPEICH ROY N PUBG CO*	2895.93 N S01T31	**	KNOXVILLE	TN	FINDS
37902 37902	1000915010 1000915914	TND003384971 TND034692541	LOTSPEICH ROY N PUBG CO* DIFTLERS JEWELERS	2895.93 N S01T31 429 N S01T63	H, NNE, 1/8 - 1/4	KNOXVILLE KNOXVILLE	TN TN	RCRA-NonGen RCRA-NonGen
37902	S105695109	2471031	DIFTLERS JEWELERS KWIK FUEL #398	7405 STRAWBERRY PLAINS	,	KNOXVILLE	TN	LUST TRUST
37902	U002100001	2-471031	KWIK FUEL CENTER	7405 STRAWBERRY PLAINS PIKE		KNOXVILLE	TN	HIST UST, NPDES, LUST, UST
37902	S101135032	2-470700	TVA WEST TOWER GARAGE	400 W SUMMIT HILL DR	L, North, 1/4 - 1/2	KNOXVILLE	TN	HIST_LUST CO
37902 37902	1005481445 1004781804	TNW000000012 TN5640000035	TENNESSEE VALLEY AUTHORITY	400 WEST SUMMIT DRIVE	**	KNOXVILLE KNOXVILLE	TN TN	PADS RCRA-CESQG
37902	U003610902	2-470407	TVA KNOXVILLE OFFICE TOWERS TVA WEST TOWER GARAGE	400 WEST SUMMIT HILL DRIVE 400 WEST SUMMIT HILL DRIVE		KNOXVILLE	TN	HIST UST
37902	U004165138		TVA WEST TOWER GARAGE	400 WEST SUMMIT HILL DRIVE	L, North, 1/4 - 1/2	KNOXVILLE	TN	LUST, UST
37902 37902	1001126425 U003031877	2-471153	TENNESSEE VALLEY AUTHORITY RADISSON HOTEL KNOXVILLE	400 WEST SUMMIT HILL DRIVE, 17 401 SUMMITT HILL DRIVE		KNOXVILLE KNOXVILLE	TN TN	MLTS HIST UST
37902	U002099924	2-470815	WEIGEL'S# 37	411 EAST SUMMITT HILL DRIVE	**	KNOXVILLE	TN	HIST UST, UST
37902 37902	U004165012 U003610656	2-470217	FIRE DEPARTMENT HEADQUARTERS FIRE DEPARTMENT HEADQUARTERS	600 SUMMITT HILL 600 SUMMITT HILL	**	KNOXVILLE KNOXVILLE	TN TN	UST HIST UST
37902	1000917713	TND071525547	BLOOD ALLIANCE INC	22.4 N T06	J, North, 1/8 - 1/4	KNOXVILLE	TN	RCRA-NonGen
37902 37902	1016130456 1000918435	110004972735 110007867718	BLOOD ALLIANCE INC COFFEY DENTAL LABORATORY	22.4 N T06 172 N T50	**	KNOXVILLE KNOXVILLE	TN TN	FINDS RCRA-NonGen, FINDS
37902	1000914878	TND003376159	EAST TENNESSEE JLRS EXCNG INC	1063.4 N T63 Y Y Y		KNOXVILLE	TN	RCRA-NonGen
37902 37902	1016241260 1015724056	110007847312	EAST TENNESSEE JLRS EXCNG INC	1063.4 N T63 Y Y Y THIRD CREEK RD	**	KNOXVILLE KNOXVILLE	TN TN	FINDS
37 302	1010124000			THIND ONLER NO		MOAVILLL	1114	

ZIP	EDR-ID	Facility ID	Name	Address	Map/Dir/Dist	City	State	Databases
37902 37902	1000916246 U003608575	110004966555 0-470177	L & L MFG JEWELERS EVANS BUILDING	424 UNION AVENUE 524 UNION AVENUE	H, NNE, 1/8 - 1/4 F, North, 1/8 - 1/4	KNOXVILLE KNOXVILLE	TN TN	RCRA-NonGen, FINDS HIST UST
37902	U004162572	0 11 0 11 1	EVANS BUILDING	524 UNION AVENUE	F, North, 1/8 - 1/4	KNOXVILLE	TN	UST
37902	1000919120	110005000514	NATIONAL CREATION INC	301 VINE AVE		KNOXVILLE	TN	RCRA-NonGen, FINDS
37902 37902	1015402328 1015413997			301 WALL AVE 311 WALNUT ST		KNOXVILLE KNOXVILLE	TN TN	
37902	1000462192	110004954103	TVA LIBERTY BUILDING	415 WALNUT ST	J, North, 1/4 - 1/2	KNOXVILLE	TN	RCRA-NonGen, FINDS
37902	1000883127	110007847893	FIRST MANAGEMENT CORPORATION	920 WEST WALNUT STREET	16, ESE, 1/8 - 1/4	KNOXVILLE	TN	RCRA-NonGen, FINDS
37902 37902	1000918342 1000917374	110009447964 TND066707340	SERUM RESEARCH ASSOCIATES PLASMA ALLIANCE, INC.	520 WESTERN AVE 520 WESTERN AVENUE	J, North, 1/4 - 1/2 J, North, 1/4 - 1/2	KNOXVILLE KNOXVILLE	TN TN	RCRA-NonGen, FINDS RCRA-NonGen
37902	1000918366	110004978490	MEDIC INC	526 WESTERN AVE	J, North, 1/8 - 1/4	KNOXVILLE	TN	RCRA-NonGen, FINDS
37902	1000919338	110005001504	TRI-COUNTY NEWS	632 WESTERN AVE	**	KNOXVILLE	TN	RCRA-NonGen, FINDS
37915 37915	1009659954 1009699752	110027624756 110027623472	VEHICLE MAINTENANCE FACILITY KENTUCKY STREET GARAGE		**	KNOXVILLE KNOXVILLE	TN TN	FINDS FINDS
37915	1009657256	110027656098	EAST PORT ELEMENTARY		**	KNOXVILLE	TN	FINDS
37915	1009665194	110027655464	EFFICIENT ELECTRIC CO INC		**	KNOXVILLE	TN	FINDS
37915 37915	1009659384 1009660044	110027697151 110027648320	VOLUNTEER LANDING MARINA GENERAL TIRE INC		**	KNOXVILLE KNOXVILLE	TN TN	FINDS FINDS
37915	1009660747	110027702760	POLICE AND SAFETY BUILDING		**	KNOXVILLE	TN	FINDS
37915	1009699976	110027660029	KNOXVILLE UTILITIES BOARD		**	KNOXVILLE	TN	FINDS
37915 37915	1009655681 1009663902	110027616088 110027654250	SHERROD ELECTRIC CO INC LAY S MARKET INC		**	KNOXVILLE KNOXVILLE	TN TN	FINDS FINDS
37915	1009656568	110027608890	VACANT PROPERTY		**	MINOXVILLE	TN	FINDS
37915	1009765542	110027744190	MILLERS DISTRIBUTION CENTER		**	KNOXVILLE	TN	FINDS
37915 37915	1009773358 1009658279	110027756587 110027664203	MCKENRY PRODUCE ENGERT PLUMBING AND HEATING, INC.		**	KNOXVILLE KNOXVILLE	TN TN	FINDS FINDS
37915	1009657288	110027656891	KALTHOFF INC		**	KNOXVILLE	TN	FINDS
37915	1009660043	110027648286	GENERAL TIRE INC		**	KNOXVILLE	TN	FINDS
37915	1009657499	110027635762	DON PAYNE TRUCKING CO INC		**	KNOXVILLE	TN	FINDS
37915 37915	1009663900 1009701295	110027654232 110027707854	LAY S GARAGE STOP N GO MARKET		**	KNOXVILLE KNOXVILLE	TN TN	FINDS FINDS
37915	2012105295	110021101001	OTOT IT OO MATERIA		**	KNOXVILLE	TN	HMIRS
37915	1009697259	110027733825	I FRED ROGERS TRUCKING CO INC		**	KNOXVILLE	TN	FINDS
37915 37915	1009667785 1009699179	110027633746 110027623089	GREEN KELLER CAST METALS INC		**	KNOXVILLE KNOXVILLE	TN TN	FINDS FINDS
37915	1009698948	110027697650	M B WHITAKER WATER PLANT		**	KNOXVILLE	TN	FINDS
37915	1009695913	110027671419	DTN REAL ESTATE		**	KNOXVILLE	TN	FINDS
37915 37915	1009698382 1000914994	110027704955 TND003384088	FIRE STATION #4 QUALITY SHEET METAL WORKS	0 0 0 0	**	KNOXVILLE KNOXVILLE	TN TN	FINDS RCRA-NonGen
37915	S116233199	1110003304000	QUALITY SHEET METAL WORKS	2224 BARKER AVENUE		KNOXVILLE	TN	NONA-NONGEN
37915	S116233206			2244 BARKER AVENUE		KNOXVILLE	TN	
37915 37915	U002099768 U004165167	2-470458	MILLERS DISTRIBUTION CENTER MILLERS DISTRIBUTION CENTER	212 BELL ST. 212 BELL ST.		KNOXVILLE	TN TN	HIST UST UST
37915	S116234192		WILLERS DISTRIBUTION CENTER	515 BEN HUR AVENUE		KNOXVILLE KNOXVILLE	TN	031
37915	S116234196			516 BEN HUR AVENUE		KNOXVILLE	TN	
37915 37915	S116234334 S116234354			609 BEN HUR AVENUE 623 BEN HUR AVENUE		KNOXVILLE KNOXVILLE	TN TN	
37915	U004184221		EAST PORT ELEMENTARY	2036 EAST BETHEL AVENUE		KNOXVILLE	TN	HIST UST
37915	U001314503	2-470947	STOP N GO MARKET	2010 BROOKS AVENUE		KNOXVILLE	TN	HIST UST, LUST, UST
37915 37915	S117036269 S116233184		CAVALIER AVENUE STREAM RESTORATION	CAVALIER AVENUE BETWEEN ULSTER AV	**	KNOXVILLE KNOXVILLE	TN TN	NPDES
37915	S116233188			2200 CHESTER STREET 2209 CHESTER STREET		KNOXVILLE	TN	
37915	S111811611		KNOXVILLE STATION TRANSIT CENTER	301 E CHURCH AVENUE		KNOXVILLE	TN	NPDES
37915	U001314500 1015277682	2-470587	POLICE AND SAFETY BUILDING	800 EAST CHURCH ST. 1800 CRESTVIEW ST		KNOXVILLE	TN	HIST UST, UST
37915 37915	S116233035			1935 DANDRIDGE AVENUE		KNOXVILLE KNOXVILLE	TN TN	
37915	S111812311		1ST TEE ADDITION TO WILLIAMS CREEK (2351 DANDRIDGE AVENUE		KNOXVILLE	TN	NPDES
37915	U004184151	0.470460	DTN REAL ESTATE	400 GEORGIA 400 GEORGIA		KNOXVILLE KNOXVILLE	TN TN	HIST UST
37915 37915	U003610635 S116232213	2-470160	DTN REAL ESTATE	1031 GRONER DRIVE		KNOXVILLE	TN	HIST UST
37915	S116233068			201 HALL OF FAME DRIVE		KNOXVILLE	TN	
37915	1004782392	110004993614	FIRST IMAGE MANAGEMENT COMPANY	900 EAST HILL AVENUE		KNOXVILLE	TN	RCRA-CESQG, FINDS
37915 37915	S116232821 1004782705	110005004930	KUB, FLEMING CENTER	1616 IROQUOIS STREET 1003 EAST JACKSON AVENUE		KNOXVILLE KNOXVILLE	TN TN	RCRA-CESQG, FINDS
37915	U003610746	2-470372	KELLER CAST METALS INC	1010 EAST JACKSON AVENUE		KNOXVILLE	TN	HIST UST
37915	U004165110	440000005005	KELLER CAST METALS INC	1010 EAST JACKSON AVENUE		KNOXVILLE	TN	UST
37915 37915	1012093230 1008221862	110038805807 110022435499	KELLER CAST METTALS TDOT, JACKSON AVENUE RIGHT-OF-WAY	1010 EAST JACKSON ST 301 EAST JACKSON AVENUE		KNOXVILLE KNOXVILLE	TN TN	FINDS FINDS
37915	1008375257	TNR000020586	TDOT, JACKSON AVENUE RIGHT-OF-WAY	301 EAST JACKSON AVENUE		KNOXVILLE	TN	RCRA-NonGen
37915	1004596717	110011927139	VENTURETECH INC	317 E. JACKSON AVE		KNOXVILLE	TN	FINDS
37915	S107860583		ROAD PRODUCTS CORPORATION	329 E. JACKSON AVENUE		KNOXVILLE	TN	NPDES

ZIP	EDR-ID	Facility ID	Name	Address	Map/Dir/Dist	City	State	Databases
37915	S101135013	2-470427 2-470427	LAY'S GARAGE LAY'S GARAGE	400 E JACKSON AVE		KNOXVILLE KNOXVILLE	TN TN	HIST_LUST CO, LUST HIST UST
37915 37915	U003610782 U004165150	2-470427	LAY'S GARAGE LAY'S GARAGE	400 EAST JACKSON AVENUE 400 EAST JACKSON AVENUE		KNOXVILLE	TN TN	UST
37915	1004597399	110001856803	LAY PACKING CO. INC.	400 EAST JACKSON AVENUE		KNOXVILLE	TN	FINDS
37915	S106706438	2470427	LAY PACKING COMPANY, INC.	400 EAST JACKSON AVENUE 400 EAST JACKSON AVENUE		KNOXVILLE	TN	LUST TRUST, NPDES
37915	1000138895	110009448017	CAR-GO REMANUFACTURED PRODUCTS	401 E JACKSON AVE 622 EAST JACKSON AVENUE 622 EAST JACKSON AVENUE		KNOXVILLE	TN	RCRA-NonGen, FINDS
37915 37915	U003610783 U004165151	2-470428	LAY'S MARKET INC LAY'S MARKET INC	622 EAST JACKSON AVENUE		KNOXVILLE KNOXVILLE	TN TN	HIST UST UST
37915	S116234341		LAT O WARRET INO	614 JESSAMINE STREET		KNOXVILLE	TN	001
37915	S116232409			117 SOUTH KELLER STREET 119 SOUTH KELLER STREET		KNOXVILLE	TN	
37915	S116232430		KENTHOW STREET CARAGE	119 SOUTH KELLER STREET		KNOXVILLE	TN	LICT
37915 37915	U004165564 U003733169	2-471272	KENTUCKY STREET GARAGE KENTUCKY STREET GARAGE	101 KENTUCKY ST.		KNOXVILLE KNOXVILLE	TN TN	UST HIST UST
37915	1014908903	110043768615	KUB, EQUIPMENT CONTROL CENTER	101 KENTUCKY ST. 101 KENTUCKY STREET		KNOXVILLE	ŤŇ	FINDS
37915	1016278652	110009311887	KELLER FOUNDRY AKA MIKE'S FOUNDRY	112 KENTUCKY STREET		KNOXVILLE	TN	FINDS
37915	U004165141	0.470440	KNOXVILLE UTILITIES BOARD	207 KENTUCKY ST.		KNOXVILLE	TN	LUST, UST
37915 37915	U003610775 1001203651	2-470413 TNR000004317	KNOXVILLE UTILITIES BOARD KNOXVILLE UTILITIES BOARD	207 KENTUCKY ST. 207 KENTUCKY STREET		KNÖXVILLE KNOXVILLE	TN TN	HIST ÚST LUST TRUST, RCRA-CESQG
37915	S111804500	11NKUUUUU4317	TEXACO BULK STORAGE TERMINAL	KNOXVILLE	**	KNOXVILLE	TN	NPDES
37915	S116232949		12/0/00 2021 010/0/02 12/11/11/02	1800 LAURANS AVENUE		KNOXVILLE	TN	526
37915	S116233038			1940 LINDEN AVENUE		KNOXVILLE	TN	
37915	U004165013	0.470040	FIRE STATION 4	2300 LINDEN AVENUE 2300 LINDEN AVENUE		KNOXVILLE KNOXVILLE	TN	UST
37915 37915	U003610657 S116233031	2-470219	FIRE STATION #4	1927 MARTIN LUTHER KING JR. BLVD.		KNOXVILLE	TN TN	HIST UST
37915	1015346382			2313 MARTIN LUTHER KING JR AVE		KNOXVILLE	TN	
37915	U004184236		VACANT PROPERTY	2314 MARTIN LUTHER KING BLVD.	**	KNOXVILLE	TN	UST
37915	U003611108	2-471184	VACANT PROPERTY	2314 MARTIN LUTHER KING BLVD.		KNOXVILLE	TN	HIST UST
37915 37915	S107460487 1016133736	2479037 110002106729	FORMER SUPERTEST KNOX PLATING WORKS INC.	2315 MARTIN LUTHER KING AVENUE 2327 MARTIN LUTHER KING BLVD.	**	KNOXVILLE KNOXVILLE	TN TN	LUST ICIS, FINDS
37915	1000883113	TND003374014	KNOX PLATING WORKS	2327 MARTIN LUTHER KING JR. AV		KNOXVILLE	TN	RCRA-CESQG
37915	U004066448	2471464	HARVEST PLAZA	2410 MARTIN LUTHER KING, JR. AVENUE		KNOXVILLE	TN	UST
37915	1015356141		01/50000 5/ 5070/0 00 11/0	2417 MARTIN LUTHER KING JR AVE		KNOXVILLE	TN	
37915 37915	U004165265	2.470612	SHERROD ELECTRIC CO INC SHERROD ELECTRIC CO INC	2429 MARTIN LUTHER KING JR. AVENUE		KNOXVILLE KNOXVILLE	TN TN	UST HIST UST
37915	U003610877 1015027117	2-470613	SHERROD ELECTRIC CO INC	2429 MARTIN LUTHER KING JR. AVENUE 2461 MARTIN LUTHER KING JR AVE		KNOXVILLE	TN	HIST 031
37915	U004165410		EFFICIENT ELECTRIC CO INC	1104 MCCALLA AVE		KNOXVILLE	TN	LUST, UST
37915	U003610999	2-470944	EFFICIENT ELECTRIC CO	1104 MCCALLA AVE 1600 MCCALLA AVE		KNOXVILLE	TN	HIST UST, LUST TRUST
37915 37915	1015252337 U003610693	2-470266	GENERAL TIRE INC	1600 MCCALLA AVE 1600 MCCALLA AVENUE		KNÖXVILLE KNOXVILLE	TN TN	HIST UST
37915	U003970490	2-470267	GENERAL TIRE INC	1600 MCCALLA AVENUE		KNOXVILLE	TN	HIST UST
37915	U004165048		GENERAL TIRE INC	1600 MCCALLA AVENUE 1600 MCCALLA AVENUE		KNOXVILLE	TN	UST
37915	1015252832	0.470740	VELUCI E MAINTENIANIOE EAGULEV	1601 MCCALLA AVE		KNOXVILLE	TN	
37915 37915	U003608586 S107460828	0-470719 K479069	VEHICLE MAINTENANCE FACILITY KNOXVILLE VMF	1601 MCCALLA AVENUE 1601 MCCALLA AVENUE		KNOXVILLE KNOXVILLE	TN TN	HIST UST NPDES
37915	U004162584	1147 3003	VEHICLE MAINTENANCE FACILITY	1601 MCCALLA AVENUE		KNOXVILLE	TN	LUST, UST
37915	1015267770			1710 MCCALLA AVE 2243 MCCALLA AVE		KNOXVILLE	TN	
37915	1000195425	110004981672	HOPE BATTERY SHOP	2243 MCCALLA AVE	**	KNOXVILLE	TN	RCRA-NonGen, FINDS
37915 37915	S116233509		EASTPORT SENIOR LIVING APARTMENTS	2900 MCCALLA AVENUE 549 MCCONNELL STREET		KNOXVILLE KNOXVILLE	TN TN	NPDES
37915	S111812156 1000439418	TND034699587	KNOXVILLE BUMPER EXCHANGE INC	2216 MOHAWK AVE		KNOXVILLE	TN	CERCLIS-NFRAP, RCRA-NonGen
37915	1016128387	110004964254	KNOXVILLE BUMPER EXCHANGE	2216 MOHAWK AVENUE		KNOXVILLE	TN	FINDS
37915	1000883874	110004992580	KNOX UTILITIES BOARD WATER BUREAU	5275 OAK HILL LANE		KNOXVILLE	TN	RCRA-NonGen, FINDS
37915 37915	U002100014 2008891355	2-471059	ENGERT PLUMBING & HEATING INC	1715 RIVERSIDE DRIVE 1740 RIVERSIDE DRIVE		KNOXVILLE KNOXVILLE	TN TN	HIST UST, LUST, UST ERNS
37915	1014837106	110041153587	GENERAL SHALE PRODUCTS CORPORAT	1740 RIVERSIDE DRIVE		KNOXVII I F	TN	FINDS
37915	S101135058	2-471049	DON PAYNE TRUCKING CO INC	1746 RIVERSIDE DR		KNOXVILLE	TN	HIST LUST CO
37915	U004165467		I FRED ROGERS TRUCKING CO INC	1746 RIVERSIDE DRIVE		KNOXVILLE	TN	LUST, UST
37915 37915	U003611047 S107859319	2-471055	I FRED ROGERS TRUCKING CO INC DON PAYNE TRUCKING COMPANY	1746 RIVERSIDE DRIVE 1749 RIVERSIDE DR		KNOXVILLE KNOXVILLE	TN TN	HIST UST NPDES
37915	1017264951	110052319264	KNOXVILLE UTILITIES BOARD-KUB-MARK	2000 RIVERSIDE DR		KNOXVILLE	TN	FINDS
37915	1011829235		KNOXVILLE UTILITIES BOARD - MARK B. V	2000 RIVERSIDE DRIVE		KNOXVILLE	TN	RMP
37915	1004782610	110032754552	KUB, MARK B. WHITAKER WATER PLANT	2000 RIVERSIDE DRIVE		KNOXVILLE	TN	RCRA-CESQG, FINDS
37915 37915	1016171476 1011830779		MARK B. WHITAKER WATER TREATMENT MARK B. WHITAKER WATER TREATMENT	2000 RIVERSIDE DRIVE 2000 RIVERSIDE DRIVE		KNOXVILLE KNOXVILLE	TN TN	RMP RMP
37915	S108321843	200200-1349	MARK B. WHITAKER WATER TREATMENT	2000 RIVERSIDE DRIVE 2000 RIVERSIDE DRIVE		KNOXVILLE	TN	NPDES, SPILLS
37915	U004184176	_00_00 1010	M B WHITAKER WATER PLANT	2000 RIVERSIDE DRIVE		KNOXVILLE	TN	HIST UST
37915	1000127385	110004988639	JOE PARROTT SCREEN PRINTING, INC.	2007 RIVERSIDE DRIVE		KNOXVILLE	TN	RCRA-NonGen, FINDS
37915 37915	S116232970 1000914929	110007047645	COLEMAN WILLIAM R	1823 ROSEDALE AVENUE 2455 S01T50T66T18		KNOXVILLE KNOXVILLE	TN TN	PCPA NonGon FINIDS
37915	S116233032	110007847615	COLLIVIAIN WILLIAWI K	1929 SAXTON AVENUE		KNOXVILLE	TN	RCRA-NonGen, FINDS
37915	S116233617			3114 SHIELDS AVENUE SOUTHEAST		KNOXVILLE	ŤŇ	

ZIP	EDR-ID	Facility ID	Name	Address	Map/Dir/Dist	City	State	Databases
37915 37915 37915 37915 37915 37915 37915 37915 37915 37915 37915 37916 37916 37916 37916 37916 37916 37916 37916 37916	\$116234160 \$116233061 U004184201 1007995362 U004184226 2004726323 U004165558 U003378310 U003610741 U004165106 1000918978 1015477361 2003708220 U004165164 U003610798 10096656171 1009669092 1009699440 1009783083 1009657268 1009773311 1009698404 1009698404 1009698404 1009698404 1009698404	110020797440 2-471250 2-470362 110004999789 2-470455 110027619566 110027658853 110027674899 110027755686 110027755686 1100277556804 110027751877 110027705222 110027702029	GREEN GREEN MAGNET MATH AND SCIENCE AC VINE MIDDLE VOLUNTEER LANDING MARINA VOLUNTEER LANDING MARINA KALTHOFF INC KALTHOFF INC J & J MACHINE TOOL CO MCKENRY PRODUCE MCKENRY PRODUCE SIGNAL MOUNTAIN CEMENT EXXON FLEMING - KNOXVILLE FACILITY BP MART EAST TENNESSEE CHILDREN S HOSPITA PILOT OIL #244 FIRE STATION #9 NEEL S WHOLESALE PRODUCE, INC.	500 SURREY ROAD 200 TOWN VIEW DRIVE 800 TOWNVIEW DRIVE 800 TOWNVIEW DRIVE 800 TOWNVIEW PLACE 1401 VINE AVENUE 956 VOLUNTEER LANDING LANE 956 VOLUNTEER LANDING LANE 956 VOLUNTEER LANDING MARINA 1010 WILDER PLACE 1010 WILDER PLACE 1220 WILLOW ST 409 WILLOW AVE 707 WILLOW AVE 717 WILLOW AVENUE 717 WILLOW AVENUE	** ** ** ** ** ** ** ** ** **	KNOXVILLE	TX	HIST UST FINDS HIST UST ERNS UST HIST UST, LUST HIST UST, LUST UST RCRA-NonGen, FINDS ERNS UST HIST UST FINDS
37916 37916 37916 37916 37916 37916 37916 37916 37916 37916 37916 37916 37916 37916 37916 37916 37916	1009698997 10096593638 1009653638 1009653639 953055471 2014011736 953055470 1009770918 1009664859 1009783133 U004184158 \$107460288 100915804 \$116232695 1006280442 1000918647	11002775060 1100276608480 110027608480 110027608532 110027608532 110027750672 110027764907 2470505 110004955102 110004963406 110011584115 2-471134	FAVORITE MARKET #411 WHITE REALTY AND SERVICE CORP FT SANDERS EDUCATNL DEV CTR FT. SANDERS REGIONAL MEDICAL CENTI SEABOARD SYSTEM RR NEELY TRUCKING INC NEYLAND DR CONCRETE PLANT FT SANDERS EDUCATNL DEV CTR FLEMING COMPANIES, INC. BIO-TECHNIQUES INC CHATTANOOGA WN CLINIC INC CASCADE WATER TREATMENT INC FT SANDERS REGIONAL MEDICAL CNTR	501 SOUTH 21ST ST. 2121 & 2245 STEPHENSON DRIVE 1300 BRIDGE AVE 1501 WEST CLINCH 1504 CLINCH AVENUE 1715 WEST CLINCH ST. 1901 CLINCH AVENUE	** ** ** ** ** ** ** ** ** ** ** **	KNOXVILLE	TN	FINDS FINDS FINDS FINDS FINDS ERNS HMIRS ERNS FINDS FINDS FINDS FINDS FINDS FINDS HIST UST LUST RCRA-NonGen, FINDS RCRA-NonGen, FINDS FINDS HIST UST, LUST, SPILLS, UST
37916 37916 37916 37916 37916 37916 37916 37916 37916 37916 37916 37916 37916 37916	1016131734 S101135063 1000917951 1010415808 1016130805 1000917902 U003416479 1000917716 S111812573 1000914886 1016242119 1000916684 1015007994 1015306007 U003610701	110001856787 2-471134 TND987766995 TND074909482 110004975018 110004975732 2-471252 110004974724 110004957208 110007858602 TND055580401	FORT SANDERS REGIONAL MEDICAL CENFT SANDERS REGIONAL MEDICAL CNTR FORT SANDERS REGIONAL MEDICAL CENFORT SANDERS PRESBYTN HOSP INC FORT SANDERS PRESBYTN HOSP INC EAST TENNESSEE CHILDRENS HOSP*EAST TENNESSEE CHILDREN'S HOSPITAL VOLUNTEER MEDICAL CLINIC INC UNIVERSITY OF TENNESSEE-RESIDENCE SNAPVENT COCLOUD 9 INC CLOUD 9 INC	1901 CLINCH AVENUE 1901 W CLINCH AVE 1901 WEST CLINCH AVE 1901-1909 W CLINCH AVE 1901-1909 W CLINCH AVE 2018 CLINCH AVE 2018 CLINCH AVE 2018 CLINCH AVENUE 313 CONCORD STREET NORTHEAST CORNER OF THE INTERSEC 1014 W CUMBERLAND 1815-1/2 CUMBERLAND AVE 1842 CUMBERLAND AVE 2010 CUMBERLAND AVE 2010 CUMBERLAND AVE	** **	KNOXVILLE	TN T	FINDS HIST LUST CO RCRĀInfo-LOG RCRA-NonGen FINDS RCRA-NonGen, FINDS HIST UST, UST RCRA-NonGen, FINDS NPDES RCRA-NonGen, FINDS FINDS RCRA-NonGen HIST UST, LUST TRUST, LUST, LUST TRUST, LUST, UST
37916 37916 37916 37916 37916 37916 37916	U004165355 S101135041 U002099655 1000462094 1015335395 U003158678 U002099910	2-470764 2470194 110004992018 2-470194 2-470787	FAVORITE MARKET 411 FAVORITE MARKET #411 BIG ORANGE EXXON #50878 EXXON U.S.A. #50878 EXXON PILOT CORPORATION 244	2123 CUMBERLAND AVENUE 2133 CUMBERLAND AVE 2201 CUMBERLAND AVE 2201 CUMBERLAND AVENUE 2211 CUMBERLAND AVE 2211 CUMBERLAND AVENUE 2218 CUMBERLAND AVENUE		KNOXVILLE KNOXVILLE KNOXVILLE KNOXVILLE KNOXVILLE KNOXVILLE KNOXVILLE	TN TN TN TN TN TN	LUST, UST HIST_LUST CO LUST TRUST, LUST RCRA-NonGen, FINDS HIST UST, UST HIST UST, LUST TRUST,
37916 37916 37916 37916 37916	1015336798 1016241273 1015336048 U002100007 1001203641	110007847465 2-471044 110005004850	FLYNN FINISHES INC NEEL'S WHOLESALE PRODUCE INC ZLB PLASMA	2221 CUMBERLAND AVE 1105 FOREST AVE 2218 FOREST AVE 2308 FOREST AVE 1616 GRAND AVENUE		KNOXVILLE KNOXVILLE KNOXVILLE KNOXVILLE	TN TN TN TN	LUST, SPILLS, UST FINDS HIST UST, LUST TRUST, VCP, LUST, UST RCRA-NonGen, FINDS

ZIP	EDR-ID	Facility ID	Name	Address	Map/Dir/Dist	City	State	Databases
37916 37916 37916 37916 37916 37916 37916 37916 37916 37916 37916	U004165344 U003610947 U004165177 U003610806 U003610606 U0036106062 U004165018 1000917948 1007128321 1016307468 1000914898 U002016353	2-470741 2-470472 2-470224 110004975992 110015739165 TND003377322 2-470788	WHITE REALTY AND SERVICE CORP WHITE REALTY AND SERVICE CORP NEELY TRUCKING INC NEELY TRUCKING INC FIRE STATION #9 FIRE STATION 9 KNOXVILLE HEALTH CARE CENTER,LTD. FIELDIN & ROTHERMEL PROPERTIES FIELDIN & ROTHERMEL PROPERTIES FLYNN FINISHES INC PILOT OIL #248	2015 GRAND AVENUE 2015 GRAND AVENUE 2209 GRAND AVENUE 2209 GRAND AVENUE 1625 HIGHLAND AVENUE 1625 HIGHLAND AVENUE 2120 HIGHLAND AVENUE 2329 HIGHLAND AVE. 2329 HIGHLAND AVENUE 2329 HIGHLAND AVENUE 18OPROPANOL 5.0 METHYL ETHYL 8311 KINGSTON PIKE		KNOXVILLE	TN TN TN TN TN TN TN TN TN TN	UST HIST UST LUST, UST HIST UST, LUST TRUST HIST UST UST RCRA-NonGen, FINDS FTTS FINDS RCRA-NonGen HIST UST, LUST TRUST,
37916 37917 37917	U003608620 \$101135021 \$107460285 \$1077859570 \$113873474 \$107859844 1016171475 1011829233 \$107859846 101182933 \$107859846 1011829431 1008930615 1000919008 1017427098 U004165178 U003610807 1004598153 U003610879 U004165267 \$111812323 100091755 1000914955 1000914955 1000914955 10009161659 U004165199 U004165199 U004165253 U0041465199 U004165253 U004145561 1016046655 U004165253 U0041455253 U0041455253 U0041455253 U001314519 \$107861284 1001120920 1016203846 100922282 1015750464 1005882434 100917093 1009659522 1009677617 1009666672 100970407 10096659820 10096998980 10096699880 10096699880 10096699880 10096699880 10096699881 10096699881 10096699881 10096699880 10096699881 10096699881	0-471099 2-470498 2470498 2470498 2470498 2470498 110022940013 110009492307 37916NYLND22 2-470473 110001858776 2-470616 110004957734 110004975867 TNR000011551 110054862626 2-470505 110004965912 110032660831 TNR000024901 110008134198 110057193095 2-470598 TNR0000000828 110005002950 110008124591 TND982146573 11001719268 110007719268 110007792695 110027724256 1100277656668 1100277656668 1100277644912 1100277625069 110027724256 1100277631524 110027625782 110027764498 110027625782 1100277724143 1100277774112	GIBBS RESIDENCE HALL THE PANTRY #228 THE PANTRY #228 THE PANTRY #228 FOURTH CREEK WWTP FORKS OF THE RIVER WWTP KUB- KUWAHEE STP KUWAHEE WASTEWATER TREATMENT PI KNOXVILLE UTILITIES BOARD - KUWAHEE KUWAHEE WWSTEWATER TREATMENT PI KNOXVILLE UTILITIES BOARD KUWAHEE KUWAHEE WASTEWATER TREATMENT PI KNOXVILLE UTILITIES BOARD KUWAHEE KUB, KUWAHEE WASTEWATER TREATME READY MIX USA LLC - NEYLAND DRIVE PI NEYLAND DR CONCRETE PLANT BUZZI UNICEM USA KNOXVILLE DISTRIBL SIGNAL MOUNTAIN CEMENT SIGNAL MOUNTAIN CEMENT VET MED HOSPITAL ADDITION & RENOVA GRAFFIX CARROLLS MACHINE SHOP EAST TN CHLD REHABILITATN CTR UNIVERSITY OF TENNESSEE, GRAPHIC A UNIVERSITY OF TENNESSEE, GRAPHIC A FLEMING - KNOXVILLE FACILITY COLE PRINTING & THESIS SV INC INNOVATIVE PATHOLOGY SERVICES, PLI UNIVERSITY OF TENNESSEE (STOKELY A CSX TRANSPORTATION, INC KNOXVILL SEABOARD SYSTEM RR SEABOARD SYSTEM RR TRANSFLO TERMINAL SERVICES, INC. (KI FIRST RECOVERY A DIVISION OF ECOGA CSX TRANSPORTATION, INC., KNOXVILLE CSX TRANSPORTATION, INC. CHECK MONTOR CHECK TOTAL TOTAL TRANSMITTER BLDG. CALERT AUTO TRANSMISSION SERVICE	1311 LAKE LOUDON BLVD. LOVELL RD & MCBRIDE LOVELL RD & MCBRIDE LOVELL RD & MCBRIDE LANE 1500 LYONS BEND ROAD 5150 NATIONAL DRIVE 2015 NEYLAND DR. 2015 NEYLAND DRIVE 2016 NEYLAND DRIVE 2200 NEYLAND DRIVE 2200 NEYLAND DRIVE 2318 NEYLAND DRIVE 2318 NEYLAND DRIVE 2318 NEYLAND DRIVE 2408 RIVER LANE 1328 N S01T50 111 17TH ST SW 302 10TH ST 610 21ST ST SW 2021 STEPHENSON DRIVE 2121 STEPHENSON DRIVE	** **	KNOXVILLE		LUST, UST HIST UST, NPDES HIST_LUST CO LUST NPDES NPDES NPDES NPDES RMP RMP RMP NPDES RMP ICIS, FINDS RCRA-CESQG, FINDS TRIS UST HIST UST, NPDES FINDS HIST UST, UST NPDES, LUST, UST NPDES, LUST, UST NPDES, CRA-NonGen, FINDS RCRA-NonGen, FINDS RCRA-NonGen, FINDS RCRA-NonGen, FINDS RCRA-NonGen, FINDS RCRA-NonGen, FINDS FINDS LUST HIST UST RCRA-NonGen, FINDS FINDS RCRA-NonGen, FINDS RCRA-NonGen, FINDS RCRA-NonGen, FINDS RCRA-NonGen, FINDS RCRA-NonGen, FINDS FINDS RCRA-NonGen FINDS FINDS RCRA-NonGen FINDS
37917 37917 37917	1009774150 1009668588 1009694466	110027777412 110027680114 110027618969	ALERT AUTO TRANSMISSION SERVICE PRIDE OIL CO STA # 1 TENNESSEE ROOFING CORP		** **	KNOXVILLE KNOXVILLE KNOXVILLE	TN TN TN	FINDS FINDS FINDS

ZIP	EDR-ID	Facility ID	Name	Address	Map/Dir/Dist	City	State	Databases
37917	1009659452 1009697285	110027622115 110027734824	DEL-AIR SERVICE CO.		** **	KNOXVILLE	TN	FINDS
37917 37917	1009697285	110027734824 110027643806	KNOX CO. HIGHWAY AND PUBLIC WORKS FIRE STATION #11		**	KNÖXVILLE KNOXVILLE	TN TN	FINDS FINDS
37917	1009696369	110027649864	KENJO #11		**	KNOXVILLE	TN	FINDS
37917	1009698115 1009696369 1009661259	110027678341	WASHINGTON PIKE SERVICE CENTER		**	KNOXVILLE	TN	FINDS
37917 37917	1009696396	110027650236	KENJO #32 W H REED		**	KNÖXVILLE KNOXVILLE	TN TN	FINDS FINDS
37917	1009692136	110027636266 110027699024 110027626102	LOWE S HOME CENTER		**	KNOXVILLE	ŤŇ	FINDS
37917	1009696396 1009659659 1009692136 100969234	110027693832	HACKNEY AMOCO #115		**	KNOXVILLE KNOXVILLE KNOXVILLE	TN	FINDS
37917 37917	952905621	110027715033	FAVORITE MARKET #409		**	KNOXVILLE KNOXVII I F	TN TN	ERNS FINDS
37917	1009698996 1009692871 1009694552 1009664365 1009768566 1009692156 1009656727 1009661097 1009784447 1009695091 1009667675 1009738670 1009787065	110027715033 110027735306 110027633728	KNOXVILLE DISTRICT, WASTE CONNECTI		**	KNOXVILLE KNOXVILLE	TN	FINDS
37917	1009694552	110027633728	THE WHITE LILY FOODS CO MUSIC HOUSE KEYBOARDS INC		**	KNOXVILLE	TN	FINDS
37917 37917	1009664365	110027686047	PILOT #119		**	KNOXVILLE KNOXVILLE	TN TN	FINDS FINDS
37917 37917	1009692156	110027749998 110027626683 110027610681	MAGNOLIA SERVICE STATION SOUTHERN FOUNDRY SUPPLY INC		**	KNOXVILLE KNOXVILLE	TN	FINDS
37917	1009656727	110027610681	SOUTHERN FOUNDRY SUPPLY INC		**	KNOXVILLE	TN	FINDS
37917 37917	1009661097 1009784447	110027631828 110027756943 110027628663	CITY AUTO GLASS BLOUNT AVENUE		**	KNOXVILLE	TN TN	FINDS FINDS
37917	1009695091	110027628663	TEXACO		**	KNOXVILLE	TN	FINDS
37917	1009667675	110027708997 110027727208	HUBER S CAR WASH		**	KNOXVILLE	TN	FINDS
37917 37917	1009738670	110027727208	ROSE MORTUARY INC SAFETY-KLEEN CORP (3-080-01)		**	KNOXVILLE KNOXVILLE	TN TN	FINDS FINDS
37917	1009766297	110027758790 110027758226 110027747623 110027759842	R O DEADERICK SR		**	KNOXVILLE KNOXVILLE	TN	FINDS
37917	1009697397	110027747623	R O DEADERICK SR (FORMERLY) MOULTON S AMOCO BROADWAY CENTER PARTNERSHIP		**	KNOXVILLE	TN	FINDS
37917 37917	1009781754	110027759642	KNOXVILLE TRANSPORTATN ATHRTY		**	KNÖXVILLE KNOXVILLE	TN TN	FINDS FINDS
37917	1009672877	110027659923 110027730427 110027642184 110027644468 110027750397 110027678500	TN. DEPT. OF CONSV/DIV OF FOR LINCOLN PARK ELEMENTARY		**	KNOXVILLE KNOXVILLE	TN	FINDS
37917	1009662918	110027642184	LINCOLN PARK ELEMENTARY		**	KNOXVILLE	TN	FINDS
37917 37917	1009659511	110027644468	JOHNNY CHEVRON PETTY S ROAD SIDE MARKET		**	KNÖXVILLE KNOXVILLE	TN TN	FINDS FINDS
37917	1009661262	110027678500	GREYHOUND LINES INC		**	KNOXVILLE	TN	FINDS
37917	1009654682	110027606543	WESTHILLS C.O GLC #81257		**	KNOXVILLE	TN	FINDS
37917 37917	1009699961	110027606543 110027659754 110027621027	GREYHOUND LINES INC WESTHILLS C.O GLC #81257 KNOXVILLE NATIONAL CEMETERY STANDARD GLASS AND SUPPLY CO INC		**	KNOXVILLE KNOXVILLE KNOXVILLE	TN TN	FINDS FINDS
37917	1009773651	110027783441	SERVICE PUMP CO INC COSTER SHOP		**	KNOXVILLE KNOXVILLE	TN	FINDS
37917 37917	1009787065 1009766297 1009697397 1009697397 1009672877 1009672877 1009662918 1009659511 1009659611 1009659462 1009659462 1009659462 1009659462 100965940 100965940 1009769583 1009769583 1009769583 1009697287	110027783441 110027699550 110027613161	COSTER SHOP		**	KNOXVILLE	TN TN	FINDS FINDS
37917	1009656967	110027613161	ČHEVROŇ QUICK MART SANITARY LAUNDRY AND DRY CLG CO		**	KNOXVILLE KNOXVILLE	TN	FINDS
37917	1009769583	110027746278 110027729304 110027734897	COX MOTORS		**	KNOXVILLE KNOXVILLE KNOXVILLE	TN	FINDS
37917 37917	1009697287 1009698402 1009662429 1009662429 1009660991 100966097 1009659749 1009765485 1009697289 100977295 1009698362 100978477 1009698362 1009774725	110027734897	KNOX-TENN RENTAL CO. FIRE STATION #8		**	KNOXVILLE	TN TN	FINDS FINDS
37917	1009696402	110027705160 110027715818 110027735182 110027652680 110027687331	HOLY GHOST CHURCH		**	KNÖXVILLE KNOXVILLE	TN	FINDS
37917	1009692866	110027735182	HOLY GHOST CHURCH KNOXVILLE CATHOLIC HIGH SCHOOL		**	KNOXVILLE	TN	FINDS
37917 37917	1009660590	110027652680	THE BAILEY CO.		**	KNOXVILLE KNOXVILLE	TN TN	FINDS FINDS
37917	1009660674	110027675629	CONVENIENT FOOD MART #448 GRAY HODGES CORP		**	KNOXVILLE	TN	FINDS
37917	1009659749	110027675629 110027645715 110027735912 110027735912	EAGLE DISTRIBUTING CO		**	KNÖXVILLE KNOXVILLE	<u>TN</u>	FINDS
37917 37917	1009765485	110027735912	DANIEL A ROBINSON PARK CITY EXXON 56170		**	KNOXVILLE KNOXVILLE	TN TN	FINDS FINDS
37917	1009697289	110027030733	KNOXVILLE		**	KNOXVILLE	TN	FINDS
37917	1009772954	110027734968 110027777074 110027684478 110027764006 110027696438 110027774834	AKERS MOVING AND STORAGE CO HARB S RUG CLEANING CO INC		**	KNOXVILLE KNOXVILLE KNOXVILLE	TN	FINDS
37917 37917	1009696532	110027684478	NORTH HILLS AMOCO		**	KNOXVILLE	TN TN	FINDS FINDS
37917	1009780477	110027704000	KMART #4033		**	KNÖXVILLE KNOXVILLE	TN	FINDS
37917	1009774726	110027774834	KMART #4033 BROOKS DRY CLEANERS PENSKE TRUCK LEASING CO., LP HUBER S CAR WASH INC MERITA BAKERY		**	KNOXVILLE	TN	FINDS
37917 37917	1009770255 1009667677 1009771123	110027743388 110027709031 110027773648	PENSKE TRUCK LEASING CO., LP		**	KNOXVILLE KNOXVILLE KNOXVILLE	TN TN	FINDS FINDS
37917	1009007077	110027773648	MERITA BAKERY		**	KNOXVILLE	ŤŇ	FINDS
37917	1009657394	110027680622	WHITTLE SPRINGS MIDDLE		**	KNOXVILLE	TN	FINDS
37917 37917	1009659860 1009655976	110027669850 110027603029	HERMITAGE CONCRETE PIPE CO CHARLIE AUTO REPAIR		**	KNOXVILLE KNOXVILLE	TN TN	FINDS FINDS
37917	1009772877	110027771757	S AND M SUPPLY CO		**	KNOXVILLE	TN	FINDS
37917	1009771265	110027782825	BILTMORE DAIRY FARMS INC		**	KNOXVILLE	TN	FINDS
37917 37917	952905820 1009659704	110027623551	DEMPSTER SYSTEMS INC		**	KNOXVILLE KNOXVILLE	TN TN	ERNS FINDS
37917	1009696860	110027629984	KCDC (CENTRAL STORES)		**	KNOXVILLE	TN	FINDS
37917	1009773970	110027756998	MICHEL TIRE CO		**	KNOXVILLE	TN	FINDS
37917 37917	1009692873 1009666687	110027735388 110027625416	KNOXVILLE EMULSION WHALEY SERVICE STATION		**	KNOXVILLE KNOXVILLE	TN TN	FINDS FINDS
37917	1009781746	110027759726	BROADWAY AMOCO		**	KNOXVILLE	TN	FINDS

ZIP	EDR-ID	Facility ID	Name	Address	Map/Dir/Dist	City	State	Databases
37917	1009773326	110027752019	PILOT OIL #314		**	KNOXVILLE	TN	FINDS
37917	1009658634	110027689856	WEIGEL S #7		**	KNOXVILLE	TN	FINDS
37917 37917	1009695088 1009695227	110027628592 110027655357	TEXACO		**	KNOXVILLE KNOXVILLE	TN TN	FINDS FINDS
37917	1009695227	11002765337	LONSDALE ELEMENTARY P. B. AND S. CHEMICAL CO, INC		**	KNOXVILLE	TN	FINDS
37917	1009667055	110027699042	OAKWOOD		**	KNOXVILLE	TN	FINDS
37917	1009658071	110027662937	WALLACE SAW WORKS INC		**	KNOXVILLE	TN	FINDS
37917	1009783492	110027755917	BST KNOX M AND T #81250		**	KNOXVILLE	TN	FINDS
37917	1009663841	110027635682	HOLIDAY VAN LINES		**	KNOXVILLE	TN	FINDS
37917 37917	1009656161 1009669495	110027619968 110027627977	SILVER FURNITURE CO R E A EXPRESS		**	KNOXVILLE KNOXVILLE	TN TN	FINDS FINDS
37917	1009697018	110027656748	MAJIK MARKET #30340		**	KNOXVILLE	TN	FINDS
37917	1009787553	110027787232	CARL BENNETT CO INC		**	KNOXVILLE	TN	FINDS
37917	1009697963	110027748025	A SKEEN FREELANCE PHOTOGRAPHY		**	KNOXVILLE	TN	FINDS
37917	1009781757	110027759904	BROADWAY FOREIGN CARS	DT 40 411D F140DV DOAD	**	KNOXVILLE	TN	FINDS
37917 37917	U003610581 U004164927	2-470042	BILTMORE DAIRY FARMS INC BILTMORE DAIRY FARMS INC	RT. 13 AND EMORY ROAD	**	KNOXVILLE	TN TN	HIST UST UST
37917	1015178507		BILLIMORE DAIRT FARING INC	RT. 13 AND EMORY ROAD 120 E 4TH AVE		KNOXVILLE KNOXVILLE	TN	051
37917	1000438795	110004990181	KNOX CO. BOARD OF EDUCATION	101 EAST 5TH AVENUE		KNOXVILLE	TN	RCRA-CESQG, FINDS
37917	1015471285	110001000101	THOX GO. BOTHER OF EDGOTHION	401 W 5TH AVE		KNOXVILLE	ŤŇ	Notify Ologo, I made
37917	1015477535			409 W 5TH AVE		KNOXVILLE	TN	
37917	1015540134		IOE MEMBERT COMMISSION REPAIR CENTS	525 W 5TH AVE		KNOXVILLE	TN	DOD 4 05000 FILIDO
37917	1001229867	110005004985	JOE NEUBERT COLLISION REPAIR CENTE	525 WEST 5TH AVENUE		KNOXVILLE	TN	RCRA-CESQG, FINDS
37917 37917	1015575998 1015620015			612 E 5TH AVE 733 N 5TH AVE		KNOXVILLE KNOXVILLE	TN TN	
37917	1001483291	110004965903	BROOKS DRY CLEANERS INC	801 E 5TH AVE		KNOXVILLE	ŤŇ	RCRA-NonGen, FINDS
37917	U004164935		BROOKS DRY CLEANERS	801 EAST 5TH AVENUE		KNOXVILLE	TN	UST
37917	U003610588	2-470060	BROOKS DRY CLEANERS	801 EAST 5TH AVENUE 900 EAST 5TH AVENUE		KNOXVILLE	TN	HIST UST
37917	1004782767	110005006359	KNOX COUNTY SCHOOLS MAINTENANCE	900 EAST 5TH AVENUE		KNOXVILLE	TN	RCRA-NonGen, FINDS
37917 37917	1000916074 1015244275	110004965609	GARDNER-DENVER CO	709 NORTH 5YH AVENUE 1531 N 6TH AVE		KNOXVILLE KNOXVILLE	TN TN	RCRA-NonGen, FINDS
37917	1015255487			1614 N 6TH AVE		KNOXVILLE	TN	
37917	U003610601	2-470084	CHARLIE AUTO REPAIR	1614 NORTH 6TH AVENUE		KNOXVILLE	TN	HIST UST
37917	U004164952		CHARLIE AUTO REPAIR	1614 NORTH 6TH AVENUE		KNOXVILLE	TN	UST
37917	S116233148		05D) #05 DI #4D 00 IN 0	2111 NORTH 6TH AVENUE		KNOXVILLE	TN	
37917	U004165259	2-470607	SERVICE PUMP CO INC	1609 NORTH 7TH AVENUE		KNOXVILLE	TN	UST
37917 37917	U003610873 S116232908	2-470607	SERVICE PUMP CO INC	1609 NORTH 7TH AVENUE 1726 ALBERT AVENUE		KNOXVILLE KNOXVILLE	TN TN	HIST UST
37917	2011975867			1117 ALEXANDER ST.		KNOXVILLE	TN	ERNS
37917	1015443820 S116233431			3512 ALICE BELL RD		KNOXVILLE	TN	-
37917	S116233431			2701 AMELIA ROAD		KNOXVILLE	TN	
37917	S111805974		BP PRODUCTS NORTH AMERICA, INC. # 2	I-40 AND GALLAHER ROAD	**	KINGSTON	TN	NPDES
37917 37917	1014973580 1000338971	110004964192	COLONIAL CLEANERS	109 W ANDERSON AVE 109 WEST ANDERSON AVENUE		KNOXVILLE KNOXVILLE	TN TN	RCRA-CESQG, FINDS
37917	1015168490	110004304132	COLONIAL CLEANERS	115 W ANDERSON AVE		KNOXVILLE	TN	KCKA-CLGQG, I INDS
37917	1015414033			311 E ANDERSON AVE		KNOXVILLE	TN	
37917	1015403425			3013 ARBOR PL		KNOXVILLE	TN	
37917	1016447027	110056161095	JOHNSON & GALYON, INCORPORATED	1130 ATLANTIC AVENUE		KNOXVILLE	TN	FINDS
37917 37917	U003610740 U004165105	2-470360	JOHNSON AND GALYON, INC. JOHNSON AND GALYON, INC.	1130 ATLANTIC AVENUE 1130 ATLANTIC AVENUE		KNOXVILLE KNOXVILLE	TN TN	HIST UST UST
37917	S116233731		JOHNSON AND GALTON, INC.	333 ATLANTIC AVENUE		KNOXVILLE	TN	031
37917	U003608094	2-470527	PRIDE OIL CO STA # 1	641 ATLANTIC		KNOXVILLE	TN	HIST UST, INST CONTROL,
								NPDES
37917	U003608099	2-471105	KELSO OIL CO.	641 ATLANTIC AVENUE		KNOXVILLE	TN	HIST UST
37917	S116234731			909 ATLANTIC AVENUE		KNOXVILLE	TN	
37917 37917	\$116233515 1000835827	110004996826	CAE VANGUARD INC	2915 ATOKA LANE 1500 9TH AVE		KNOXVILLE KNOXVILLE	TN TN	RCRA-NonGen, FINDS
37917	1000833827	110004990820	LANDIS & ASSOCIATES INC	1608 9TH AVE		KNOXVILLE	TN	RCRA-NonGen, FINDS
37917	1004598158	110002106747	TENNESSEE PRESS INC.	1400 6TH AVE.		KNOXVILLE	ŤŇ	FINDS
37917	1000835868	110004997120	KNOXVILLE UTILITIES BOARD	1230 6TH AVENUE		KNOXVILLE	TN	RCRA-NonGen, FINDS
37917	U004066444	2471304	SPRINT KNOXVILLE POP 2	1600 8TH AVENUE		KNOXVILLE	TN	UST
37917	1000226040	110009491228	WILEY EQUIPMENT CO	1605 9TH AVENUE 2915 AVONDALE AVENUE		KNOXVILLE KNOXVILLE	TN	RCRA-NonGen, FINDS
37917 37917	S116233516 S116233676			3218 AVONDALE AVENUE		KNOXVILLE	TN TN	
37917	S110233070 S111825500		ROYAL BEAUTY SUPPLY	120 BAXTER AVENUE		KNOXVILLE	TN	NPDES
37917	1006835346	110013961310	PATTERSON WASTE LANDFILL	205 W BAXTER AVE NW		KNOXVILLE	TN	FINDS
37917	S107460398	2471028	KNOX CO HWY & PUBLIC WORKS	205 W. BAXTER AVE.		KNOXVILLE	TN	LUST
37917	S111825337		KNOX COUNTY	205 WEST BAXTER AVENUE		KNOXVILLE	TN	NPDES
37917	S111825591		KNOX COUNTY	205 WEST BAXTER AVENUE		KNOXVILLE	TN	NPDES
37917 37917	1015021078 1015143679			222 W BAXTER AVE 107 BEARDEN PL		KNOXVILLE KNOXVILLE	TN TN	
0.011	.010170019			SEMISERTE		TON TILL		

ZIP	EDR-ID	Facility ID	Name	Address	Map/Dir/Dist	City	State	Databases
37917 37917	1016241242 S111807037	110007847081	L. & M. ORNAMENTAL IRON CO, INC. ONSITE ENVIRONMENTAL	221 BERNARD AVE 403 BERNARD STREET		KNOXVILLE KNOXVILLE	TN TN	FINDS NPDES
37917	U002016460	2-470414	SECOND CREEK GRAVITY TRUNK SEWEF	514 BERNARD AVENUE		KNOXVILLE	TN	HIST UST, NPDES
37917	1000919182	110005000827	PRESTON BUSINESS MCHS CO INC	626 BERNARD AVENUE		KNOXVII I F	TN	RCRA-NonGen, FINDS
37917	1008408780		KNOXVILLE GASLIGHT CO	BERNARD AVE		KNOXVILLE	TN	Manufactured Gas Plants
37917 37917	2009056946 U003610570	2-470024	BERNARD STREET MILEPOST 0.9C BLOUNT AVENUE	BERNARD STREET MILEPOST 0.9C BLOUNT AVENUE	**	KNOXVILLE KNOXVILLE	TN TN	HMIRS HIST UST
37917	U004164915	2-470024	BLOUNT AVENUE	BLOUNT AVENUE	**	KNOXVILLE	TN	UST
37917	U004184240		P. B. AND S. CHEMICAL CO, INC	1705 BOONE ST.		KNOXVILLE	TN	HIST UST
37917	1000576761	110000842054	BRENNTAG MID-SOUTH INC - KNOXVILLE	1705 BOONE STREET		KNOXVILLE KNOXVILLE	TN TN	FINDS, RCRAInfo-LQG
37917 37917	S116233616 U003610564	2-470012	AKERS MOVING AND STORAGE CO	3112 BORIGHT DRIVE 1407 BORUFF ST.		KNOXVILLE	TN	HIST UST
37917	U004164910		AKERS MOVING AND STORAGE CO	1407 BORUFF ST.		KNOXVILLE	TN	UST
37917	1016203730	110004975787	DEMPSTER MEMORIAL GOODWILL INDUS	BOX 11066 5508 KINGSTON PIKE		KNOXVILLE	TN	FINDS
37917 37917	1000917913 1016257343	TND074901455 110008130566	DEMPSTER MEMORIAL GOODWILL INDUS	BOX 11066 5508 KINGSTON PIKE PO BOX 3053	**	KNOXVILLE KNOXVILLE	TN TN	RCRA-NonGen FINDS
37917	1000919191	TND990654550	QUIGG R J CHEMICAL CO INC QUIGG R J CHEMICAL CO INC	PO BOX 3053	**	KNOXVILLE	ŤŇ	RCRA-NonGen
37917	1000919200 1016257349	TND990654642	RAPID PRINTING CO	PO BOX 3147	**	KNOXVILLE	<u>TN</u>	RCRA-NonGen
37917 37917	1016257349 1016241685	110008130628 110007853046	RAPID PRINTING CO TENNESSEE LITHOPLATE SERVICE	PO BOX 3147 PO BOX 3290	**	KNOXVILLE KNOXVILLE	TN TN	FINDS FINDS
37917	1000915926	TND034709568	TENNESSEE LITHOPLATE SERVICE	PO BOX 3290 PO BOX 3290	**	KNOXVILLE	TN	RCRA-NonGen
37917	1016241027	110007844182	KING BUSINESS FORMS CORP KING BUSINESS FORMS CORP	PO BOX 3622	**	KNOXVILLE	TN	FINDS
37917	1000914463	TND000005439	KING BUSINESS FORMS CORP	PO BOX 3622		KNOXVILLE	TN	RCRA-NonGen
37917 37917	1015265375 U003878030	2-471291	WATE TV 6	1700 BRANNER ST 1306 BROADWAY NORTHEAST	**	KNOXVILLE KNOXVILLE	TN TN	HIST UST, UST
37917	U003610861	2-470580	ROSE MORTUARY INC	1421 NORTH BROADWAY		KNOXVILLE	ŤŇ	HIST UST
37917	U004165244		ROSE MORTUARY INC	1421 NORTH BROADWAY		KNOXVILLE	TN	UST
37917 37917	S105585867 1000876294	2050230 110008126786	CONOCO #-42082 KENJO 32	1701 WEST BROADWAY 1704 BROADWAY	**	KNOXVILLE KNOXVILLE	TN TN	LUST TRUST HIST UST, LUST TRUST,
3/9//	1000070294	110000120700	KENJO 32	1704 BROADWAT		KNOAVILLL	IIN	RCRA-NonGen, FINDS.
								LUST, UST
37917	1000577789	2-470283	BP STATION #24399	1704 BROADWAY ST		KNOXVILLE	TN	HIST_LUST CO
37917 37917	S111812195 1015266712		HELEN ROSS MCNABB CENTER	1704 E. BROADWAY AVENUE 1704 N BROADWAY ST		MARYVILLE KNOXVILLE	TN TN	INST CONTROL, NPDES
37917	1015277932			1800 N BROADWAY ST		KNOXVILLE	TN	
37917	1015280116	0.470040	OBUB OTATION NO 1000	1810 N BROADWAY ST		KNOXVILLE	TN	
37917 37917	S101135029 U002016276	2-470640 2-470640	SPUR STATION NO 1093 OCEAN FOOD MART	2010 N BROADWAY ST 2010 NORTH BROADWAY		KNOXVILLE KNOXVILLE	TN TN	HIST_LUST CO HIST UST, LUST TRUST,
3/3//	0002010270	2 470040	OCE/WY OOD W/WY	2010 NORTH BROADWAT		MOXVILLE	111	LUST, UST
37917	S107460312	2470597	SCHUBERT'S TEXACO	2201 N BROADWAY		KNOXVILLE	<u>TN</u>	LUST
37917 37917	1015333620 U004165252		BROADWAY CENTER PARTNERSHIP	2201 N BRÓADWAY ST 2201 NORTH BROADWAY		KNOXVILLE KNOXVILLE	TN TN	LUST, UST
37917	U002099833	2-470597	BROADWAY CENTER PARTNERSHIP	2201 NORTH BROADWAY		KNOXVILLE	TN	HIST UST
37917	1016678794	110059670841	KROGER #0506-026	2217 NORTH BROADWAY STREET		KNOXVILLE	TN	RCRA-CESQG, FINDS
37917	U004165568	44000400000	KROGER STORE 506	2223 NORTH BROADWAY		KNOXVILLE	TN	UST DODA Nor Con FINIDO
37917 37917	1000918960 U004165183	110004999663	HUNTER C R PRINTING CO INC MICHAEL TIRE CO	2313-15 BROADWAY 2324 BROADWAY	**	KNOXVILLE KNOXVILLE	TN TN	RCRA-NonGen, FINDS LUST, UST
37917	U003610812	2-470481	MICHEL TIRE CO	2324 BROADWAY		KNOXVILLE	TN	HIST UST
37917	1015347653		DADAMOUNT DONITHIO COMPANY INC	2324 N BROADWAY ST		KNOXVILLE	ŢŅ	DODA 11 0 FINIDO
37917 37917	1000914958 1015363141	110004957681	PARAMOUNT PRINTING COMPANY INC	2419 N BROADWAY 2500 N BROADWAY ST		KNOXVILLE KNOXVILLE	TN TN	RCRA-NonGen, FINDS
37917	U004164934		BROADWAY FOREIGN CARS	2500 NORTH BROADWAY		KNOXVILLE	TN	UST
37917	U003610587	2-470059	BROADWAY FOREIGN CARS	2500 NORTH BROADWAY		KNOXVILLE	TN	HIST UST
37917 37917	1015363788 U001314562	2-470369	CONOCO #42029	2504 N BROADWAY ST 2518 BROADWAY		KNOXVILLE KNOXVILLE	TN TN	HIST UST, LUST TRUST,
3/3//	0001314302	2-470309	CONOCO #42029	2310 BROADWAT		KNOAVILLL	IIN	LUST, UST
37917	1015365378			2518 N BROADWAY ST		KNOXVILLE	TN	,
37917 37917	1015381147 U004164933		BROADWAY AMOCO	2723 N BROADWAY ST 2723 NORTH BROADWAY		KNOXVILLE KNOXVILLE	TN TN	LUST, UST
37917	U002099597	2-470058	BROADWAY AMOCO	2723 NORTH BROADWAY		KNOXVILLE	TN	HIST UST
37917	1014961424	TNR000032904	CVS PHARMACY #6366	2800 NORTH BROADWAY STREET		KNOXVILLE	TN	RCRA-CESQG
37917	1016047016	110045991799	CVS PHARMACY #6366	2800 NORTH BROADWAY STREET		KNOXVILLE	TN	FINDS
37917 37917	S107460317 U002099851	2470641 2-470641	STANDARD GLASS & SUPPLY CO INC STANDARD GLASS AND SUPPLY CO INC	300-08 N BROADWAY 300-08 NORTH BROADWAY		KNOXVILLE KNOXVILLE	TN TN	LUST HIST UST
37917	U004165175	2-470041	MUSIC HOUSE KEYBOARDS INC	3106 BROADWAY	**	KNOXVILLE	TN	UST
37917	U003610805	2-470468	MUSIC HOUSE KEYBOARDS INC	3106 BROADWAY		KNOXVILLE	TN	HIST UST
37917 37917	1012219014 1015040311	110040511924	MY CLEANERS	3106 BROADWAY 3106 N BROADWAY ST		KNOXVILLE KNOXVILLE	TN TN	FINDS
37917	1000917928	110004975885	N H E/TENNESSEE INC	3300 N BROADWAY		KNOXVILLE	TN TN	RCRA-NonGen, FINDS
37917	S101134986	2-470151	MAJIK MARKET #30340	3311 N BROADWAY ST		KNOXVILLE	TN	HIST_LUST CO, LUST TRUST
37917	U003610628	2-470151	MAJIK MARKET #30340	3311 NORTH BROADWAY		KNOXVILLE	TN	HISTUST

ZIP	EDR-ID	Facility ID	Name	Address	Map/Dir/Dist	City	State	Databases
37917	U004164986		MAJIK MARKET 30340	3311 NORTH BROADWAY		KNOXVILLE	TN	LUST, UST
37917	1015444971			3530 N BROADWAY ST		KNOXVILLE	TN	
37917 37917	1015459580 1015459789			3817 N BROADWAY ST 3820 N BROADWAY ST		KNOXVILLE KNOXVILLE	TN TN	
37917	1000915911	110004964183	BROADWAY VETERINARY CLINIC, INC	4207 BROADWAY N E		KNOXVILLE	TN	RCRA-NonGen, FINDS
37917	1000369823	110004986150	ALERT TRANSMISSION	4333 N BROADWAY		KNOXVILLE	TN	RCRA-NonGen, FINDS
37917	1015494122	11000100055	V DEDT TUNE	4333 N BROADWAY ST		KNOXVILLE KNOXVILLE	TN	DODAInto COO FINIDO
37917 37917	1000219193 1015061964	110004989255	X-PERT TUNE	4419 N BROADWAY 4420 N BROADWAY ST		KNOXVILLE	TN TN	RCRAInfo-SQG, FINDS
37917	1007086578	110015653407	KNOXVILLE 1 HOUR CLEANERS #2	4420 NORTH BROADWAY		KNOXVILLE	TN	FINDS
37917	1016047146	110015653407 110046258526	KMART #4033	4434 NORTH BROADWAY STREET		KNOXVILLE	TN	FINDS
37917 37917	1014961478 1015080294	TNR000033449	KMART #4033	4434 NORTH BROADWAY STREET 608 N BROADWAY ST		KNOXVILLE KNOXVILLE	TN TN	RCRAInfo-LQG
37917	U004165068		HARB'S RUG CLEANING CO INC	608 NORTH BROADWAY		KNOXVILLE	TN	UST
37917	U003610707	2-470306	HARB'S RUG CLEANING CO INC	608 NORTH BROADWAY		KNOXVILLE	TN	HIST UST
37917	1016241813	110007854786	G & A PALMER INC	619 N BROADWAY ST		KNOXVILLE	TN	FINDS
37917 37917	1000916774 1000264394	110004969491 TND034706531	RICO MANUFACTURING COMPANY INC SANITARY LAUNDRY & DRY CLEANING CO	620 BROADWAY 625 N BROADWAY		KNOXVILLE KNOXVILLE	TN TN	RCRA-NonGen, FINDS CERCLIS-NFRAP, RCRA-NonGen
37917	1016127319	110004964325	SANITARY LAUNDRY & DRY CLEANING CO	625 N BROADWAY		KNOXVILLE	TN	FINDS
37917	1015082536			625 N BROADWAY ST		KNOXVILLE	TN	-
37917	U004165249	44000400007	SANITARY LAUNDRY AND DRY CLG CO	625 NORTH BROADWAY		KNOXVILLE	TN	LUST, UST
37917 37917	1000916839 1000695922	110004969927 TND987784790	KNOXVILLE PRTRS & PUBLRS INC PARAMOUNT/ULIKA CLEANERS	730 BROADWAY 741 N BROADWAY		KNOXVILLE KNOXVILLE	TN TN	RCRA-NonGen, FINDS RCRA-NonGen
37917	1015092852	1110307704730	I AKAMOONI/OLIKA OLLANLIKO	741 N BROADWAY ST		KNOXVILLE	TN	NONA-NONGEN
37917	1016183005	110001859766	PARAMOUNT/ULIKA CLEANERS	741 NORTH BROADWAY		KNOXVILLE	TN	FINDS
37917	1000914874	110004957164	PITTMAN PRINTING CO	760 N BROADWAY		KNOXVILLE	TN	RCRA-NonGen, FINDS
37917 37917	1015647223 U003608576	0-470391	KCDC (CENTRAL STORES)	820 N BROADWAY ST 901 NORTH BROADWAY		KNOXVILLE KNOXVILLE	TN TN	HIST UST
37917	U004162573	0-470331	KCDC CENTRAL STORES	901 NORTH BROADWAY		KNOXVILLE	ŤŇ	UST
37917	1000914989	110004957887	IRICK LITHO SERVICE INC	937 N BROADWAY		KNOXVILLE	TN	RCRA-NonGen, FINDS
37917	1007995369	110020797510	NORTH BROADWAY ST NE & W DEPOT A\	NORTH BROADWAY ST NE & W DEPOT A		KNOXVILLE	TN	FINDS
37917 37917	1015379304 1015666503			2704 BROOKHILL LN		KNOXVILLE KNOXVILLE	TN TN	
37917	1015483868			900 BUCHANAN AVE 417 E BURWELL AVE		KNOXVILLE	TN	
37917	U002099750	2470411	KNOXVILLE AREA TRANSIT	BUS TERMINAL FAWBUSH		KNOXVILLE	TN	LUST TRUST
37917	S116233118		FIDE CTATION O	207 EAST CALDWELL AVENUE	**	KNOXVILLE	TN	LICT
37917 37917	U004165017 1015478494		FIRE STATION 8	336 CALDWELL HANCOCK 410 E CALDWELL AVE		KNOXVILLE KNOXVILLE	TN TN	UST
37917	S116234021			419 EAST CALDWELL AVENUE		KNOXVILLE	TN	
37917	U003610661	2-470223	FIRE STATION #8	336 CALDWELL-HANCOCK	**	KNOXVILLE	TN	HIST UST
37917 37917	1015269337 S116232521			1720 CECIL AVE 130 CEDAR AVENUE		KNOXVILLE KNOXVILLE	TN TN	
37917	1015362422			250 CEDAR AVE		KNOXVILLE	TN	
37917	S116234170			504 CEDAR AVENUE		KNOXVILLE	ŤŇ	
37917	1004782627	110005003209	PEP BOYS #148	4170 CENTER LINE DRIVE	**	KNOXVILLE	TN	RCRA-NonGen, FINDS
37917	1004782613 1015512969	110005002665	THE HOME DEPOT #731	4710 CENTERLINE DRIVE 4770 CENTERLINE DR		KNOXVILLE KNOXVILLE	TN TN	RCRAInfo-SQG, FINDS
37917 37917	U004184189		HOLY GHOST CHURCH	1041 CENTERLINE DR 1041 CENTRAL AVENUE	**	KNOXVILLE	TN	HIST UST
37917	1012291197		LADIES OF CHARITY/FORMER LINDSAY T	1101 NORTH CENTRAL STREET		KNOXVILLE	TN	US BROWNFIELDS
37917	1016353367	110040218396	LADIES OF CHARITY/FORMER LINDSAY T	1101 NORTH CENTRAL STREET 1101 NORTH CENTRAL STREET		KNOXVILLE	TN	FINDS
37917 37917	1001483327 U003610568	110004974573 2-470020	SHERWIN WILLIAMS CO MERITA BAKERY	1208 N CENTRAL		KNOXVILLE KNOXVILLE	TN TN	RCRA-NonGen, FINDS HIST UST
37917	U004164913	2-470020	MERITA BAKERY	1218 NORTH CENTRAL ST. 1218 NORTH CENTRAL ST.		KNOXVILLE	TN	LUST, UST
37917	U002099709	2-470323	KENJO 11	1400 NORTH CENTRAL		KNOXVILLE	TN	HIST UST, UST
37917	1015221453	0.470000	DUIGOMANIO MADICET AND DELLEGA	1404 N CENTRAL ST 1428 NORTH CENTRAL AVENUE		KNOXVILLE	TN	LUCTLICT
37917 37917	U003610989 U004165398	2-470930	RUSSMAN'S MARKET AND DELI #1 RUSSMAN'S MARKET AND DELI 1	1428 NORTH CENTRAL AVENUE 1428 NORTH CENTRAL AVENUE		KNOXVILLE KNOXVILLE	TN TN	HIST UST UST
37917	1015237520		ROSSIVIAN S WARRET AND DELIT	1500 N CENTRAL ST		KNOXVILLE	TN	031
37917	1000177977	110004983741	AAMCO TRANSMISSIONS	1500 N CENTRAL ST 1501 N CENTRAL AVE		KNOXVILLE	TN	RCRA-NonGen, FINDS
37917	U004165075		HIGGINBOTHAM AUTOMOTIVE	1617 NORTH CENTRAL		KNOXVILLE	TN	LUST, UST
37917 37917	1015256823 1015265633			1621 N CENTRAL ST 1700 N CENTRAL ST		KNOXVILLE KNOXVILLE	TN TN	
37917	1000915930	110004964370	WILKERSON INC.	1718 N CENTRAL AVENUE		KNOXVILLE	TN	RCRA-NonGen, FINDS
37917	1015306817			2015 N CENTRAL ST		KNOXVILLE	TN	
37917	1015307208	4400446:00:5	W.T. TUDAQUED DITE CC	2019 N CENTRAL ST		KNOXVILLE	TN	FINIDO
37917 37917	1004597855 1005439113	110011910913	W.T. THRASHER RITE CO. W T THRASHER TERMITE CO	2121 N. CENTRAL AVE. 2212 N CENTRAL AVE		KNOXVILLE KNOXVILLE	TN TN	FINDS SSTS
37917	U004164967		CONVENIENT FOOD MART #448	2300 CENTRAL AVE		KNOXVILLE	TN	LUST, UST
37917	U003610614	2-470120	CONVENIENT FOOD MART #448	2300 CENTRAL AVENUE		KNOXVILLE	TN	HIST UST
37917	1015344676			2301 N CENTRAL ST		KNOXVILLE	TN	
37917	1015023732			2319 N CENTRAL ST		KNOXVILLE	TN	

ZIP	EDR-ID	Facility ID	Name	Address	Map/Dir/Dist	City	State	Databases
37917	U003610845	2-470555	SCRUGGS AMOCO (ROACH'S) TENNESSEE ROOFING CORP	2320 NORTH CENTRAL AVE.		KNOXVILLE	TN	HIST UST, LUST TRUST
37917 37917	U004165298 U003610906	2-470659	TENNESSEE ROOFING CORP TENNESSEE ROOFING CORP	2411 NORTH CENTRAL 2411 NORTH CENTRAL		KNOXVILLE KNOXVILLE	TN TN	UST HIST UST
37917 37917	1015356243 U002291401	2-470530	JCG, INC. FRESHMART	2418 N CENTRAL ST 2418 NORTH CENTRAL ST.		KNOXVILLE KNOXVILLE	TN TN	HIST UST, LUST, UST
37917	1000915745	110004963095	MIDÉASTERN MANUFACTURING CO*	2500 N CENTRAL		KNOXVILLE	TN	RCRA-NonGen, FINDS
37917 37917	1000916672 2010939449	110004968946	SLEEP-AIRE MATTRESS CO TN INC	2700 NORTH CENTRAL 2714 NORTH CENTRAL ST		KNOXVILLE KNOXVILLE	TN TN	RCRA-NonGen, FINDS ERNS
37917	1015380479			2715 N CENTRAL ST		KNOXVILLE	TN	-
37917 37917	U004165284 U003610892	2-470637	SOUTHERN FOUNDRY SUPPLY INC SOUTHERN FOUNDRY SUPPLY INC	2826 NORTH CENTRAL ST. 2826 NORTH CENTRAL ST.		KNOXVILLE KNOXVILLE	TN TN	UST HIST UST
37917	S107860836	110004999244	PHILIP METALS/SFS	2826 NORTH CENTRAL STREET		KNOXVILLE	TN	NPDES RCRA-NonGen. FINDS
37917 37917	1000918824 1015395216	110004999244	CRAFTSMAN PRINTING CO	2929 N CENTRAL AVE 2939 N CENTRAL ST		KNOXVILLE KNOXVILLE	TN TN	, , ,
37917 37917	S110676730 1000883311	110004974877	GRIFFIN INDUSTRIES, INC SUNSHINE INDUSTRIES	2953 NORTH CENTRAL STREET		KNOXVILLE KNOXVILLE	TN TN	NPDES RCRA-CESQG, FINDS
37917	1015402589	110004374077	SONOTHINE INDOGRACES	3000 N CENTRAL 301 N CENTRAL ST		KNOXVILLE	TN	NONA-OEGGO, I INDO
37917 37917	1015403604 1015405073			3015 N CENTRAL ST 3027 N CENTRAL ST		KNOXVILLE KNOXVILLE	TN TN	
37917	1015406915			3041 N CENTRAL ST		KNOXVILLE	TN	
37917 37917	1015409491 U003610616	2-470127	COSTER SHOP	307 N CENTRAL ST 3125 CENTRAL ST.		KNOXVILLE KNOXVILLE	TN TN	HIST UST
37917	U004164971		COSTER SHOP	3125 CENTRAL ST.		KNOXVILLE KNOXVILLE	TN TN	LUST, UST
37917 37917	1015736527 1016680284	TND030671085 110000820416	SOUTHERN RAILWAY/CASTER SHOP DUN NORFOLK SOUTHERN RAILWAY CO., COS	3125 N. CENTRAL ST 3125 NORTH CENTRAL STREET 3172 N CENTRAL ST		KNOXVILLE	TN	CERCLIS-NFRAP FINDS
37917 37917	1015419616 1015488882			3172 N CENTRAL ST 424 N CENTRAL ST		KNOXVILLE KNOXVILLE	TN TN	
37917	U004165383		GENE MONDAY	625 NORTH CENTRAL AVENUE 625 NORTH CENTRAL AVENUE		KNOXVILLE	TN	LUST, UST
37917 37917	U003610977 1007649332	2-470901	GENE MONDAY MONDAY REALTY COMPANY	625 NORTH CENTRAL AVENUE 625 NORTH CENTRAL STREET		KNOXVILLE KNOXVILLE	TN TN	HIST UST FTTS
37917	1007286856		MONDAY REALTY COMPANY	625 NORTH CENTRAL STREET 625 NORTH CENTRAL STREET		KNOXVILLE	TN	FTTS
37917 37917	1009518446 S101135010	2-470410	MONDAY REALTY COMPANY KNOX-TENN RENTAL COMPANY	854 N CENTRAL STREET		KNOXVILLE KNOXVILLE	TN TN	HIST LUST CO
37917	U002016258	2-470410	KNOX-TENN RENTAL	854 NORTH CENTRAL		KNOXVILLE	TN	HIST UST, LUST TRUST, LUST, UST
37917	1015666912			900 N CENTRAL ST		KNOXVILLE	TN	,
37917 37917	U004164951 U003610600	2-470083	HACKNEY AMOCO 115 HACKNEY AMOCO #115	2107 CHAPMAN HIGHWAY 2107 CHAPMAN HIGHWAY		KNOXVILLE KNOXVILLE	TN TN	UST HIST UST
37917	U004164900	0.470004	TEXACO	4320 CHAPMAN HIGHWAY		KNOXVILLE	TN	UST
37917 37917	U003610554 1015120169	2-470001	TEXACO	4320 CHAPMAN HIGHWAY 1000 N CHERRY ST		KNOXVILLE KNOXVILLE	TN TN	HIST UST
37917 37917	S107460399 U004165452	2471032	WHALEY SERVICE STATION WHALEY SERVICE STATION	1000 N. CHERRY ST 1000 NORTH CHERRY ST.		KNOXVILLE KNOXVILLE	TN TN	LUST UST
37917	U002016283	2-471032	WHALEY SERVICE STATION	1000 NORTH CHERRY ST.		KNOXVILLE	TN	HIST UST
37917 37917	U002016247 U002099908	2-470758 2-470783	SMARTSERV 7 PILOT OIL #218	1324 NORTH CHERRY ST. 1501 CHERRY ST.		KNOXVILLE KNOXVILLE	TN TN	HIST UST, UST HIST UST, LUST TRUST,
								LUST, UST
37917 37917	1000382912 U003610711	110004990305 2-470312	PENSKE KNOXVILLE	1525 CHERRY ST 1525 CHERRY ST. NORTHEAST		KNOXVILLE KNOXVILLE	TN TN	RCRA-NonGen, FINDS HIST UST
37917 37917	U004165073 1015243315		KNOXVILLE	1525 CHERRY ST. NORTHEAST 1525 N CHERRY ST	**	KNOXVILLE KNOXVILLE	TN TN	UST
37917	1000916073	110004965592	INTERNATIONAL HARVESTER CO	1700 CHERRY STREET		KNOXVILLE	TN	RCRA-NonGen, FINDS
37917 37917	S114525764 1000245032	110004987408	FIRST TRANSIT, INC. LEVI STRAUSS & COMPANY	1700 NORTH CHERRY STREET 1808 N CHERRY ST		KNOXVILLE KNOXVILLE	TN TN	NPDES RCRA-NonGen, FINDS
37917	1015874706	110045092332	SCOTT RECYCLING LLC SCOTT RECYCLING, LLC	1834 N CHERRY ST	**	KNOXVILLE	KY	FINDS
37917 37917	1014837565 1014401532	110043307864 TNR000030676	SCOTT RECYCLING, LLC SCOTT RECYCLING, LLC	1834 NORTH CHERRY STREET 1834 NORTH CHERRY STREET		KNOXVILLE KNOXVILLE	TN TN	FINDS RCRA-NonGen
37917	S104780812	2470956	PILOT #314	1918 CHERRY STREET 1918 N CHERRY ST		KNOXVILLE	TN	LUST TRUST NPDES, LUST
37917 37917	S107460384 U003611005	2470956 2-470956	PILOT OIL #314 PILOT OIL #314	1918 NORTH CHERRY ST.		KNOXVILLE KNOXVILLE	TN TN	HIST UST
37917 37917	U004165418 1014961475	TNR000033415	PILOT OIL 314 ZIONS FIRST NATIONAL BANK	1918 NORTH CHERRY ST. 2918 CHERRY ARCADE STREET		KNOXVILLE KNOXVILLE	TN TN	UST RCRA-NonGen
37917	1016047095	110045992306	ZIONS FIRST NATIONAL BANK	2918 CHERRY ARCADE STREET		KNOXVILLE	TN	FINDS
37917 37917	1016241300 1000577909	110007847848 TND987779188	KNOXVILLE ROD & BEARING CO KNOXVILLE ROD & BEARING	915 CHERRY AT I-40 915 CHERRY ST	**	KNOXVILLE KNOXVILLE	TN TN	FINDS RCRAInfo-SQG
37917	1015673617		<u></u>	915 N CHERRY ST		KNOXVILLE	TN	
37917 37917	1015677681 1000462033	110004991625	EXXON USA, KNOXVILLE #56170	929 N CHERRY ST 929 NE CHERRY ST		KNOXVILLE KNOXVILLE	TN TN	LUST TRUST, RCRA-NonGen,
37917	1000883128	110007848142	A. J. METLER HAULING & RIGGING, INC.	117 CHICAMAUGA AVE		KNOXVILLE	TN	FINDS RCRA-NonGen. FINDS
37917	U004184213	. 1000/040142	LINCOLN PARK ELEMENTARY	535 CHICAMAUGA AVENUE		KNOXVILLE	TN	HIST UST

ZIP	EDR-ID	Facility ID	Name	Address	Map/Dir/Dist	City	State	Databases
37917	1000916616	110004968615	SOUTHERN MACHINE SERVICE HOLIDAY VAN LINES	1309 CHILHOWIE AVE		KNOXVILLE	TN TN	RCRA-NonGen, FINDS
37917 37917	U004184247 U003988108	2-471460	HOLIDAY VAN LINES HOLIDAY VAN LINES	2323 CHIPMAN ST. 2323 CHIPMAN ST.		KNOXVILLE KNOXVILLE	TN	LUST, UST HIST UST
37917	U001314616	2-471069	KNOXVILLE HAULING	2400 CHIPMAN ST.		KNOXVILLE	TN	HIST UST, LUST TRUST,
								NPDES, LUST, UST
37917	1000914859	TND003374709	CITY LUMBER COMPANY, INC.	CHROMIUM 46.4 211 EAST CHURCHWELL AVENUE		KNOXVILLE KNOXVILLE	TN TN	RCRA-NonGen
37917 37917	S116233146 U004184209		OAKWOOD	232 CHURCHWELL AVENUE		KNOXVILLE	TN	HIST UST
37917	1015345012		C	2304 COKER AVE		KNOXVILLE	TN	
37917	1015353801	440004057040	IZNOVAJU E NEMO CENTINEL COMPANIA	2400 COKER AVE		KNOXVILLE	TN	DODA Nariona FINDO
37917 37917	1000876125 1015605767	110004957618	KNOXVILLE NEWS SENTINEL COMPANY	108 COMMERCE AVE 701 COOPER ST		KNOXVILLE KNOXVILLE	TN TN	RCRA-NonGen, FINDS
37917	1000914984	110004957850	FRAZIER WELDING STEEL CO INC	917-923 COOPER ST		KNOXVILLE	TN	RCRA-NonGen, FINDS
37917	S116233477	TND	ELEMINO A MOODE MACHINE A WILDO	2805 COPELAND STREET		KNOXVILLE	TN	DODA N. O
37917 37917	1000915047 1016241332	TND003390374 110007848268	FLEMING & MOORE MACHINE & WLDG FLEMING & MOORE MACHINE & WLDG	509-1/2 COPPER STREET 509-1/2 COPPER STREET	**	KNOXVILLE KNOXVILLE	TN TN	RCRA-NonGen FINDS
37917	S116232629	110007040200	I LEWING & WOOKE WACHINE & WEDO	1417 CORNELIA STREET		KNOXVILLE	ŤŇ	TINDO
37917	1000918548	110004979612	L & E TREE SERVICE	1422 CORNELIA STREET		KNOXVILLE	TN	RCRA-NonGen, FINDS
37917 37917	S116232637 S116562901		KNOX COUNTY HEALTHCARE CNTR (MAR	1424 CORNELIA STREET		KNOXVILLE KNOXVILLE	TN TN	NPDES
37917	1000916203	110004966332	KNOXVILLE SHOWCASE MFG CO	140 DAMERON AVENUE 217 DAMERON AVE		KNOXVILLE	TN	RCRA-NonGen, FINDS
37917	S111812108		DANNAHER DRIVE EXTENSION	DANNAHER WAY AT MERCY HOSPITAL	**	KNOXVILLE	TN	NPDES
37917	1008232025	110020982338	AIR LAB	1403 DAVANNA STREET		KNOXVILLE	TN	FINDS
37917 37917	S116232820 S104780914	2320357	ARI DISTRIBUTION, INC	1616 DAVANNA STREET 2415 DAVEY CROCKETT PKWY	**	KNOXVILLE MORRISTOWN	TN TN	LUST TRUST
37917	S116234467	2020001	ART DISTRIBUTION, INC	710 DEERY STREET		KNOXVILLE	ŤŇ	2001 11001
37917	S116234628			831 DEERY STREET		KNOXVILLE	TN	
37917 37917	1004597024 U003610945	110000373453 2-470739	KNOXVILLE MILLING CO THE WHITE LILY FOODS COMPANY	218 DEPOT AVE. 218 DEPOT AVENUE - PO BOX 871		KNOXVILLE KNOXVILLE	TN TN	ICIS, FINDS HIST UST, LUST
37917	U004165342	2-470739	THE WHITE LILY FOODS COMPANY	218 DEPOT AVENUE PO BOX 871	**	KNOXVILLE	TN	UST
37917	1011842612		WHITE LILY FOODS COMPANY, INC.	218 EAST DEPOT STREET		KNOXVILLE	TN	RMP
37917	S116234007		D O DEADEDION OD	415 DEPOT STREET	**	KNOXVILLE	TN	LICT
37917 37917	U004165218 U003610840	2-470539	R O DEADERICK SR R O DEADERICK SR	423 DEPOT ST. 423 DEPOT ST.	**	KNOXVILLE KNOXVILLE	TN TN	UST HIST UST
37917	U004165246		S AND M SUPPLY CO	428 WEST DEPOT AVENUE		KNOXVILLE	TN	UST
37917	U003610862	2-470586	S AND M SUPPLY CO	428 WEST DEPOT AVENUE		KNOXVILLE	TN	HIST UST
37917 37917	1015578242 S107460331	2470725	WALLACE SAW WORKS INC	617 E DEPOT AVE 708 E DEPOT ST		KNOXVILLE KNOXVILLE	TN TN	LUST
37917	U004165333	2410120	WALLACE SAW WORKS INC	708 EAST DEPOT ST.		KNOXVILLE	TN	UST
37917	S116233094		00055144407500+	204 EAST EMERALD AVENUE		KNOXVILLE	ŢŅ	DODA 11 0 FILIDO
37917 37917	1000919234 1000914950	110005001078 110004957583	SCREENMASTERS* CLANCY JOHN A ESTATE OF	12 EMORY ST 14-16 EMORY PLACE		KNOXVILLE KNOXVILLE	TN TN	RCRA-NonGen, FINDS RCRA-NonGen, FINDS
37917	1016241325	110004937303	GENERAL PARTS CORPORATION	7 EMORY PLACE		KNOXVILLE	TN	FINDS
37917	1007995372	110020797547		EMORY DRIVE	**	KNOXVILLE	TN	FINDS
37917 37917	1016161037 1016299112	110007187668 110011887565	VULCAN MATERIALS SHAY REALTY COMPANY	1716 EVERETT ROAD 9047 EXECUTIVE PARK DRIVE		KNOXVILLE KNOXVILLE	TN TN	FINDS FINDS
37917	S116234324	110011007303	SHAT REALTT COMPANT	606 FARRAGUT AVENUE		KNOXVILLE	TN	TINDS
37917	S116232699			1505 NORTH FIFTH AVENUE		KNOXVILLE	TN	
37917	S116233317			2460 EAST FIFTH AVENUE		KNOXVILLE KNOXVILLE	TN TN	
37917 37917	S116233365 S116233369			2546 EAST FIFTH AVENUE 2563 EAST FIFTH AVENUE		KNOXVILLE	TN	
37917	1000917670	110004974494	SOUTHEASTERN COMPOSITION SV*	613 E FIFTH AVENUE		KNOXVILLE	TN	RCRA-NonGen, FINDS
37917	1004782706	110005004949	KNOXVILLE UTILITIES BOARD (FIFTH AVE	917 E FIFTH AVENUE		KNOXVILLE	TN	RCRA-NonGen, FINDS
37917 37917	S116232829 1015388199			1621 FOLSOM AVENUE 2825 FORESTDALE AVE		KNOXVILLE KNOXVILLE	TN TN	
37917	S116232644			1434 NORTH FOURTH AVENUE		KNOXVILLE	ŤŇ	
37917	S116232804			1608 NORTH FOURTH AVENUE		KNOXVILLE	TN	
37917 37917	1000916770 1000917882	110004969455 TND074895145	KNOXVILLE RECYCLED FIBER CO. ROCK-TENN PAPERBOARD CO INC	410 FRAZIER ST. 410 FRAZIER STREET		KNOXVILLE KNOXVILLE	TN TN	RCRA-NonGen, FINDS RCRA-NonGen
37917	S116232193	1110074093143	ROCK-TENN FAFERBOARD COINC	1023 FREEMASON STREET		KNOXVILLE	TN	KCKA-NoliGell
37917	S116232200			1025 FREEMASON STREET		KNOXVILLE	TN	
37917 37917	1000914860 1009400359	110004957084 TNR000022426	GLASCO CORP HD SUPPLY WATERWORKS, LTD. #WW02	1104 GALWAY ST 1307 GALWAY STREET		KNOXVILLE KNOXVILLE	TN TN	RCRA-NonGen, FINDS RCRA-NonGen
37917	1009459463	110024833108	HD SUPPLY WATERWORKS, LTD. #WW02	1307 GALWAY STREET		KNOXVILLE	TN	FINDS
37917	S116233494		,	2847 GASTON AVENUE		KNOXVILLE	TN	
37917	1000914961	110004957716	WALKER OTIS CO	428 S GAY STREET		KNOXVILLE	TN	RCRA-NonGen, FINDS
37917 37917	1015525461 1015539001			502 N GAY ST 523 N GAY ST		KNOXVILLE KNOXVILLE	TN TN	
37917	1015540501			526 N GAY ST		KNOXVILLE	TN	
37917	1000916072	110004965565	YOUNG PUBLICATIONS	531 NORTH GAY ST.		KNOXVILLE	TN	RCRA-NonGen, FINDS
37917	1000915822	110004963503	SPEARS ENTERPRISES INC	613 NORTH GAY STREET		KNOXVILLE	TN	RCRA-NonGen, FINDS

ZIP	EDR-ID	Facility ID	Name	Address	Map/Dir/Dist	City	State	Databases
37917 37917	S116234313 S116232897			601 GILL AVENUE 1711 EAST GLENWOOD AVENUE		KNOXVILLE KNOXVILLE	TN TN	
37917 37917	S116232959 S116233285			1809 EAST GLENWOOD AVENUE 2401 GLENWOOD AVENUE		KNOXVILLE KNOXVILLE	TN TN	
37917	S116233302			2431 GLENWOOD AVENUE		KNOXVILLE	TN	
37917 37917	1001483605 S113245689	110004992795	SUPER-KLEEN LAUNDRY & DRY CLEANEF GLENWOOD AVENUE BRIDGE REPLACEN	409 E GLENWOOD AVE EAST GLENWOOD AVENUE	**	KNOXVILLE KNOXVILLE	TN TN	RCRA-NonGen, FINDS NPDES
37917	S116233816			3606 GRACE STREET		KNOXVILLE	TN	NPDES
37917 37917	S111806586 U004165268		FLEMING MACHINE & WELDING INC SILVER FURNITURE CO INC	834 N HALL OF FAME DR 2742 HANCOCK ST		KNOXVILLE KNOXVILLE	TN TN	NPDES NPDES, LUST, UST
37917	1000430442	110000373444	SILVER FURNITURE CO.	2742 HANCOCK STREET		KNOXVILLE	TN	HIST UST, RCRAInfo-SQG, FINDS
37917 37917	1016941263 1017375575	110061083090	FORT LOUDON WASTE & RECYCLING FORT LOUDON WASTE & RECYCLING	2742 HANCOCK STREET NORTHEAST 2742 HANCOCK STREET NORTHEAST		KNOXVILLE KNOXVILLE	TN TN	FINDS
37917 37917	S116232356 1004597930	110007189522	NORFOLK SOUTHERN RR	1120 HARVEY STREET HEISKEL AVENUE	**	KNOXVILLE KNOXVILLE	TN TN	FINDS
37917	S107859098		AGGREGATES USA (COSTER), LLC	HEISKEL AVENUE 224 HEISKELL AVENUE		KNOXVILLE	TN TN	NPDES
37917 37917	1001195064 1004781750	2-471201 110004952668	PENSKO TRUCK LEASING CO., L.P. PENSKE TRUCK LEASING CO., L.P.	225 HEISKELL AVENUE 225 HEISKELL AVENUE		KNOXVILLE KNOXVILLE	TN	HIST UST, UST RCRA-NonGen, FINDS
37917	1015342723			229 HEISKELL AVE		KNOXVILLE	TN	
37917 37917	S116232984 U004165271		A SKEEN FREELANCE PHOTOGRAPHY	185 HIAWASSEE AVENUE 485 HIAWASSEE AVENUE		KNOXVILLE KNOXVILLE	TN TN	UST
37917	U003610882	2-470620	A SKEEN FREELANCE PHOTOGRAPHY	485 HIAWASSEE AVENUE		KNOXVILLE	TN	HIST UST
37917 37917	S116234350 1000914977	110004957805	QUALITY MACHINE & WELDING	617 HIAWASSEE AVENUE 2008 HOITT AVE		KNOXVILLE KNOXVILLE	TN TN	RCRA-NonGen, FINDS
37917	S107860866		QUALITY MACHINE & WELDING CO	2008 HOITT AVE		KNOXVILLE	TN	NPDES
37917 37917	1004598223 1000919420	110002106738 110005001826	LEVI STRAUSS & CO. EXPRESS TRANSPORTATION CO	2700 HOITT AVE. 2810 HOITT AVE NE		KNOXVILLE KNOXVILLE	TN TN	FINDS RCRA-NonGen, FINDS
37917	S107860896		SP NEWSPRINT	2810 HOITT AVENUE		KNOXVILLE KNOXVILLE	TN	NPDES
37917 37917	U002099770 U004184179	2-470462	(FORMERLY) MOULTON'S AMOCO FORMERLY MOULTON'S AMOCO*	3834 HOLSTON DRIVE NORTHEAST 3834 HOLSTON DRIVE NORTHEAST		KNOXVILLE	TN TN	HIST UST LUST, UST
37917	1005678429	110002371709	KITCHEN TOPS, INC.	207 HUMES STREET		KNOXVILLE	TN	FINDS
37917 37917	U004165072 U003610710	2-470311	HERMITAGE CONCRETE PIPE CO HERMITAGE CONCRETE PIPE CO	3411 HURON ST. NORTHEAST 3411 HURON ST. NORTHEAST		KNOXVILLE KNOXVILLE	TN TN	UST HIST UST
37917	S116234781			948 IRVIN STREET	**	KNOXVILLE	TN TN	
37917 37917	U002242817 S116232836	2-471216	KUB JACKSON AVENUE FUEL CENTER	1003 JACKSON AVENUE 1624 JEFFERSON AVENUE		KNOXVILLE KNOXVILLE	TN	HIST UST, LUST, UST
37917 37917	S116232957			1808 JEFFERSON AVENUE		KNOXVILLE KNOXVILLE	TN TN	
37917	S116232964 S116233065			1812 JEFFERSON AVENUE 2007 JEFFERSON AVENUE		KNOXVILLE	TN	
37917 37917	S116233289 S116233300			2413 JEFFERSON AVENUE 2428 JEFFERSON AVENUE		KNOVILLE KNOXVILLE	TN TN	
37917	1014973442			109 JENNINGS AVE		KNOXVILLE	TN	
37917 37917	1015175572 1000916564	110004968287	INDUSTRIAL BATTERY SERVICE INC	119 JENNINGS AVE 149 JENNINGS STREET		KNOXVILLE KNOXVILLE	TN TN	RCRA-NonGen, FINDS
37917	U004165518		GRAY HODGES CORP	103 JESSAMINE ST.		KNOXVILLE	TN	UST
37917 37917	U003611086 S101135011	2-471146 2-470411	ĞRAY HÖDĞES CORP KNOXVILLE TRANSPORTATN ATHRTY	103 JESSAMINE ST. 623 JESSAMINE ST		KNOXVILLE KNOXVILLE	TN TN	HIST UST HIST LUST CO
37917	1000353645	110004985277	K-TRANS, KNOXVILLE DIVISION OF AMER	623 JESSAMINE ST		KNOXVILLE	TN	RCRĀ-NonGen, FINDS
37917 37917	U003610774 U004165140	2-470411	KNOXVILLE TRANSPORTATN ATHRTY KNOXVILLE TRANSPORTATN ATHRTY	623 JESSAMINE ST. 623 JESSAMINE ST.		KNOXVILLE KNOXVILLE	TN TN	HIST UST LUST, UST
37917	1000379392	110004989460	DSS PRODIESEL PARTNERS, LLC	2833 JOHN DEERE DRIVE		KNOXVILLE	TN	RCRA-CESQG, FINDS
37917 37917	1000916323 1000919347	TND047356902 110009492566	GENERAL CHEMICAL CO INC GENERAL CHEMICAL CO INC	1306 KARNES AVENUE 1306 KARNES AVENUE		KNOXVILLE KNOXVILLE	TN TN	RCRA-NonGen RCRA-NonGen, FINDS
37917	1008337157	110003432300	MONDAY PROPERTY MANAGEMENT CO.	902 KERMIT DRIVE		KNOXVILLE	TN	FINDS
37917 37917	S116233252 S107859539		GAP CREEK ELEMENTARY SCHOOL	233 KERN PLACE 1920 KIMBERLIN HEIGHTS ROAD		KNOXVILLE KNOXVILLE	TN TN	NPDES
37917	1005498525	110009788426	GAP CREEK SCHOOL	1920 KIMBERLIN HIEGHTS RD		KNOXVILLE	TN	FINDS
37917 37917	1000883449 U004165006	110004982582	SANITARY LAUNDRY & DRY CLEANING CO ZOOMERZ 60	4515 KINGSTON PIKE 6119 KINGSTON PIKE		KNOXVILLE KNOXVILLE	TN TN	RCRA-NonGen, FINDS LUST, UST
37917	U003416477	2-470196	ZOOMERZ # 60	6119 KINGSTON PIKE		KNOXVILLE	TN	HIST ÚST
37917 37917	1000917930 1000914708	110004975901 110004955736	KUSTOM KRAFT FBRGL KOMPNTS KNR N D H BEARING SERVICE INC	4135 MC KINLEY STREET 511 KINS ST		KNOXVILLE KNOXVILLE	TN TN	RCRA-NonGen, FINDS RCRA-NonGen, FINDS
37917	S111810566		SONOMA PARK	3707 KNOX LANE		KNOXVILLE	TN	NPDES
37917 37917	1000919144 S116233082	110005000621	P D MACHINE & TOOL SHOP	1919 LAWSON AVE 2024 LAWSON AVENUE		KNOXVILLE KNOXVILLE	TN TN	RCRA-NonGen, FINDS
37917	S116233303			2432 LAWSON AVENUE		KNOXVILLE	TN	
37917 37917	S116233178	110016712538	TRACY PHOTOGRAPHY	217 LEONARD PLACE 1420 LINDEN AVE		KNOXVILLE KNOXVILLE	TN TN	FINDS
37917	1007214106 1004781832	TND034710244	TRACY PHOTOGRAPHY TRACY PHOTOGRAPHY	1420 LINDEN AVE		KNOXVILLE	TN	RCRA-NonGen
37917	S116233299			2426 LINDEN AVENUE		KNOXVILLE	TN	

ZIP	EDR-ID	Facility ID	Name	Address	Map/Dir/Dist	City	State	Databases
37917 37917 37917 37917	\$116233310 \$116233383 1003868756 U004184212	TND981028228	FOOTE MINERAL/LORAINE ST. SITE LONSDALE ELEMENTARY	2446 LINDEN AVENUE 2601 LINDEN AVENUE LORAINE ST. S, ADJACENT TO I40 1317 LOUISIANA AVENUE	**	KNOXVILLE KNOXVILLE KNOXVILLE	TN TN TN TN	CERCLIS-NFRAP HIST UST
37917 37917 37917 37917 37917	1015424455 S101134999 U004119308 S104780704 U002099687	2-470278 2470278 2-470278	GREYHOUND LINES INC GREYHOUND LINES, INC. GREYHOUND BUS TERMINAL GREYHOUND LINES INC	3221 LUWANA LN 100 MAGNOLIA AVE 100 MAGNOLIA AVENUE 100 MAGNOLIA AVENUE 100 MAGNOLIA AVENUE	**	KNOXVILLE KNOXVILLE KNOXVILLE KNOXVILLE KNOXVILLE	TN TN TN TN TN	HIST_LUST CO NPDES, LUST, UST LUST TRUST HIST UST
37917 37917 37917 37917 37917	1015160650 1000353646 U002099953 S101134985 U003083375	110008124519 2-470923 2-470150 2-470150	K-TRANS KNOXVILLE INC. W.T. CRUTCHER OPS AND MAINT. FACILI' DIRECT #7640 DIRECT #7640	112 W MAGNOLIA AVE 1135 EAST MAGNOLIA AVENUE 1135 MAGNOLIA AVENUE 1198 E MAGNOLIA AVE 1198 E. MAGNOLIA AVE		KNOXVILLE KNOXVILLE KNOXVILLE KNOXVILLE KNOXVILLE	TN TN TN TN TN	ICIS, RCRA-CESQG, FINDS HIST UST, UST HIST_LUST CO HIST_UST, LUST TRUST,
37917 37917 37917 37917 37917	1014981322 1015181983 1009303824 U004164945 U003610595	2-470072	AUTO-CHLOR SYS OF KNOXVILLE CARL BENNETT CO INC CARL BENNETT CO INC	1200 E MAGNOLIA AVE 1207 E MAGNOLIA AVE 1414 E MAGNOLIA AVE 1512 MAGNOLIA AVENUE 1512 MAGNOLIA AVENUE	**	KNOXVILLE KNOXVILLE KNOXVILLE KNOXVILLE KNOXVILLE	TN TN TN TN TN	SSTS UST HIST UST
37917 37917 37917 37917 37917	1015242408 U004184173 S107460425 1015010271 1000916773	2471100 110004969482	KNOXVILLE CATHOLIC HIGH SCHOOL CONSUMER SERVICE ELECTRIC TRENT PRINTING CO.	1520 E MAGNOLIA AVE 1610 EAST MAGNOLIA 1801 E. MAGNOLIA 1922 E MAGNOLIA AVE 1922 MAGNOLIA AVE		KNOXVILLE KNOXVILLE KNOXVILLE KNOXVILLE KNOXVILLE	TN TN TN TN TN	HIST UST LUST TRUST, LUST RCRA-NonGen, FINDS
37917 37917 37917 37917 37917	1015293307 1000918936 1016203759 1004781898 1015309198	110004999618 110004980833 TND136894433	HANSARD MACHINE CO., INC BRADY TOOL SERVICE INC BRADY TOOL SERVICE INC	1925 E MAGNOLIA AVE 1929 MAGNOLIA AVE 2002 EAST MAGNOLIA AVENUE 2002 EAST MAGNOLIA AVENUE 2029 E MAGNOLIA AVE		KNOXVILLE KNOXVILLE KNOXVILLE KNOXVILLE KNOXVILLE	TN TN TN TN TN	RCRA-NonGen, FINDS FINDS RCRA-CESQG
37917 37917 37917 37917	1000369822 U004184139 1015311883 U003610994	110004986105 2-470939	ALERT TRANSMISSION SERVICE INC ALERT AUTO TRANSMISSION SERVICE ROBERTS FUNERAL HOME, INC.	2029 MAGNOLIA AVE NE 2029 MAGNOLIA AVENUE 2045 E MAGNOLIA AVE 2112 MAGNOLIA AVENUE	**	KNOXVILLE KNOXVILLE KNOXVILLE KNOXVILLE	TN TN TN TN	RCRA-NonGen, FINDS HIST UST HIST UST
37917 37917 37917 37917 37917	U004165405 U004164948 U003610598 1015018278 1004782234	2-470076 110001865679	ROBERTS FUNERAL HOME, INC. CITY AUTO GLASS CITY AUTO GLASS JUDY'S DRY CLEANERS	2112 MAĞNOLIA AVENÜE 2128 MAGNOLIA AVENÜE 2128 MAGNOLIA AVENÜE 2135 E MAGNOLIA AVE 2135 E MAGNOLIA AVE	**	KNOXVILLE KNOXVILLE KNOXVILLE KNOXVILLE KNOXVILLE	TN TN TN TN TN	UST UST HIST UST RCRA-CESQG, FINDS
37917 37917 37917	1000914968 S101134981 U002099633	110004957752 2-470141 2-470141	WALKER PRINTING COMPANY, INC. MAGNOLIA AMOCO FOOD SHOP EZ FOOD MART	214 W. MAGNOLIA AVE. 2310 E MAGNOLIA AVE 2310 EAST MAGNOLIA AVENUE		KNOXVILLE KNOXVILLE KNOXVILLE	TN TN TN	RCRA-NonGen, FINDS HIST_LUST CO HIST UST, LUST TRUST, LUST, UST
37917 37917 37917 37917 37917	U003610724 U004165086 U003610723 1000916211 1015353987	2-470332 2-470331 110004966369	HUBER'S CAR WASH HUBER'S CAR WASH HUBER'S CAR WASH INC HUBERS AUTOWASH INC	2350 MAGNOLIA 2350 MAGNOLIA 2350 MAGNOLIA 2350 MAGNOLIA AVE 2400 E MAGNOLIA AVE		KNOXVILLE KNOXVILLE KNOXVILLE KNOXVILLE KNOXVILLE	TN TN TN TN TN	HIST ÜST UST HIST UST RCRA-NonGen, FINDS
37917 37917 37917 37917 37917	U002099594 U003610557 U004164903 1015400600 U002099776	2-470051 2-470004 2-470477	THUMBS UP MARKET TEXACO TEXACO CHEVRON QUICK MART	2400 EAST MAGNOLIA AVENUE 2825 MAGNOLIA AVENUE 2825 MAGNOLIA AVENUE 300 W MAGNOLIA AVE 3039 MAGNOLIA AVENUE		KNOXVILLE KNOXVILLE KNOXVILLE KNOXVILLE KNOXVILLE	TN TN TN TN TN	HIST UST, UST HIST UST UST HIST UST, LUST, UST
37917 37917 37917 37917 37917	1015478516 1000883066 U003032134 U004111079 1015604981	110007845591 2-470630 2470630	SOUTH CENTRAL-KNVL TNMA BST KNOX M AND T #81250 AT AND T KNOX M AND T 81250	410 E MAGNOLIA AVE 410 MAGNOLIA AVE 410 MAGNOLIA AVENUE 410 MAGNOLIA AVENUE 700 E MAGNOLIA AVE	** **	KNOXVILLE KNOXVILLE KNOXVILLE KNOXVILLE KNOXVILLE	TN TN TN TN TN	RCRA-NonGen, FINDS HIST UST, LUST UST
37917 37917 37917 37917 37917	1015606915 S107460396 U003611032 U004165447 1006380882	2470993 2-470993 110013323616	MAGNOLIA SERVICE STATION MAGNOLIA SERVICE STATION MAGNOLIA SERVICE STATION AUTO-CHLOR SYSTEM OF KNOXVILLE	702 E MAGNOLIA AVE 702 E. MAGNOLIA AVE. 702 EAST MAGNOLIA AVENUE 702 EAST MAGNOLIA AVENUE 718 MAGNOLIA AVE		KNOXVILLE KNOXVILLE KNOXVILLE KNOXVILLE KNOXVILLE	TN TN TN TN TN	LUST HIST UST, LUST TRUST UST FINDS
37917 37917 37917 37917 37917	1004597852 S113246587 1000919581 1015400891 U004165566	110007842978	AUTO-CHLOR SYSTEM OF KNOXVILLE EAST KNOXVILLE DIALYSIS CENTER OKLAHOMA INSTALLATION CO LOWE'S OF EAST KNOXVILLE 1544	718 MAGNOLIA AVENUE EAST MAGNOLIA AVENUE 3000 MALL ROAD NORTH DILLARD'S 3000 S MALL RD NE 3100 SOUTH MALL ROAD	**	KNOXVILLE KNOXVILLE KNOXVILLE KNOXVILLE KNOXVILLE	TN TN TN TN TN	SSTS NPDES RCRA-NonGen, FINDS UST
37917 37917 37917	U003855063 2010105753 U003611121	2-471285 2-471208	LOWE'S HOME CENTER MARATHON DANIEL A ROBINSON	3100 SOUTH MALL ROAD MARATHON 1310 MCCALLA AVENUE	**	KNOXVILLE KNOXVILLE KNOXVILLE	TN TN TN	HIST UST HMIRS HIST UST

ZIP	EDR-ID	Facility ID	Name	Address	Map/Dir/Dist	City	State	Databases
37917	U004165551		DANIEL A ROBINSON	1310 MCCALLA AVENUE	**	KNOXVILLE	TN	UST
37917	1000916330	110004966975	ULTRA ELECTRONICS INC	3434 MCCALLA AVENUE		KNOXVILLE	TN	RCRA-NonGen, FINDS
37917	S111812276		MERCHANT DRIVE GAS MAIN REPLACEM	MERCHANT DRIVE AND ADJACENT ROAD	**	KNOXVILLE	TN	NPDES
37917 37917	1004782702 1000917389	110005004887 110004972799	METRO PAINTING COMPANY INC	110 METROPLEX COURT 1111 MITCHELL AVE		KNOXVILLE KNOXVILLE	TN TN	RCRA-NonGen, FINDS RCRA-NonGen, FINDS
37917	S110676784	110004972799	PAPER STOCK DEALER INC PAPERSTOCK DEALERS, INC.	1111 MITCHELL AVE		KNOXVILLE	TN	RCRA-NonGen, FINDS
37917	1000915909	110004964165	AUTOMOTIVE MACHINE SHOP INC	1111 MITCHELL ST. 2501 MITCHELL ST		KNOXVILLE	TN	RCRA-NonGen, FINDS
37917	U004165217	110001001100	R E A EXPRESS	2530 MITCHELL		KNOXVILLE	ŤŇ	UST
37917	U003610839	2-470538	R E A EXPRESS	2530 MITCHELL		KNOXVILLE	TN	HIST UST
37917	S107859990		PEMBERTON TRUCK LINES INC	2530 MITCHELL ST		KNOXVILLE	TN	NPDES
37917	U003610827	2-470507	PEMBERTON TRUCK LINES INC	2530 MITCHELL ST.		KNOXVILLE	TN	HIST UST
37917	1004783049	TNR000011247	SPECIALTY TRANSPORT INC	2530 MITCHELL STREET		KNOXVILLE	TN	PADS, RCRA-NonGen
37917 37917	1004782819 1000918312	110005007474 110004978178	PEMBERTON TRUCK LINES INC NIFTY LETTER SHOP	2530 MITCHELL STREET 119 W MORELIA		KNOXVILLE KNOXVILLE	TN TN	RCRA-NonGen, FINDS RCRA-NonGen, FINDS
37917	S116232535	110004370170	THE TEXT OF OF	131 EAST MORELIA AVENUE		KNOXVILLE	TN	NOTO (Noticell, 1 inde
37917	S110676655		A.N.A. PALLET	202 W. MORELIA AVE.		KNOXVILLE	TN	
37917	1016241249	110007847152	CITY LUMBER COMPANY, INC.	214 W MORELIA AVE		KNOXVILLE	TN	FINDS
37917	1016241292	110007847722	KNOXVILLE STRUCTURAL STEEL CO.	301 W MORELIA AVE		KNOXVILLE	TN	FINDS
37917	1015567393	440004005005	MA TRANSCORP	600 MORGAN ST		KNOXVILLE	TN	DODANI O FINDO
37917	1000916149	110004965985 TND049473143	MA-TRAN CORP	5209 NATIONAL DRIVE 1500 NINTH AVE NE		KNOXVILLE KNOXVILLE	TN TN	RCRA-NonGen, FINDS RCRA-NonGen
37917 37917	1000916397 1016203688	110004967411	POWE TRANSFER & LEASING CO	1500 NINTH AVE NE 1500 NINTH AVE NE		KNOXVILLE	TN	FINDS
37917	U004165285	110004307411	ROWE TRANSFER & LEASING CO ROWE TRANSFER & LEASING CO STANDARD GLASS AND SUPPLY CO INC	300 08 NORTH BROADWAY		KNOXVILLE	TN	UST
37917	U003610646	2-470183	PARK CITY EXXON 56170	929 NORTHERN CHERRY		KNOXVILLE	TN	HIST UST
37917	U004165002		PARK CITY EXXON 56170 PARK CITY EXXON 56170	929 NORTHERN CHERRY	**	KNOXVILLE	TN	LUST, UST
37917	S101134990	2-470183	PARK CITY EXXON 56170	929 NORTHERN CHERRY	**	KNOXVILLE	TN	HIST_LUST CO
37917	U004165120	0.470004	KMART 4033	NORTHGATE SHOPPING CENTER	**	KNOXVILLE	TN	UST
37917 37917	U003610754 S111794193	2-470384	KMART #4033 PHASE 2 SANITARY SEWER REHABILITAT	NORTHGATE SHOPPING CENTER NORTHGATE SHOPPING CENTER PARKIN	**	KNOXVILLE KNOXVILLE	TN TN	HIST UST NPDES
37917	S104780802	2470614	SHORES MARKET	NORTHSHORE DRIVE	**	KNOVILLE	TN	LUST TRUST
37917	1016241247	110007847134	NOLEN PRODUCTS INC.	P O BOX 3393	**	KNOXVILLE	TN	FINDS
37917	1000914857	TND003374543	NOLEN PRODUCTS INC.	P O BOX 3393		KNOXVILLE	ŤŇ	RCRA-NonGen
37917	1016242701	110007865435	BROWN MEDICINE CO. 2416 WOODBINE /	P. O. BOX 3345	**	KNOXVILLE	TN	FINDS
37917	1000917955	TND074911009	BROWN MEDICINE CO. 2416 WOODBINE /	P. O. BOX 3345		KNOXVILLE	<u>TN</u>	RCRA-NonGen
37917	S116233781	440004005004	OT MADY O MEDICAL OFFITED INC	3504 OAK BRANCH CIRCLE		KNOXVILLE	TN	DODA OFOCO FINIDO
37917 37917	1000296207 U002099831	110004965921 2-470592	ST MARY'S MEDICAL CENTER, INC ST. MARY'S HEALTH SYSTEM, INC.ATTN E	900 EAST OAK HILL AVENUE 900 EAST OAK HILL AVENUE		KNOXVILLE KNOXVILLE	TN TN	RCRA-CESQG, FINDS HIST UST
37917	1006811614	110014439429	MEDALLION SIGN COMPANY, INC.	205 WEST OKLAHOMA AVENUE		KNOXVILLE	TN	RCRA-NonGen, FINDS
37917	S116233277	110011100120	MEDICEION CION COM 7 NVI, INC.	238 EAST OKLAHOMA AVENUE		KNOXVILLE	TN	rtoru t rtorioon, r mado
37917	1000917929	110004975894	AUSTIN BOAT COMPANY	317 OKLAHOMA AVENUE		KNOXVILLE	TN	RCRA-NonGen, FINDS
37917	S116234014			417 EAST OKLAHOMA AVENUE		KNOXVILLE	TN	
37917	1000883061	TND000646018	PRAXAIR, INC	OLD HICKORY BLVD. NASHVILLE	**	KNOXVILLE	TN	RCRA-NonGen
37917 37917	1016341417	110032746456	PRAXAIR, INC	OLD HICKORY BLVD. NASHVILLE	**	KNOXVILLE KNOXVILLE	TN TN	FINDS NPDES
37917	S111792670 1016707889	110056965967	NORTH KNOXVILLE BAPTIST CHURCH HUDSON MATERIALS CO	217 WEST OLDHAM AVENUE 405 WEST OLDHAM AVE NW		KNOXVILLE	TN	FINDS
37917	1016949784	11000000000	HUDSON MATERIALS COMPANNY	405 WEST OLDHAM AVE., N.W.		KNOXVILLE	TN	TSCA
37917	1014199358		HUDSON MATERIALS CO - KNOXVILLE EN	405 WEST OLDHAM AVENUE		KNOXVILLE	ŤŇ	TSCA
37917	S107861403		HUDSON MATERIALS COMPANY - EMULS	405 WEST OLDHAM AVENUE NW		KNOXVILLE	TN	NPDES
37917	U004165131		KNOXVILLE EMULSION	OLDHAM AVENUE NORTHWEST	**	KNOXVILLE	<u>TN</u>	UST
37917	U003610765	2-470399	KNOXVILLE EMULSION	OLDHAM AVENUE NORTHWEST	**	KNOXVILLE	TN	HIST UST
37917 37917	1000914959 S116233197	110004957690	PAYNE W N & SONS	2004 PAIGE ST 2219 PAIGE STREET		KNOXVILLE KNOXVILLE	TN TN	RCRA-NonGen, FINDS
37917	S116233319			2463 PARKVIEW AVENUE		KNOXVILLE	TN	
37917	1000914856	110004957075	KNOXVILLE VENETIAN BLIND CO.	1317 PEMBROKE AVENUE		KNOXVILLE	TN	RCRA-NonGen, FINDS
37917	1000915031	TND003386596	GENERAL PARTS CORPORATION	PHOSPHATE 3.55 OIL & GREASES	**	KNOXVILLE	TN	RCRA-NonGen
37917	S116232630			1417 PICKETT AVENUE		KNOXVILLE	TN	
37917	1000915920	110004964281	OAKES DENTAL LAB	3806 POWERS AVENUE		KNOXVILLE	TN	RCRA-NonGen, FINDS
37917 37917	1000915917 1003868695	110004964245 TND980848071	IRWIN DENTAL LABORATORY FOOTE MINERAL CO/PROCTOR ST SITE	3814 POWERS ST PROCTOR ST BTWN CENTURY & MDBK	**	KNOXVILLE KNOXVILLE	TN TN	RCRA-NonGen, FINDS CERCLIS-NFRAP
37917	S104780735	2471075	SKYLINE TRANSPORTATION	131 QUINCY AVE		KNOXVILLE	TN	LUST TRUST
37917	U004165479	_ TI 1010	SKYLINE TRANSPORTATION	131 QUINCY AVE	**	KNOXVILLE	TN	LUST, UST
37917	S101135060	2-471075	W H REED	131 QUINCY AVE		KNOXVILLE	ŤŇ	HIST_LUST CO
37917	U002100020	2-471075	W H REED	131 QUINCY AVENUE		KNOXVILLE	TN	HISTUST
37917	U004164982	0.4=0.4.5	DEMPSTER SYSTEMS INC	201 QUINCY AVENUE	**	KNOXVILLE	TN	UST
37917	U003610625	2-470146	DEMPSTER SYSTEMS INC	201 QUINCY AVENUE	**	KNOXVILLE	TN	HIST UST
37917	1010352186	110030909685	PROGRESS VANGUARD CORPORATION	201 QUINCY AVENUE, BUILDING 30		KNOXVILLE	TN	FINDS
37917 37917	1001120863 S107860788	110005002442	CAE VANGUARD INC PROGRESS RAIL SERVICES	201 W QUINCY AVE BLDG #1 201 WEST QUINCY AVENUE, BUILDING 30		KNOXVILLE KNOXVILLE	TN TN	RCRA-NonGen, FINDS NPDES
37917	S111807232		KNOXVILLE AND HOLSTON RIVER RAILRO	300 W. QUINCY AVE.		KNOXVILLE	TN	NPDES
37917	1000361687	TND003374980	DEMPSTER SYSTEMS, INC	QUINCY AVE AT SOUTHERN RAILWAY	**	KNOXVILLE	TN	RCRA-NonGen
37917	1016241253	110007847205	DEMPSTER SYSTEMS, INC	QUINCY AVE AT SOUTHERN RAILWAY	**	KNOXVILLE	TN	FINDS

ZIP	EDR-ID	Facility ID	Name	Address	Map/Dir/Dist	City	State	Databases
37917	1010451653	110031397030	KNOXVILLE & HOLSTON RIVER RAILROAL	301 W. QUINCY, BUILDING 32	**	KNOXVILLE	TN	FINDS
37917 37917	S116233182 U002099644	2-470165	EAGLE DISTRIBUTING CO.	219 RADFORD PLACE 310 RADFORD PLACE		KNOXVILLE KNOXVILLE	TN TN	HIST UST, LUST, UST
37917	U003610624	2-470140	DEL-AIR SERVICE CO.	340 RADFORD PLACE		KNOX\/II I F	TN	HIST UST
37917	U004164981		DEL AIR SERVICE CO.	340 RADFORD PLACE		KNOXVILLE	TN	UST
37917 37917	1000917405	110004972888 110004980110	KINGSDOWN, INC. KNOXVILLE GENERATOR	509 RADFORD PLACE 308 RANDOLPH ST		KNOXVILLE KNOXVILLE	TN TN	RCRA-NonGen, FINDS
37917	1000439419 S107460840	k479060	KNOXVILLE GENERATOR KNOXVILLE GENERATOR	308 RANDOLPH ST 308 RANDOLPH STREET		KNOXVILLE	TN	RCRA-NonGen, FINDS LUST
37917	1016134963	110007852984	PSC METALS	822 RICHARDS STREET		KNOXVILLE	TN	FINDS
37917	1000915918	TND034699686	PSC METALS, INC	822 RICHARDS STREET		KNOXVILLE	TN	CERCLIS, RCRA-NonGen
37917 37917	1001120896 1000914852	110005002745 TND003374089	KNOXVILLE UTILITIES BOARD RICHMOND L. & M. ORNAMENTAL IRON CO, INC.	651 RICHMOND AVENUE 180.1 N S01D81 Y Y Y		KNOXVILLE KNOXVILLE	TN TN	RCRA-NonGen, FINDS RCRA-NonGen
37917	1000218176	TND987767860	DIVERSIFIED WASTE MANAGEMENT, INC.	10203.6 N S01T16 Y Y Y		KNOXVILLE	TN	RCRA-NonGen
37917	1000370963	TND071518971	DIVERSIFIED WASTE MANAGEMENT, INC. SHERWIN WILLIAMS CO	10203.6 N S01T16 Y Y Y 163. N S01T50T16 Y Y Y	**	KNOXVILLE	TN	RCRA-NonGen
37917	1016242591 1000915929	110007864114 TND034711630	SHERWIN WILLIAMS CO WATSON FURNITURE SHOP WATSON FURNITURE SHOP	163. N S01T50T16 Y Y Y	**	KNOXVILLE KNOXVILLE	TN TN	FINDS BCBA NonCon
37917 37917	1016241686	110007853055	WATSON FURNITURE SHOP	249. N S01T63 Y Y Y 249. N S01T63 Y Y Y	**	KNOXVILLE	TN	RCRA-NonGen FINDS
37917	1000118827	TND095055505	BBC INCPARK HOSIERY DIVISION OF GE	183 N S02T63		KNOXVILLE	TN	RCRA-NonGen
37917	S116233266			236 EAST SCOTT AVENUE 712 EAST SCOTT AVENUE		KNOXVILLE	TN	
37917 37917	S116234474 U003608618	0-470950	TN. DEPT. OF CONSV/DIV OF FOR	500 SHARPE RIDGE MEMORIAL ROAD	**	KNOXVILLE KNOXVILLE	TN TN	HIST UST
37917	U004162605	0 47 0300	TN. DEPT. OF CONSV/DIV OF FOR	500 SHARPE RIDGE MEMORIAL ROAD	**	KNOXVILLE	TN	UST
37917	U002099886	2-470730	WBIR TV TRANSMITTER BLDG.	601 SHARPS RIDGE MEMORIAL PARKWAY	**	KNOXVILLE	TN	HIST UST, UST
37917	1000256677	110004989246	CABINET CRAFT CORP.	1116 N. SIXTH AVE.		KNOXVILLE	TN TN	RCRA-NonGen, FINDS
37917 37917	S116233886 1015148669			3821 SKYLINE DRIVE 109 E SPRINGDALE AVE		KNOXVILLE KNOXVILLE	TN	
37917	1000197471	TND981857774	YALE MATERIAL HANDLING CORP	1605 9TH ST		KNOXVILLE	TN	RCRA-NonGen
37917	1000224323	110004978203	SAFETY KLEEN	826 STEWART		KNOXVILLE	TN	CORRACTS, CERCLIS-NFRAP,
37917	U004165248		SAFETY-KLEEN CORP (3-080-01)	826 STEWART		KNOXVILLE	TN	RCRA-NonGen, FINDS LUST, UST
37917	U003610864	2-470590	SAFETY-KLEEN CORP (3-080-01)	826 STEWART		KNOXVILLE	TN	HIST UST
37917	1000914963	TND003381381	KNOXVILLE STRUCTURAL STEEL CO.	120. N T07 Y Y Y		KNOXVILLE	TN	RCRA-NonGen
37917	1000919221	110008130726	RUTHERFORD TYPESETTING	24 N T07		KNOXVILLE	TN	RCRA-NonGen, FINDS
37917 37917	1000916145 S116233406	TND042454694	G & A PALMER INC	1118.1 N T18 Y Y Y 2623 TECOMA DRIVE		KNOXVILLE KNOXVILLE	TN TN	RCRA-NonGen
37917	1015392724			2903 TECOMA DR		KNOXVILLE	TN	
37917	S116233487	TNIDOGGGGGGG	OCCUPED INDUCATION OFF	2903 TECOMA DR 2823 TEEPLE STREET 900 TENNESSEE AVENUE		KNOXVILLE	TN	DODA N. O
37917 37917	1008196208 U004162575	TNR000013003	COSTER INDUSTRIAL SITE KNOXVILLE NATIONAL CEMETERY	939 TYSON ST.		KNOXVILLE KNOXVILLE	TN TN	RCRA-NonGen UST
37917	U003608578	0-470405	KNOXVILLE NATIONAL CEMETERY	939 TYSON ST.		KNOXVILLE	TN	HIST UST
37917	1000916775	110009447660	VALLEY MACHINE WORKS	4205 VALLEY VIEW RD		KNOXVILLE	TN	RCRA-NonGen, FINDS
37917 37917	1000917735 1000914952	TND071530695 110004957627	DAR-KER COMPANY THE W. L. HUNTER & SON PRINTERS	4205 VALLEY VIEW ROAD		KNOXVILLE KNOXVILLE	TN TN	RCRA-NonGen RCRA-NonGen, FINDS
37917	1016242118	110004957627	TYPE HOUSE INC THE	4314 VALLEYVIEW RD 3720-1/2 WALKER BOULEVARD	**	KNOXVILLE	TN	FINDS
37917	1000916683	TND055580260	TYPE HOUSE INC THE	3720-1/2 WALKER BOULEVARD		KNOXVILLE	TN	RCRA-NonGen
37917	1000914531	110004954853	WISE ROBERT W INC	3726 WALKER BLVD		KNOXVILLE	TN	RCRA-NonGen, FINDS
37917 37917	1015503838 1000310379	110009446313	STANDARD KNITTING MILL	4532 WALKER BLVD 1400 WASHINGTON AVE		KNOXVILLE KNOXVILLE	TN TN	RCRA-NonGen, FINDS
37917	1012128029	110003440010	STANDARD KNITTING MILL	1400 WASHINGTON AVENUE		KNOXVILLE	TN	US BROWNFIELDS
37917	1015221430	T11D000001001	TENNESSEE BRESS 1110	1404 WASHINGTON PIKE		KNOXVILLE	TN	DOD 44 / 000
37917 37917	1000876126 1016131907	TND003381084 110001859800	TENNESSEE PRESS, INC. TENNESSEE PRESS	1501 WASHINGTON AVE 1501 WASHINGTON AVENUE		KNOXVILLE KNOXVILLE	TN TN	RCRAInfo-SQG FINDS
37917	1015253427	110001003000	TENNEGOLE I NEGO	1603 WASHINGTON AVE		KNOXVILLE	ŤŇ	1 11450
37917	1000883599	110004985865	MARSHALL'S TRANSMISSION	1603 WASHINGTON AVE		KNOXVILLE	TN	RCRA-NonGen, FINDS
37917 37917	S116232839 S116233078			1626 WASHINGTON AVENUE 2019 WASHINGTON AVENUE		KNOXVILLE KNOXVILLE	TN TN	
37917	S116233147			2110 WASHINGTON AVENUE		KNOXVILLE	TN	
37917	S116233253			2331 WASHINGTON AVENUE		KNOXVILLE	TN	
37917 37917	1015353944 U004165180		NORTH HILLS AMOCO	2400 WASHINGTON PIKE 2400 WASHINGTON PIKE		KNOXVILLE KNOXVILLE	TN TN	LUST, UST
37917	U003610809	2-470478	NORTH HILLS AMOCO NORTH HILLS AMOCO	2400 WASHINGTON PIKE 2400 WASHINGTON PIKE		KNOXVILLE	TN	HIST UST
37917	S116233291			2413 WASHINGTON AVENUE		KNOXVILLE	TN	
37917	S116233359			2528 WASHINGTON AVENUE		KNOXVILLE	TN	
37917 37917	S116233363 1015388152			2544 WASHINGTON AVENUE 2824 WASHINGTON PIKE		KNOXVILLE KNOXVILLE	TN TN	
37917	U002099884	2-470726	WASHINGTON PIKE 66	2824 WASHINGTON PIKE		KNOXVILLE	TN	HIST UST, LUST TRUST,
								LUST, UST
37917 37917	S101135035 1015035363	2-470726	WASHINGTON PIKE BP	2824 WASHINGTON PIKE 2900 WASHINGTON PIKE		KNOXVILLE KNOXVILLE	TN TN	HIST_LUST CO
37917	1015422335			3201 WASHINGTON PIKE		KNOXVILLE	TN	
37917	1000916992	110004970737	MARY-PAUL BEAD MFG INC	4101 WASHINGTON PIKE		KNOXVILLE	ŤŇ	RCRA-NonGen, FINDS

ZIP	EDR-ID	Facility ID	Name	Address	Map/Dir/Dist	City	State	Databases
37917 37917	1000916468 S117039990	110004967796	MANNIS DAVID C BREADBOX #44	4230 WASHINGTON PIKE 5014 WASHINGTON PIKE		KNOXVILLE KNOXVILLE	TN TN	RCRA-NonGen, FINDS LUST
37917	U004149770		BREADBOX 44	5014 WASHINGTON PIKE		KNOXVILLE	TN	UST
37917	U002016257	2-470378	BREAD BOX #44	5020 WASHINGTON PIKE		KNOXVILLE	TN	HIST UST
37917 37917	U004165115 1008300894	110021921483	BREAD BOX 44 RITTA SCHOOL	5020 WASHINGTON PIKE 6228 WASHINGTON PIKE		KNOXVILLE KNOXVILLE	TN TN	LUST, UST FINDS
37917	S107861067		RITTA SCHOOL WWTP	6228 WASHINGTON PIKE		KNOXVILLE	TN	NPDES
37917 37917	S116234465 S116234586			709 WATAUGA AVENUE 804 WELLS AVENUE		KNOXVILLE KNOXVILLE	TN TN	
37917	1000397303	110004968642	ADCO SIGNS INCORPORATED	2552 WESTERN AVENUE		KNOXVILLE	TN	RCRA-NonGen, FINDS
37917	1000916624	TND053987541	ADCO SIGNS INCORPORATED	2552 WESTERN AVENUE		KNOXVILLE	TN	RCRA-NonGen
37917 37917	U003611017 U004165430	2-470974	THE BAILEY CO. THE BAILEY CO.	2340 WHEELER ST. NORTHEAST 2340 WHEELER ST. NORTHEAST		KNOXVILLE KNOXVILLE	TN TN	HIST UST UST
37917	U004184202		WHITTLE SPRINGS MIDDLE	WHITE OAK LANE	**	KNOXVILLE	TN	HIST UST
37917 37917	S116232910 1015346484			1728 WHITTLE SPRINGS ROAD 2314 WHITTLE SPRINGS RD		KNOXVILLE KNOXVILLE	TN TN	
37917	U004184197		WEIGEL'S 7	2508 WHITTLE SPRINGS ROAD		KNOXVILLE	TN	LUST, UST
37917 37917	U002099913	2-470793 2-470226	WEIGEL'S #7 FIRE STATION #11	2508 WHITTLE SPRING ROAD		KNOXVILLE KNOXVILLE	TN TN	HIST UST HIST UST
37917	U003610664 U004165020	2-470220	FIRE STATION #11 FIRE STATION 11	2600 WHITTLE SPRING ROAD 2600 WHITTLE SPRING ROAD		KNOXVILLE	TN	UST
37917	U004165473	0.4=4000	JOHNNY CHEVRON	2700 WHITTLE SPRINGS ROAD		KNOXVILLE	TN	LUST, UST
37917 37917	U002016254 U002099595	2-471063 2-470053	JOHNNY CHEVRON INDU SAI 6	2700 WHITTLE SPRINGS ROAD 2901 WHITTLE SPRINGS ROAD		KNOXVILLE KNOXVILLE	TN TN	HIST UST HIST UST, LUST, UST
37917	1015050461			3700 WHITTLE SPRINGS RD		KNOXVILLE	TN	
37917 37917	U003610829 U004165203	2-470510	PETTY'S ROAD SIDE MARKET PETTY'S ROAD SIDE MARKET	2829 WHITTLES SPRINGS ROAD 2829 WHITTLES SPRINGS ROAD		KNOXVILLE KNOXVILLE	TN TN	HIST UST UST
37917	S116233684		PETIT S ROAD SIDE MARKET	3223 WILDERNESS ROAD		KNOXVILLE	TN	031
37917	S116233244			2317 WILSON AVENUE		KNOXVILLE	TN	
37917 37917	1015399995 U003610887	2-470628	WESTHILLS C.O GLC #81257	300 WINONA ST 1701 SOUTH WINSTON ROAD		KNOXVILLE KNOXVILLE	TN TN	HIST UST
37917	U004165277	2 47 0020	WESTHILLS C.O. GLC 81257	1701 SOUTH WINSTON ROAD		KNOXVILLE	TN	UST
37917 37917	S116232953			1805 WOODBINE AVENUE		KNOXVILLE KNOXVILLE	TN	
37917	1015322794 S116233249			2115 WOODBINE AVE 2322 WOODBINE AVENUE		KNOXVILLE	TN TN	
37917	S107460321	2470670	FORMER THONI SITE	100 W WOODLAND		KNOXVILLE	TN	LUST
37917 37917	U004165301 1015168580		FORMER THONI SITE	100 WEST WOODLAND 115 W WOODLAND AVE		KNOXVILLE KNOXVILLE	TN TN	UST
37917	1015186136			122 W WOODLAND AVE		KNOXVILLE	TN	
37917 37917	1015040775 U004165525		COX MOTORS	312 E WOODLAND AVE 908 WOODLAND ST.	**	KNOXVILLE KNOXVILLE	TN TN	LUST, UST
37917	1015105846		COX MOTORS	916 E WOODLAND AVE		KNOXVILLE	TN	2031, 031
37917	1015135407	0.474000	MAIOY OO LIMBY AND DUDI IO MODIYO	1037 WRAY ST		KNOXVILLE	TN	LUCTLICT
37917 37917	1001183890 1000917980	2-471028 110004976161	KNOX CO HWY AND PUBLIC WORKS SERENE MANOR HOSPITAL INC	1213 WRAY STREET 970 WRAY AVE		KNOXVILLE KNOXVILLE	TN TN	HIST UST, UST RCRA-NonGen, FINDS
37917	S111812271		RIVERLINE GAS AND WATER MAIN REPLA	WRAY ST., BAXTER AVE., E. ANDERSON /	**	KNOXVILLE	TN	NPDES
37917	1001493980	110005007250	ENVIRONMENTAL COMPLIANCE CORPOR	1518 WRIGHT STREET		KNOXVILLE	TN	RCRA-NonGen, FINDS, SWF/LF
37917	U002099846	2-470629	SOUTH CENTRAL KNVLTNYH	131 YOUNG HIGH PK		KNOXVILLE	TN	HIST UST, LUST, UST
37920 37920	1009662185	110027668913	ROSS TRUCKING CO, L.P.		**	KNOXVILLE	TN TN	FINDS
37920	1009699328 1009657866	110027651832 110027697678	FIRE STATION #19 GULF SERVICE STA #280289		**	KNOXVILLE KNOXVILLE	TN	FINDS FINDS
37920	1009696371	110027649917	KENJO #12		**	KNOXVILLE	TN	FINDS
37920 37920	1009769591 952838430	110027729527	COY STONE		**	KNOXVILLE KNOXVILLE	TN TN	FINDS ERNS
37920	1009769592	110027729563	COY STONE 1		**	KNOXVILLE	TN	FINDS
37920 37920	1009656771	110027610271	SOUTHERN COFFIN AND CASKET CO.		**	KNOXVILLE KNOXVILLE	TN	FINDS FINDS
37920 37920	1009770459 1009698114	110027770589 110027643771	RICH S BY-LO MARKET FIRE STATION #10		**	KNOXVILLE	TN TN	FINDS
37920	1009656586	110027607418	DAVID WITHERSPOON INC		**	KNOXVILLE	TN	FINDS
37920 37920	1009660820 1009657267	110027651921 110027656579	TRAILWAYS INC EAST TENNESSEE BAPTIST HOSPITAL		**	KNOXVILLE KNOXVILLE	TN TN	FINDS FINDS
37920	1009766973	110027775183	BELL SOUTH TELECOMMUNICATIONS #81		**	KNOXVILLE	TN	FINDS
37920	1009781801	110027768841	BEVERAGE CONTROL INC		**	KNOXVILLE	TN	FINDS
37920 37920	1009663248 1009787539	110027705909 110027787205	HIGGINBOTHAM AUTOMOTIVE CARGO OIL CO., INC.		**	KNOXVILLE KNOXVILLE	TN TN	FINDS FINDS
37920	1009656194	110027620652	SIMPSON INC		**	KNOXVILLE	TN	FINDS
37920 37920	1009693772 1009739656	110027719388 110027737554	DOWNTOWN ISLAND AIRPORT MAPCO EXPRESS 1133		**	KNOXVILLE KNOXVILLE	TN TN	FINDS FINDS
37920	1009655849	110027618709	COLONIAL TIRE CO		**	KNOXVILLE	TN	FINDS
37920 37920	1009773201 1009697778	110027741996 110027704161	MAYO SEED CO TENNESSEE ASPHALT CO.		**	KNOXVILLE KNOXVILLE	TN TN	FINDS FINDS
01320	1000001110	110021104101	TENTILOGEE / TOT TIME! OO.			MONVILLE	114	

ZIP	EDR-ID	Facility ID	Name	Address	Map/Dir/Dist	City	State	Databases
37920	1009692875 1009656934	110027735413 110027612313	KNOXVILLE FIRE STATION #13		**	KNOXVILLE	ŢŅ	FINDS
37920 37920	1009656934	110027612313	CHEVRON CARGO OIL CO, INC.		**	KNOVVIIIE	TN TN	FINDS FINDS
37920 37920	1009795976	110027787198 110027711607 110027751582 110027657756 110027659424 110027770437	ABANDONED ANCHORAGE MARINA		**	KNOXVILLE KNOXVILLE	TN	FINDS
37920	1009773293	110027711007	MIDWAY QUARRY		**	KNOXVILLE	ŤŇ	FINDS
37920	1009698195	110027657756	THONI OIL CO OF FLORIDA THRIFTY CENTER REEVES SERVICE STATION		**	KNOXVILLE KNOXVILLE	TN	FINDS
37920 37920	1009699945	110027659424	THRIFTY CENTER		**	KNOXVILLE KNOXVILLE	TN TN	FINDS FINDS
37920 37920	1009769697	110027770437	TENNESSEE TWO WAY		**	KNOXVILLE	TN	FINDS
37920 37920	1009696881	11002770437 110027641121 110027635771 110027670205 110027707444 110027632364 110027750057	KASH N KARRY		**	KNOXVILLE KNOXVILLE KNOXVILLE KNOXVILLE KNOXVILLE	TN	FINDS
37920	1009659868	110027670205	KASH N KARRY HOLLY HILLS MEMORIAL PARKS		**	KNOXVILLE	TN	FINDS
37920	1009665472	110027707444	MOUNT OLIVE AMOCO CENTRAL ELECTRIC SERVICE, INC		**	KNOXVILLE	TN	FINDS
37920 37920	1009658203	110027632364	PILOT #125		**		TN TN	FINDS FINDS
37920	1009756375	110027730007	PROPERTY AND MACHINERY INC		**	KNOXVILLE KNOXVILLE KNOXVILLE KNOXVILLE KNOXVILLE KNOXVILLE	TN	FINDS
37920 37920	1009696831	110027620509	THE PANTRY # 225		**	KNOXVILLE	TN	FINDS
37920	1009658623	110027689473	WEIGEL S #46		**	KNOXVILLE	TN	FINDS
37920 37920	1009/3362/	11002//23435	ROEHL CONSTRUCTION CO INC PILOT CORPORATION # 166		**	KNOXVILLE	TN TN	FINDS FINDS
37920	1009772075	110027747650	KMART #3360		**	KNOXVILLE	TN	FINDS
37920	1009661997	110027629010	FORMER UNOCAL SERVICE STATION		**	KNOXVILLE	TN	FINDS
37920 37920	1009795976 1009669411 1009773293 10096998195 1009699945 1009699897 1009659003 1009659083 1009658203 1009658203 1009768572 100965823 100973627 1009698319 1009698359 1009699772075 100969839 100969839 1009677598 1009677598	11002763057 110027615506 110027620509 110027689473 110027723435 110027747650 110027696358 110027629010 110027650209	KEN IO #30		**	KNOXVILLE KNOXVILLE KNOXVILLE	TN	FINDS
37920	1009770986	110027630209 110027760279 110027725399 110027756177 110027632382 110027654125 110027611840	MR. ZIP STORE # 545		**	KNOXVILLE	TN	FINDS
37920 37920	1009677598	110027725399	FREE SERVICE TIRE CO BAILEY S MARKET		**	KNOXVILLE KNOXVILLE	TN TN	FINDS FINDS
37920	1009783309	110027730177	GODDARD S MARKET		**	KNOXVILLE	TN	FINDS
37920 37920	1009661135	110027654125	DIRECT #6140		**	KNOXVILLE	TN	FINDS
37920	1009653790 2013007623	110027611840	WM S TRIMBLE CO INC		**	KNOXVILLE	TN	FINDS
37920	2013007623		VOLUNTEED ACDUALT		**	KNOXVILLE	TN	HMIRS
37920 37920	1009661021 1009658529 1009692567	11002768517	VOLUNTEER ASPHALT CLAIBORNE AND HOUSER TEXACO		**	KNOXVILLE KNOXVILLE KNOXVILLE KNOXVILLE KNOXVILLE	TN TN	FINDS FINDS
37920	1009692567	110027003703	KINGS TEXACO		**		TN	FINDS
37920 37920	1009660723 1009697114	110027702092	EAST TENNESSEE PILOT CLUB		**	KNOXVILLE	TN	FINDS
37920	1009697114	110027688517 110027665783 110027718343 110027702092 110027685119 110027691512	KORNER MARKET		**	KNOXVILLE	TN	FINDS
37920 37920	1009668709	110027691512	MICO OIL CO INC		**	KNOXVILLE KNOXVILLE KNOXVILLE KNOXVILLE KNOXVILLE KNOXVILLE	TN TN	FINDS HMIRS
37920	2013006580 1009656862 1009698991 1009659787 1009786288 1009656216 1009701226 1009673364 1009697283	110027614874	U-HAUL 77466		**	KNOXVILLE	TN	FINDS
37920	1009698991	110027614874 110027715051	FAVORITE MARKET #410		**	KNOXVILLE	TN	FINDS
37920 37920	1009659787	110027646885	LIL OLE MARKET		**	KNOXVILLE KNOXVILLE KNOXVILLE	TN	FINDS
37920 37920	1009786288	110027767432	AMERICAN LIMESTONE CO UNIVERSITY OF TN MEDICAL CENTER		**	KNOXVILLE	TN TN	FINDS FINDS
37920	1009030210	110027621602	HARRELL S CAR CARE		**	KNOXVILLE	TN	FINDS
37920	1009673364	110027719208	HARRELL S CAR CARE HILLCREST SOUTH KNOX CHAPMAN UTILITY DIST.		**	KNOXVILLE KNOXVILLE	TN	FINDS
37920	1009697283	110027734735	KNOX CHAPMAN UTILITY DIST.		**	KNOXVILLE	TN	FINDS
37920 37920	1009660639	110027674256	HACKNEY AMOCO #7		**	KNOXVILLE KNOXVILLE KNOXVILLE	TN	FINDS
37920 37920	1009657962	110027630316	SOUTH CENTRAL BELL AUTO OPERATION MARTIN S MOBIL		**	KNOXVILLE	TN TN	FINDS FINDS
37920	1009791234	110027785699	BONNY KATE ELE SCHOOL			KNOXVILLE KNOXVILLE	TN	FINDS
37920	1009770018	110027780284	BILL MAXEY BOAT DOCK		**	KNOXVILLE	TN	FINDS
37920	100969/28 1009660639 1009657982 1009768003 1009791234 1009770018 1009668164 1009736380 1009658538 1009696395 1009734642	110027715051 110027646885 110027667432 110027621802 110027688651 110027734735 110027674256 110027674256 110027754437 11002778699 110027780284 11002778094	MURPHY USA #7004		**	KNOXVILLE	TN	FINDS
37920 37920	1009736380	110027718780 110027666158 110027650218 110027738679 110027782503 110027618950	RULE AMOCO CLAIBORNE HOUSER TEXACO		**	KNOXVILLE KNOXVILLE KNOXVILLE KNOXVILLE KNOXVILLE	TN TN	FINDS FINDS
37920	1009696395	110027650218	KENJO #31		**	KNOXVILLE	TN	FINDS
37920	1009734642	110027738679	MARMON-TRANSMOTIVE		**	KNOXVILLE	TN	FINDS
37920	1009770669	110027782503	CARGILL INC SOUTHGATE AMOCO		**	KNOXVILLE	TN	FINDS
37920	1009658946	11002/618950	SOUTHGATE AMOCO GAP CREEK SCHOOL		**	KINUXVIIIE	TN TN	FINDS FINDS
37920 37920	1009692659	110027751021	LITTLE RIVER LANDING INC		**	KNOXVILLE	TN	FINDS
37920	1009658946 100965859 1009658103 1009668758	110027731621 110027658639 110027700325	NEW HOPEWELL PRIMARY SCHOOL		**	KNOXVILLE KNOXVILLE KNOXVILLE	TN	FINDS FINDS
37920	1009693064	110027749667	ANDERSON ELEMENTARY		**	KNOXVILLE	TN	FINDS
37920	952838431	110027675040	EL ENNIVEN		**	KNOXVILLE	TN	ERNS
37920 37920	1009699448 1009765438	110027675040 110027725282	FLENNIKEN STAR ENTERPRISE		**	KNOXVILLE KNOXVILLE	TN TN	FINDS FINDS
37920	1009657495	110027635646	DON H. TINSLEY CO		**	KNOXVILLE	TN	FINDS
37920	1009698371	110027704688	TANNERS AMOCO		**	KNOXVILLE	TN	FINDS
37920	1009773931	110027752545	POTTER S MARKET		**	KNOXVILLE	TN	FINDS
37920 37920	1009774870 1009699766	110027783940 110027623873	CAMPBELL AERO INC KERN S BAKERY INC		**	KNOXVILLE KNOXVILLE	TN TN	FINDS FINDS
37920	1009692450	110027623873	FERTILIZER PLANT		**	KNOXVILLE	TN	FINDS
37920	1009696365	110027649819	KENJO #10		**	KNOXVILLE	TN	FINDS
37920	1009654703	110027607515	JOE MAIDEN		**	KNOXVILLE	TN	FINDS

ZIP	EDR-ID	Facility ID	Name	Address	Map/Dir/Dist	City	State	Databases
37920	1009658246	110027637387	TENCO FEED MILL		**	KNOXVILLE	TN	FINDS
37920	1009780510	110027768495	BERRY MORTICIANS INC		**	KNOXVILLE	TN	FINDS
37920 37920	1009773856 1009656478	110027743770 110027606847	MASSEY CONSTRUCTION INC. SOUTH TRADERS LANDING, LLC.		**	KNOXVILLE KNOXVILLE	TN TN	FINDS FINDS
37920	1009696764	110027744626	BY-LO MARKET #7		**	KNOXVILLE	TN	FINDS
37920	1009768562	110027749970	PILOT #115		**	KNOXVILLE	TN	FINDS
37920	1009655794	110027617498	SMOKEY MOUNTAIN CHEVRON		**	KNOXVILLE	TN	FINDS
37920	1009657909	110027683852	HOP-IN FOOD STORE #151		**	KNOXVILLE	TN	FINDS
37920	1009658950	110027619085	SOUTHGATE MARKET		**	KNOXVILLE	TN	FINDS
37920	1009655647 1009650139	110027613303 110027603902	DOWNTOWN ISLAND AIRPORT DOYLE MIDDLE SCHOOL		**	KNOXVILLE	TN	FINDS FINDS
37920 37920	1009650139	110027679670	GARRON OIL INC.		**	KNOXVILLE KNOXVILLE	TN TN	FINDS
37920	1009692857	110027731596	GAP CREEK MARKET		**	KNOXVILLE	TN	FINDS
37920	1000917120	TND063193692	GAP CREEK MARKET KIMBERLIN HEIGHTS IND., INC.	RT 19, HODGES FERRY RD	**	KNOXVILLE	ŤŇ	RCRA-NonGen
37920	1016242343	110007861215	KIMBERLIN HEIGHTS IND., INC.	RT 19, HODGES FERRY RD	**	KNOXVILLE	TN	FINDS
37920	U004165451		KNOX CHAPMAN UTILITY DIST. KNOX CHAPMAN UTILITY DIST.	FAST 1905 JOHN SEVIER HIGHWAY	**	KNOXVILLE	TN	UST
37920	U002016404	2-471030	KNOX CHAPMAN UTILITY DIST.	EAST 1905 JOHN SEVIER HIGHWAY		KNOXVILLE	TN	HIST UST
37920	U003610910	2-470673	THONI OIL CO OF FLORIDA	RT. 29 CHAPMAN HIGHWAY	**	KNOXVILLE	TN	HIST UST
37920	U004165303	2.470592	THONI OIL CO OF FLORIDA	RT. 29 CHAPMAN HIGHWAY	**	KNOXVILLE KNOXVILLE	TN TN	UST
37920	S101135026	2-470582	RULE AMOCO	RT. 29 CHAPMAN HWY		KNOAVILLE	IIN	HIST_LUST CO, LUST TRUST, LUST
37920	\$107460351	2470792	MICO OIL CO INC	RT 3 MALONEY RD	**	KNOXVILLE	TN	LUST
37920	S107460351 U003610960	2-470792	MICO OIL CO INC	RT. 3 MALONEY ROAD	**	KNOXVILLE	ŤŇ	HIST UST
37920	U004165363		MICO OIL CO INC	RT. 3 MALONEY ROAD	**	KNOXVILLE	TN	UST
37920	1015700346			INTERSTATE 40 CAMPBELL ST	**	KNOXVILLE	TN	
37920	1015699760			HIGHWAY 95	**	KNOXVILLE	TN	
37920	1016257353	110008130664	RESORT MARKETING INC	ABNER CRUZE LANE	**	KNOXVILLE	TN	FINDS
37920 37920	1000919206 S111812162	TND990654733	RESORT MARKETING INC EAST TENNESSEE VA CEMETERY	ABNER CRUZE LANE 68.05 ACRE LOCATED ADJACENT TO THE	**	KNOXVILLE KNOXVILLE	TN TN	RCRA-NonGen NPDES
37920	1000917927	110004975876	KNOX SWEEPING SERVICES	204 AILSIE DRIVE		KNOXVILLE	TN	RCRA-NonGen, FINDS
37920	1015344492	110001010010	THIOX OTTEET ING CERTICES	2301 ALBERTA DR		KNOXVILLE	TN	redict Helicent, Finds
37920	S111812426		JOINT INSTITUTE FOR ADVANCED MATER	1709 ALCOA HIGHWAY		KNOXVILLE	TN	NPDES
37920	2009897000			1924 ALCOA HIGHWAY		KNOXVILLE	TN	ERNS
37920	1008191654		UNIVER.OF TENN.MEMOR.RESEARCH.CT	1924 ALCOA HIGHWAY		KNOXVILLE	TN	LICT
37920	U004162603		UNIVERSITY OF TN MEDICAL CENTER UNIVER.OF TENN.MEMOR.RESEARCH.CT	1924 ALCOA HIGHWAY		KNOXVILLE	TN TN	UST FTTS
37920 37920	1010011149 2008897000		UNIVER.OF TENN.WEWOR.RESEARCH.CT	1924 ALCOA HIGHWAY 1924 ALCOA HIGHWAY		KNOXVILLE KNOXVILLE	TN	ERNS
37920	U003697726	0-470921	UNIVERSITY HEALTH SYSTEMS DBA UNIV	1924 ALCOA HIGHWAY		KNOXVILLE	ŤŇ	HIST UST, AIRS
37920	S113451873	0 11 0021	UNIVERSITY HEALTH SYSTEMS INC	1924 ALCOA HIGHWAY		KNOXVILLE	TN	NPDES, LUST
37920	1000431221	110009491530	UNIV. OF TENNESSEE. GRADUATE SCHO	1924 ALCOA HIGHWAY		KNOXVILLE	TN	RCRAInfo-SQG, FINDS
37920	1010011185		UNIVERSITY OF TN.MÉMORIAL RESEARC	1924 ALCOA HIGHWAY		KNOXVILLE	TN	FTTS
37920	1008191718		UNIVERSITY OF TN.MEMORIAL RESEARC	1924 ALCOA HIGHWAY		KNOXVILLE	TN	NDDEO
37920	S113451794	TND000000244	UNIVERSITY HEALTH SYSTEMS INC	1924 ALCOA HIGHWAY 1924B ALCOA HIGHWAY		KNOXVILLE KNOXVILLE	TN TN	NPDES RCRAInfo-LQG
37920 37920	1004782892 1016046620	TNR000009241 110054816954	UNIVERSITY HEALTH SYSTEM INC. UNIVERSITY HEALTH SYSTEM INC.	1924B ALCOA HIGHWAY		KNOXVILLE	TN	FINDS
37920	1014921737	TNR000031401	KNOXVII I E DERMATOLOGY GROUP	1928 ALCOA HIGHWAY BUILDING B		KNOXVILLE	TN	RCRA-CESQG
37920	1014908822	110043766564	KNOXVILLE DERMATOLOGY GROUP KNOXVILLE DERMATOLOGY GROUP	1928 ALCOA HIGHWAY, BUILDING B 1928 ALCOA HIGHWAY, BUILDING B,		KNOXVILLE	ŤŇ	FINDS
37920	1015388124			2824 ALCOA HWY		KNOXVILLE	TN	
37920	U002100013	2-471057	SOUTHGATE AMOCO	2824 ALCOA HIGHWAY 2824 ALCOA HIGHWAY		KNOXVILLE	<u>TN</u>	HIST UST_
37920	U004165469		SOUTHGATE AMOCO	2824 ALCOA HIGHWAY		KNOXVILLE	TN	LUST, UST
37920 37920	1015393834 U002099685	2-470273	PILOT 125	2917 ALCOA HIGHWAY		KNOXVILLE KNOXVILLE	TN TN	HIST UST, LUST, UST
37920	S106706442	2470273	GOLDEN GALLON STORE#128	2917 ALCOA HIGHWAY 2917 ALCOA HIGHWAY		KNOXVILLE	TN	LUST TRUST
37920	1016047024	110045991879	CVS PHARMACY #7727	2931 ALCOA HIGHWAY		KNOXVILLE	TN	FINDS
37920	1014961432	TNR000032987	CVS PHARMACY #7727	2931 ALCOA HIGHWAY		KNOXVILLE	TN	RCRAInfo-LQG
37920	1015404766			3022 ALCOA HWY		KNOXVILLE	TN	
37920	U004165358	0.470700	PILOT OIL #115	3037 ALCOA HIGHWAY		KNOXVILLE	TN	LUST, UST
37920 37920	U002099903	2-470769	PILOT CORPORATION #115	3037 ALCOA HWY 3105 ALCOA HWY		KNOXVILLE KNOXVILLE	TN TN	HIST UST, LUST TRUST
37920	1015040276 U004165413		HACKNEY AMOCO 7	3123 ALCOA HWT 3123 ALCOA HIGHWAY		KNOXVILLE	TN	LUST, UST
37920	U003611001	2-470949	HACKNEY AMOCO #7	3123 ALCOA HIGHWAY		KNOXVILLE	TN	HIST UST
37920	U002016384	2-470075	CARGO MART	3124 ALCOA HIGHWAY		KNOXVILLE	ŤŇ	HIST UST, UST
37920	S104780925	2470075	CARGO OIL COMPANY, INC	3124 ALCOA HIGHWAY		KNOXVILLE	TN	LUST TRUST
37920	U003611077	2-471125	SKY RANCH AIRPORT	3535 ALCOA HIGHWAY		KNOXVILLE	<u>TN</u>	HIST UST, LUST, UST
37920	S111812159		CALVARY CHAPEL OF KNOXVILLE	3614 ALCOA HIGHWAY	**	KNOXVILLE	TN	NPDES
37920	U004184241		ABANDONED ANCHORAGE MARINA	ALCOA HIGHWAY		KNOXVILLE	TN	LUST, UST
37920 37920	S109143466 U003611127	2-471236	NAVAL AND MARINE CORPS RESERVE CE ABANDONED ANCHORAGE MARINA	ALCOA HIGHWAY ALCOA HIGHWAY	**	KNOXVILLE KNOXVILLE	TN TN	LUST HIST UST
37920	S107460215	2470075	CARGO OIL CO INC	ALCOA HIGHWAY ALCOA HWY AT MALONEY RD	**	KNOXVILLE	TN	LUST
37920	S116232928		2 20 0.2 00 0	1753 ALLEN STREET		KNOXVILLE	TN	===:
37920	S116232972			1824 ALLEN AVENUE		KNOXVILLE	TN	

ZIP	EDR-ID	Facility ID	Name	Address	Map/Dir/Dist	City	State	Databases
37920 37920	1015045083 S111811441		SHOOKS GAP WATER SYSTEM IMPROVEI	333 ALLEN RD ALONG SEVIERVILLE PIKE	**	KNOXVILLE KNOXVILLE	TN TN	NPDES
37920 37920	S116233817 U003611055	2-471073	AMHERST GROCERY	3608 ALPINE DRIVE 1919 AMHERST ROAD		KNOXVILLE KNOXVILLE	TN TN	HIST UST, LUST TRUST
37920 37920	S116234315 U003610920	2-470695	WM S TRIMBLE CO INC	6014 ARCADIA DRIVE 2200 ATCHLEY ST.		KNOXVILLE KNOXVILLE	TN TN	HIST UST
37920	U004165316	2 47 0030	WM S TRIMBLE CO INC	2200 ATCHLEY ST.		KNOXVILLE	TN	UST
37920 37920	U004165240 U003610858	2-470575	ROEHL CONSTRUCTION CO INC ROEHL CONSTRUCTION CO INC	2203 ATCHLEY ST. 2203 ATCHLEY ST.		KNOXVILLE KNOXVILLE	TN TN	LUST, UST HIST UST
37920 37920	1000917391 1015495130	110004972806	CONSTRUCTION MATERIALS LAB	2204 ATCHLEY ST SE 4357 ATCHLEY HILL WAY	**	KNOXVILLE KNOXVILLE	TN TN	RCRA-NonGen, FINDS
37920	S116234226			530 AVENUE A		KNOXVILLE	TN	
37920 37920	1015266481 1015592201			1703 BAYS MOUNTAIN DR 655 BAYS MOUNTAIN RD		KNOXVILLE KNOXVILLE	TN TN	
37920	1015269579	TN0000000004	DEDDY DOAD DUM	1721 BERRY RD		KNOXVILLE	TN	OFFICIAL
37920 37920	1001216984 1016279924	TN0002320224 110009345477	BERRY ROAD DUMP BERRY ROAD DUMP	BERRY ROAD BERRY ROAD	**	KNOXVILLE KNOXVILLE	TN TN	CERCLIS FINDS
37920	1016361905	110045012678	FORMER BAPTIST HOSPITAL - PARCEL 6	101, 138 BLOUNT AVENUE	51, SE, 1/4 - 1/2	KNOXVILLE	TN	US BROWNFIELDS, FINDS HIST UST, HIST_LUST
37920	1000883319	110004975616	KNOXVILLE RIVERWALK AT THE BRIDGES	137 BLOUNT AVENUE		KNOXVILLE	TN	CO, LUST TRUST, US BROWNFIELDS, RCRA-NonGen, FINDS,
37920 37920	1016361902 1016361903	110045012641 110045012650	FORMER BAPTIST HOSPITAL - PARCEL 2 FORMER BAPTIST HOSPITAL - PARCEL 3	211 BLOUNT AVENUE 220 BLOUNT AVENUE & 2000 CHAPMAN H	50, SSE, 1/4 - 1/2	KNOXVILLE KNOXVILLE	TN TN	US BROWNFIELDS, FINDS US BROWNFIELDS, FINDS
37920	U003610569	2-470021	AMERICAN LIMESTONE CO	2209 BLOUNT AVENUE		KNOXVILLE	TN	HIST UST
37920 37920	S111807278 1000883629	110004992777	READY MIX USA - BLOUNT AVENUE SHOF READY MIX USA EAST TN DIVISION, LLC -	2209 WEST BLOUNT AVENUE 2209 WEST BLOUNT AVENUE		KNOXVILLE KNOXVILLE	TN TN	NPDES RCRA-CESQG, FINDS
37920	1000917395	110004972842	DUPLI-SERVICE INC	2224 BLOUNT AVENUE		KNOXVILLE	TN	RCRA-NonGen, FINDS
37920 37920	S111825312 S116233344		VALLEY APPAREL, LLC	2323 BLÖÜNT AVENÜE 2508 BLOUNT AVENUE		KNOXVILLE KNOXVILLE	TN TN	NPDES
37920	1004782171	110004987015	SERVICE BODY SHOP INC	2612 BLOUNT AVE		KNOXVILLE KNOXVILLE	TN TN	RCRA-CESQG, FINDS
37920 37920	1015373033 1015401117			2612 W BLOUNT AVE 3001 W BLOUNT AVE		KNOXVILLE	TN	
37920 37920	1016361901 1015415878	110045012632	FORMER BAPTIST HOSPITAL - PARCEL 1	303 BLOUNT AVENUE 3127 W BLOUNT AVE	53, South, 1/4 - 1/2	KNOXVILLE KNOXVILLE	TN TN	US BROWNFIELDS, FINDS
37920 37920	1015413676 1016361876 U002099726	110045012035 2-470358	CITYVIEW RIGHT OF WAY QUICK FUEL	417 W. BLOUNT AVENUE 424 BLOUNT AVENUE		KNOXVILLE KNOXVILLE	TN TN	US BROWNFIELDS, FINDS HIST UST, LUST TRUST, LUST, UST
37920	1004782939	110005008320	C.O. JOHNSON HEATING OIL CO	424 BLOUNT AVENUE		KNOXVILLE	TN	RCRA-NonGen, FINDS
37920 37920	1000577801 S111810251	110004993749	KNOXVILLE GLOVE CORP CITYVIEW AT RIVERWALK	444 BLOUNT AVE 445 WEST BLOUNT AVENUE		KNOXVILLE KNOXVILLE	TN TN	RCRA-NonGen, FINDS NPDES
37920 37920	S111791343 S116234142		CITYVIEW AT RIVERWALK	445 WEST BLOUNT AVENUE 4900 BOB WHITE ROAD	**	KNOXVILLE KNOXVILLE	TN TN	NPDES
37920	1016242480	110007862884	SOUTHERN FABRIC FINSHG CO. INC.	PO BOX 835	**	KNOXVILLE	TN	FINDS
37920 37920	1000917413 1000916559	TND066715483 TND052658952	SOUTHERN FABRIC FINSHG CO. INC. ADAMS COMPONENTS INC	PO BOX 835 PO BOX 9118	**	KNOXVILLE KNOXVILLE	TN TN	RCRA-NonGen RCRA-NonGen
37920	1016242046	110007857694	ADAMS COMPONENTS INC	PO BOX 9118	**	KNOXVILLE	TN	FINDS
37920 37920	1016241679 1000915912	110007852948 TND034689455	CAM & ENGINE SERVICE INC CAM & ENGINE SERVICE INC	PO BOX 9189 PO BOX 9189		KNOXVILLE KNOXVILLE	TN TN	FINDS RCRA-NonGen
37920 37920	1000919305 1016257398	TND990656076 110008131137	TENN TEX CHEMICAL COMPANY INC TENN TEX CHEMICAL COMPANY INC	PO BOX 9236 PO BOX 9236	**	KNOXVILLE KNOXVILLE	TN TN	RCRA-NonGen FINDS
37920	1000919105	TND990653347	MOTORSPORT GRAPHICS	PO BOX 9433		KNOXVILLE	TN	RCRA-NonGen
37920 37920	1016257315 1000917432	110008130263 110004972995	MOTORSPORT GRAPHICS ELECTRO CHEMICAL ENGINEERING, INC	PO BOX 9433 1326 NORTH BROADWAY	**	KNOXVILLE KNOXVILLE	TN TN	FINDS RCRA-NonGen, FINDS
37920	S111795736	110001012000	BECKY DAVIDSON RESIDENCE	7501 BROKEN CREEK LANE		KNOXVILLE	TN	NPDES
37920 37920	S116234638 S111806446		RICHARD'S JUNK YARD	8422 BUD KING ROAD 6104 BURNETT CREEK ROAD		KNOXVILLE KNOXVILLE	TN TN	NPDES
37920	1004597898	110004989111	TENNESSEE ASPHALT CO., CANDORA	4405 CANDORA AVENUE		KNOXVILLE	TN	RCRA-NonGen, FINDS
37920 37920	1006382903 1014909015	110007173913 110043993284	ROGERS GROUP, INC CANDORA ASPH/ WITHERSPOON CANDORA AVE SITE	4405 CANDORA ROAD 4430 CANDORA AVENUE		KNOXVILLE KNOXVILLE	TN TN	FINDS FINDS
37920 37920	U003610713	2-470314	HIGGINBOTHAM AUTOMOTIVE	1617 NORTH CENTRAL 2001 CHAPMAN HWY		KNOXVILLE KNOXVILLE	TN TN	HIST UST
37920	1015302966 1015306959			2017 CHAPMAN HWY		KNOXVILLE	TN	
37920 37920	U003608102 U003608093	2-471168 2-470289	SPEED MART DELI GULF SERVICE STA #280289	2017 CHAPMAN HIGHWAY 2017 CHAPMAN HIGHWAY		KNOXVILLE KNOXVILLE	TN TN	HIST UST, LUST, UST HIST UST
37920	1015320975	_ 110200		2107 CHAPMAN HWY		KNOXVILLE	TN	
37920 37920	U004165114 U003610749	2-470377	KERN'S BAKERY INC EARTHGRAINS BAKING CO.	2110 CHAPMAN HIGHWAY 2110 CHAPMAN HIGHWAY		KNOXVILLE KNOXVILLE	TN TN	LUST, UST HIST UST, LUST TRUST, VCP, NPDES
37920 37920	U003611074 U004165503	2-471114	FORMER UNOCAL SERVICE STATION FORMER UNOCAL SERVICE STATION	2406 CHAPMAN HIGHWAY 2406 CHAPMAN HIGHWAY		KNOXVILLE KNOXVILLE	TN TN	HIST UST UST

ZIP	EDR-ID	Facility ID	Name	Address	Map/Dir/Dist	City	State	Databases
37920 37920 37920	1015364816 1015040298 1000439420	110004982341	KNOXVILLE CLEANERS #1	2512 CHAPMAN HWY 3106 CHAPMAN HWY 3106 CHAPMAN HIGHWAY		KNOXVILLE KNOXVILLE KNOXVILLE	TN TN TN	DRYCLEANERS, RCRA-CESQG, FINDS
37920 37920	U003610556 U004164902	2-470003	CLAIBORNE HOUSER TEXACO CLAIBORNE HOUSER TEXACO	3109 CHAPMAN HIGHWAY 3109 CHAPMAN HIGHWAY		KNOXVILLE KNOXVILLE	TN TN	HIST UST UST
37920 37920	1015415441 U002099693	2-470290	BP STATION #24357	3120 CHAPMAN HWY 3120 CHAPMAN HWY		KNOXVILLE KNOXVILLE	TN TN	HIST UST, LUST, UST
37920 37920 37920	1015422249 U004165269 U003610880	2-470618	SIMPSON INC SIMPSON INC	3201 CHAPMAN HWY 3201 CHAPMAN HIGHWAY 3201 CHAPMAN HIGHWAY		KNOXVILLE KNOXVILLE KNOXVILLE	TN TN TN	UST HIST UST
37920 37920	\$105585873 1015049470	2470290	BP #24357	3210 CHAPMAN HWY 3615 CHAPMAN HWY		KNOXVILLE KNOXVILLE	TN TN	LUST TRUST HIST UST
37920 37920 37920	U003610579 U004164925 1015454771	2-470039	BERRY MORTICIANS INC BERRY MORTICIANS INC	3704 CHAPMAN HIGHWAY 3704 CHAPMAN HIGHWAY 3719 CHAPMAN HWY		KNOXVILLE KNOXVILLE KNOXVILLE	TN TN TN	UST
37920 37920 37920	1015053166 1000264396 1015464474	110004982608	SOUTH-KNOX LAUNDRY & DRY CLEANER	3914 CHAPMAN HWY 3914 CHAPMAN HIGHWAY 3925 CHAPMAN HWY		KNOXVILLE KNOXVILLE KNOXVILLE	TN TN	RCRA-CESQG, FINDS
37920	1000578222	110004995471	MR. ZIP STORE 545	3925 CHAPMAN HIGHWAY		KNOXVILLE	TN TN	HIST UST, LUST TRUST, RCRA-NonGen, FINDS,
37920 37920	S101135027 U003610687	2-470588 2-470257	PHILLIPS 66 SS#27562 FREE SERVICE TIRE CO	3925 CHAPMAN HWY 3930 CHAPMAN HIGHWAY		KNOXVILLE KNOXVILLE	TN TN	LUST, UST HIST_LUST CO HIST UST
37920 37920	U004165043 1000918414	110004978748	FREE SERVICE TIRE CO CONSIN MANUFACTURING CO	3930 CHAPMAN HIGHWAY 4011 CHAPMAN HWY		KNOXVILLE KNOXVILLE	TN TN	UST RCRA-NonGen, FINDS
37920 37920 37920	1015474323 U002016391 U004108632	2-470760 2471473	FAVORITE MARKET #410 KROGER 531	4044 CHAPMAN HWY 4323 CHAPMAN HIGHWAY 4409 CHAPMAN HIGHWAY		KNOXVILLE KNOXVILLE KNOXVILLE	TN TN TN	HIST UST, UST UST
37920 37920	1016678795 U001907986	110059670850 2-470145	KROGER #0531-026 MAPCO #1133	4409 CHAPMAN HIGHWAY, SUITE CC 4531 CHAPMAN HWY		KNOXVILLE KNOXVILLE	TN TN	RCRA-CESQG, FINDS HIST UST, LUST TRUST,
37920 37920	U003836611 S107460423	2-471283 2471096	PILOT # 166 KNOXVILLE FIRE STATION #13	4603 CHAPMAN HIGHWAY 4700 CHAPMAN HWY		KNOXVILLE KNOXVILLE	TN TN	LUST, UST HIST UST, LUST, UST LUST
37920 37920 37920	U004165490 1015518539 1015524928		KNOXVILLE FIRE STATION 13	4701 CHAPMAN HIGHWAY 4926 CHAPMAN HWY 5013 CHAPMAN HWY		KNOXVILLE KNOXVILLE KNOXVILLE	TN TN TN	UST
37920 37920 37920	U003610849 U004165229	2-470559	MARTIN'S MOBIL MARTIN'S MOBIL	5013 CHAPMAN HIGHWAY 5013 CHAPMAN HWY		KNOXVILLE KNOXVILLE KNOXVILLE	TN TN	HIST UST LUST, UST
37920 37920 37920	1000348431 1015568180 1015569703	110004986481	CHAPMAN HWY CLEANERS	5822 CHAPMAN HWY 6001 CHAPMAN HWY 6016 CHAPMAN HWY		KNOXVILLE KNOXVILLE KNOXVILLE	TN TN TN	RCRA-NonGen, FINDS
37920 37920	1015574760 1000917408	110004972897	NEWMAN LARRY PRINTING CO	6100 CHAPMAN HWY 6202 CHAPMAN HIGHWAY		KNOXVILLE KNOXVILLE	TN TN	RCRA-NonGen, FINDS
37920 37920 37920	U004165567 1015580404 U003610627	2-470148	SOUTH TRADERS LANDING DIRECT #6140	6203 CHAPMAN HWY 6211 CHAPMAN HWY 6213 CHAPMAN HIGHWAY		KNOXVILLE KNOXVILLE KNOXVILLE	TN TN TN	LUST, UST HIST UST, LUST TRUST
37920 37920 37920	S101134983 U004164984	2-470148	DIRECT #6140 DIRECT #6140 DIRECT #6140	6213 CHAPMAN HWY 6213 CHAPMAN HWY		KNOXVILLE KNOXVILLE KNOXVILLE	TN TN	HIST_LUST CO LUST, UST
37920 37920	1015580813 U002099622	2-470118	KWIK PANTRY	6220 CHAPMAN HWY 6222 CHAPMAN HIGHWAY		KNOXVILLE KNOXVILLE	TN TN	HIST UST, LUST TRUST, LUST, UST
37920 37920	S101134979 1015581658	2-470118	CONVENIENT FOOD MART #484	6222 CHAPMAN HWY 6242 CHAPMAN HWY		KNOXVILLE KNOXVILLE	TN TN	HIST_LUST CO
37920 37920 37920	U004164960 U003610609 1015583800	2-470110	COLONIAL TIRE CO COLONIAL TIRE CO	6242 CHAPMAN HIGHWAY 6242 CHAPMAN HIGHWAY 6300 CHAPMAN HWY		KNOXVILLE KNOXVILLE KNOXVILLE	TN TN TN	UST HIST UST
37920 37920	U003610671 U004165027	2-470233	FIRE STATION #19 FIRE STATION 19	6314 CHAPMAN HIGHWAY 6314 CHAPMAN HIGHWAY		KNOXVILLE KNOXVILLE	TN TN	HIST UST UST
37920 37920 37920	U004165521 U003611088 1015587963	2-471149	REEVES SERVICE STATION REEVES SERVICE STATION	6325 CHAPMAN HIGHWAY 6325 CHAPMAN HIGHWAY 6410 CHAPMAN HWY		KNOXVILLE KNOXVILLE KNOXVILLE	TN TN TN	UST HIST UST
37920 37920	1015591069 1015591469			6508 CHAPMAN HWY 6519 CHAPMAN HWY		KNOXVILLE KNOXVILLE	TN TN	
37920 37920	U003544346 1015591947	2-471163	BP STATION #01844	6519 CHAPMAN HWY 6537 CHAPMAN HWY		KNOXVILLE KNOXVILLE	TN TN	HIST UST, LUST TRUST, LUST, UST
37920 37920	1000919214 1015592101	110005000943	RIGHT OF WAY SERVICE CO INC	6541 CHAPMAN HWY 6542 CHAPMAN HWY		KNOXVILLE KNOXVILLE	TN TN	RCRA-NonGen, FINDS
37920 37920	1000919392 U004165317	110006451482	WOODS & SON U HAUL 77466	6620 CHAPMAN 7008 CHAPMAN HIGHWAY		KNOXVILLE KNOXVILLE	TN TN	RCRA-NonGen, FINDS LUST, UST

ZIP	EDR-ID	Facility ID	Name	Address	Map/Dir/Dist	City	State	Databases
37920	U003610922	2-470703	U-HAUL 77466	7008 CHAPMAN HIGHWAY		KNOXVILLE	TN	HIST UST
37920	S101135033	2-470703	U-HAUL 77466	7008 CHAPMAN HWY		KNOXVILLE	TN	HIST_LUST CO
37920 37920	S101135055 1015615329	2-470911	BY-LO MARKET #19	7112 CHAPMAN HWY 7201 CHAPMAN HWY		KNOXVILLE KNOXVILLE	TN TN	HIST_LUST CO, LUST
37920	U002099950	2-470911	RICH'S BY-LO MARKET	7201 CHAPMAN HIGHWAY		KNOXVILLE	TN	HIST UST, UST
37920	1015091301			7220 CHAPMAN HWY		KNOXVILLE	TN	
37920	1004782284 S105488488	110004990939	DRY CLEAN TENNESSEE, INC.	7220 CHAPMAN HIGHWAY		KNOXVILLE	TN	RCRA-NonGen, FINDS
37920 37920	1015092442	2470861	CONOCO # 42030	7345 CHAPMAN HWY 7353 CHAPMAN HWY		KNOXVILLE KNOXVILLE	TN TN	LUST TRUST, LUST
37920	U002099931	2-470861	CHAPMAN FOOD MART	7405 CHAPMAN HIGHWAY		KNOXVILLE	TN	HIST UST, UST
37920	1007881254	TNR000019695	WAL-MART STORES EAST, LP	7420 CHAPMAN HIGHWAY		KNOXVILLE	TN	RCRAInfo-SQG
37920 37920	1008157019 S107460323	110020572664 2470673	WAL-MART STORES EAST, LP THONI OIL CO OF FLORIDA	7420 CHAPMAN HIGHWAY 7518 CHAPMAN HWY		KNOXVILLE KNOXVILLE	TN TN	FINDS LUST
37920	1015628062	2470073	MON OL CO OF FEORIDA	7614 CHAPMAN HWY		KNOXVILLE	ŤŇ	2001
37920	S104780750	2470673	FORMER THONI	7618 CHAPMAN HIGHWAY		KNOXVILLE	TN	LUST TRUST, NPDES
37920 37920	1012291381 1004782593	110040091888 110004998584	FORMER THONI CHAPMAN ENTERPRISES	7618 CHAPMAN HWY 8028 CHAPMAN HIGHWAY		KNOXVILLE KNOXVILLE	TN TN	FINDS RCRA-CESQG, FINDS
37920	S107859015	110004996364	CHAPMAN ENTERPRISES INC	8028 CHAPMAN HWY		KNOXVILLE	TN	NPDES
37920	1015644136			8116 CHAPMAN HWY		KNOXVILLE	TN	
37920	U004165069	0.470000	HARRELL'S CAR CARE	8116 CHAPMAN HIGHWAY		KNOXVILLE	TN	UST
37920 37920	U003610708 1015644535	2-470308	HARRELL'S CAR CARE	8116 CHAPMAN HIGHWAY 8125 CHAPMAN HWY		KNOXVILLE KNOXVILLE	TN TN	HIST UST
37920	U002016414	2-470582	RULE AMOCO	8125 CHAPMAN HIGHWAY		KNOXVILLE	ŤŇ	HIST UST, UST
37920	U003106990	2-471237	CARGO OIL CO, INC.	8212 CHAPMAN HIGHWAY		KNOXVILLE	TN	HIST UST, LUST, UST
37920 37920	1015647998 1015650675			8218 CHAPMAN HWY 8303 CHAPMAN HWY		KNOXVILLE KNOXVILLE	TN TN	
37920	1015651245			8322 CHAPMAN HWY		KNOXVILLE	TN	
37920	1015651256			8323 CHAPMAN HWY		KNOXVILLE	TN	
37920	U002016422	2-470677	THRIFTY CENTER	8332 CHAPMAN HIGHWAY		KNOXVILLE	TN	HIST UST, LUST TRUST,
37920	U003611016	2-470973	HOLLY HILLS MEMORIAL PARKS	CHAPMAN HIGHWAY AND SIMPSON ROAI		KNOXVILLE	TN	LUST, UST HIST UST
37920	U004165429	2 410310	HOLLY HILLS MEMORIAL PARKS	CHAPMAN HIGHWAY AND SIMPSON ROAL	**	KNOXVILLE	ŤŇ	UST
37920	U004165119		KMART 3360	CHAPMAN HIGHWAY SOUTH	**	KNOXVILLE	TN	UST
37920 37920	U003610753 94376922	2-470383	KMART #3360	CHAPMAN HIGHWAY SOUTH CHAPMAN HWY AT EVANS RD BOWER FIL	**	KNOXVILLE KNOXVILLE	TN TN	HIST UST ERNS
37920	S107460265	2470383	K-MART #3360	CHAPMAN HWY S	**	KNOXVILLE	TN	LUST
37920	S111811830		CHEROKEE TRAIL STUDENT HOUSING	1217 CHEROKEE TRAIL		KNOXVILLE	TN	NPDES
37920	S111812026	440004074005	CHEROKEE TRAIL BORROW PIT/SOIL STO	1444 CHEROKEE TRAIL		KNOXVILLE	TN	NPDES
37920 37920	1000917749 U004164940	110004974895	HELEN ROSS MC NABB CENTER INC BURGIN DODGE	1520 CHEROKEE TRAIL 4500 CLINTON HIGHWAY		KNOXVILLE KNOXVILLE	TN TN	RCRA-NonGen, FINDS LUST, UST
37920	1000919311	TND990656142	TENNESSEE EMULSIONS INC	3107 MC CLURE LANE		KNOXVILLE	TN	RCRÁ-NonGen
37920	1000918436	110004978828	MID STATE MATERIALS COMPANY*	3107 MC CLURE LANE		KNOXVILLE	TN	RCRA-NonGen, FINDS
37920 37920	1015497309 1001201178	TN0001921477	CRUZE ROAD DUMP	4401 CRUZE RD CRUZE ROAD		KNOXVILLE KNOXVILLE	TN TN	CERCLIS
37920	1016278634	110009311388	CRUZE ROAD DUMP	CRUZE ROAD	**	KNOXVILLE	TN	FINDS
37920	S116234066			4407 CYPRESS LANE		KNOXVILLE	TN	
37920	1001483871	110005004413	PENSKE TRUCK LEASING CO L.P.	2011 DAVENPORT RD		KNOXVILLE	TN	RCRA-NonGen, FINDS
37920 37920	U004165311 U003610915	2-470688	PROPERTY AND MACHINERY INC PROPERTY AND MACHINERY INC	2011 DAVENPORT ROAD 2011 DAVENPORT ROAD		KNOXVILLE KNOXVILLE	TN TN	LUST, UST HIST UST
37920	1009656505	110027606981	SOUTH YOUNG HIGH SCHOOL	3900 DECATUR ROAD		KNOXVILLE	TN	FINDS
37920	U003610634	2-470159	DOYLE MIDDLE SCHOOL	3900 DECATUR ROAD		KNOXVILLE	TN	HIST UST
37920 37920	U004164992 U004165543		DOYLE MIDDLE SCHOOL DOWNTOWN ISLAND AIRPORT	3900 DECATUR ROAD DOWNTOWN	**	KNOXVILLE KNOXVILLE	TN TN	UST UST
37920	U003611113	2-471193	DOWNTOWN ISLAND AIRPORT	DOWNTOWN	**	KNOXVILLE	TN	HIST UST
37920	S104780839	2470070	CAMPBELLS AERO	DOWNTOWN ISLAND AIRPORT	**	KNOXVILLE	TN	LUST TRUST
37920 37920	1015332391 S107859700		HINES FINE SOILS LLC	220 DRINNEN AVE 3909 EDINGTON ROAD		KNOXVILLE KNOXVILLE	TN TN	NPDES
37920	S111806489		HINES FINE SOILS, LLC LAMBERT EXCAVATION & SOILS	3925 EDINGTON ROAD		KNOXVILLE	TN	NPDES NPDES
37920	U004164926		LAMBERT EXCAVATION & SOILS BEVERAGE CONTROL INC	4333 EDINGTON RD		KNOXVILLE	TN	LUST, UST
37920	U003610580	2-470040	BEVERAGE CONTROL INC	4333 EDINGTON ROAD		KNOXVILLE	TN	HIST ÚST, LUST TRUST
37920 37920	U004164990 U003610632	2-470157	DON H. TINSLEY CO DON H. TINSLEY CO	4338 EDINGTON ROAD 4338 EDINGTON ROAD		KNOXVILLE KNOXVILLE	TN TN	UST HIST UST
37920	1010706811	110032993964	EAST TENNESSEE NATURAL GAS, TOPSII	500 FEET EAST OF HIGHWAY 129	**	KNOXVILLE	TN	FINDS
37920	1010568012	TNR000025122	EAST TENNESSEE NATURAL GAS, TOPSII	500 FEET EAST OF HIGHWAY 129	**	KNOXVILLE	TN	RCRA-CESQG
37920	U004184225		FLENNIKEN UNIVERSITY OF TENNESSEE GOLF TEAM	115 FLENNIKEN ST. FORT LOUDON LAKE @ 2045 ALCOA HIGH	**	KNOXVILLE	TN TN	HIST UST
37920 37920	S111792808 S111811351		UNIVERSITY OF TENNESSEE GOLF TEAM UNIVERSITY OF TENNESSEE GOLF TEAM	FORT LOUDON LAKE @ 2045 ALCOA HIGH	**	KNOXVILLE KNOXVILLE	TN	NPDES NPDES
37920	S111812233		UNIVERSITY OF TENNESSEE GOLF TEAM	FORT LOUDON LAKE @ 2045 ALCOA HIGH	**	KNOXVILLE	TN	NPDES
37920	1016256928	110008123716	BIG ORANGE CLEANERS	SOUTH GATE SHOPPING CENTER	**	KNOXVILLE	TN	FINDS
37920 37920	1000126887 1007129462	TND982104432 110015761040	BIG ORANGE CLEANERS COLONIAL PIPELINE CO GOOSE CREEK	SOUTH GATE SHOPPING CENTER GOOSE CREEK AND TENNESSEE RIVER	**	KNOXVILLE KNOXVILLE	TN TN	RCRA-NonGen ICIS, FINDS
0.020	1001 120402	. 100 1010 1040	SSESTIME I II ELINE GO. GOOGE ONEEN	SSSE SILLIVIND ILINICOLL RIVER		······		.0.0, 1 11100

ZIP	EDR-ID	Facility ID	Name	Address	Map/Dir/Dist	City	State	Databases
37920	1016447014	110056160942	THE FRANKLIN GROUP. LLC.	3748 GOOSENECK DRIVE		KNOXVILLE	TN	FINDS
37920 37920	1015306161 S111812534		DAVID BLAZIER PROPERTY	2010 W GOV JOHN SEVIER HWY 2205 W. GOV. JOHN SEVIER HIGHWAY		KNOXVILLE KNOXVILLE	TN TN	NPDES
37920	U003611043	2-471050	TENNESSEE TWO WAY	3202 WEST. GOV. JOHN SEVIER HIGHWA'		KNOXVILLE	TN	HIST UST
37920 37920	U004165463 S111810898		TENNESSEE TWO WAY WELLS CREEK	3202 WEST. GOV. JOHN SEVIER HIGHWAY 0 W GOVERNOR JOHN SEVIER HIGHWAY	**	KNOXVILLE KNOXVILLE	TN TN	UST NPDES
37920	1008016522	110012853625	KNOX-CHAPMAN UTILITY DISTRICT	1905 E GOVERNOR JOHN SEVIER HWY		KNOXVILLE	TN	FINDS
37920 37920	S111812591 1015306162		MEMBRANE WATER TREATMENT PLANT	1905 EAST GOVERNOR JOHN SEVIER HIG 2010 W GOVERNOR JOHN SEVIER HWY		KNOXVILLE KNOXVILLE	TN TN	NPDES
37920	1015335937			2216 W GOVERNOR JOHN SEVIER HWY		KNOXVILLE	TN	
37920 37920	1015413160 1015422757			3101 W GOVERNOR JOHN SEVIER HWY 3206 W GOVERNOR JOHN SEVIER HWY		KNOXVILLE KNOXVILLE	TN TN	
37920	1015422869		10110 110 0010	3208 W GOVERNOR JOHN SEVIER HWY		KNOXVILLE	TN	NDDEO
37920 37920	S111812004 1009515571		ADAMS AND SONS HAMMONTREE REAL ESTATE	3210 W. GOVERNOR JOHN SEVIER HIGHV 424 E. GOVERNOR JOHN SEIVER HWY		KNOXVILLE KNOXVILLE	TN TN	NPDES FTTS
37920	1010049681	110028237824	HAMMONTREE REAL ESTATE	424 E. GOVERNOR JOHN SIEVER HIGHW/		KNOXVILLE	TN	FINDS
37920 37920	1015575385 U003960218	2-471293	MURPHY USA 7004	611 E GOVERNOR JOHN SEVIER HWY 120 GREEN ROAD	**	KNOXVILLE KNOXVILLE	TN TN	HIST UST, LUST, UST
37920	1009317163	110024428289	HOME DEPOT #0773	140 GREENE LANE		KNOXVILLE	TN	FINDS
37920 37920	1009218533 S116233755	TNR000021584	HOME DEPOT #0773	140 GREENE LANE 3408 GROVE STREET	**	KNOXVILLE KNOXVILLE	TN TN	RCRAInfo-SQG
37920	1015219125			140 HAWTHORNE AVE		KNOXVILLE	TN	
37920 37920	1015131019 S111806145		LOWE'S AUTO PARTS, INC	1021 E HENDRON CHAPEL RD 1021 HENDRON CHAPEL ROAD		KNOXVILLE KNOXVILLE	TN TN	NPDES
37920	1008231590	110020981874	2002 07.01017.000	HENDRON CHAPEL RD. KNOXVILLE, TN	**	KNOXVILLE	TN	FINDS
37920 37920	94363236 1015172043			601 HENDROS CHAPEL RD 117 HENRY HAYNES DR		KNOXVILLE KNOXVILLE	TN TN	ERNS
37920	1015310852			204 HENRY HAYNES RD		KNOXVILLE	TN	
37920 37920	1015332441 1015069896			220 HENRY HAYNES DR 510 HIGH AVE		KNOXVILLE KNOXVILLE	TN TN	
37920	S116233104			205 HILLCREST COURT		KNOXVILLE	TN	
37920 37920	S116233105 S116232985			205 HILLCREST DRIVE 185 SOUTH HILLS DRIVE	**	KNOXVILLE KNOXVILLE	TN TN	
37920	1014837247	110041875147	HILLWOOD VILLA APARTMENTS	1642 HILLWOOD DRIVE		KNOXVILLE	TN	ICIS, FINDS
37920 37920	1000917717 U004184164	110004974733	HILLCREST SOUTH NURSING FACILITY HILLCREST SOUTH	1758 HILLWOOD DR		KNOXVILLE KNOXVILLE	TN TN	RCRA-NonGen, FINDS HIST UST
37920	1001229880	110005005591	ENVIRONMENTAL INK INC	1758 HILLWOOD DRIVE 7322 HODGES FERRY ROAD		KNOXVILLE	TN	RCRA-NonGen, FINDS
37920 37920	1000846540 S108078725	110004998753	RECYCLED PRINTER'S INK	7324 HODGES FERRY RD. 7824 HODGES FERRY ROAD		KNOXVILLE KNOXVILLE	TN TN	RCRA-NonGen, FINDS CDL
37920	S111798999		MIDDLE PRESSURE ZONE IMPROVEMENT	HODGES FERRY ROAD, KIMBERLIN HEIGI	**	KNOXVILLE	TN	NPDES
37920	S111812491	0.470000	MIDDLE PRESSURE ZONE IMPROVEMENT	HODGES FERRY ROAD, KIMBERLIN HEIGI	**	KNOXVILLE	TN	NPDES
37920	U002099602	2-470068	BY LO MARKET #7	US HWY 11E & KITTS ROAD		KNOXVILLE	TN	HIST UST, LUST TRUST, LUST, UST
37920	1008158947	110020503980	NORCO METAL FINISHING, INC.	1536 ISLAND HOME AVENUE		KNOXVILLE	TN	ICIS, FINDS
37920 37920	1003869497 2014001208	TND987781408	CORNER CABINET SHOP 1640 ISLAND HOLMES AVE	1600 ISLAND HOME AVENUE 1640 ISLAND HOLMES AVE		KNOXVILLE KNOXVILLE	TN TN	CERCLIS-NFRAP HMIRS
37920	1000337230	110009490899	TRANSMONTAIGNE TERMINALING INC	1720 ISLAND HOME AVE		KNOXVILLE	TN	RCRA-NonGen, FINDS
37920 37920	U002012113 U004184193	2-470713	TRANSMONTAIGNE TERMINALING INC. LOUIS DREYFUS ENERGY CORP	1720 ISLAND HOME AVENUE 1720 ISLAND HOME AVENUE		KNOXVILLE KNOXVILLE	TN TN	HIST UST, NPDES HIST UST, LUST
37920	U003608623	0-471247	TENNESSEE SCHOOL FOR THE DEAF	2725 ISLAND HOME ROAD	**	KNOXVILLE	TN	HIST UST
37920 37920	U004162612 S116233722		TENNESSEE SCHOOL FOR THE DEAF	2725 ISLAND HOME ROAD 3308 ISLAND HOME AVENUE		KNOXVILLE KNOXVILLE	TN TN	AIRS, NPDES, LUST, UST
37920	2011973224			ISLAND HOME AIRPORT	**	KNOXVILLE	TN	ERNS
37920 37920	1015575165 S111812115		MONTGOMERY VILLAGE	6109 JILSON RD 4530 JOE LEWIS ROAD		KNOXVILLE KNOXVILLE	TN TN	NPDES
37920	S111811999		MÖNTĞÖMERY VILLAĞE	4530 JOE LEWIS ROAD		KNOXVILLE	TN	NPDES
37920 37920	S116234101 S116234102			4605 JOE LEWIS ROAD 4609 JOE LEWIS ROAD		KNOXVILLE KNOXVILLE	TN TN	
37920	S116234105			4613 JOE LEWIS ROAD		KNOXVILLE	TN	
37920 37920	S116234106 S116234107			4617 JOE LEWIS ROAD 4619 JOE LEWIS ROAD		KNOXVILLE KNOXVILLE	TN TN	
37920	S111804074	440000450050	KNOX CHAPMAN UTIL KNOXVILLE WTP	1905 E. JOHN SEVIER HWY	**	KNOXVILLE	TN	NPDES
37920 37920	1017420480 S111804393	110063459653	KNOX-CHAPMAN UTILITY DISTRICT-NEW FRENCH BROAD SAND & GRAVEL, INC.	1905 E. JOHN SEVIER HWY 1921 JOHN SEVIER HIGHWAY	**	KNOXVILLE KNOXVILLE	TN TN	FINDS NPDES
37920	U001314830	2-470272	GODDARD'S MARKET	2014 JOHN SEVIER HIGHWAY	**	KNOXVILLE	TN	HIST UST
37920 37920	U004165052 U002106910	2-470865	GODDARD'S MARKET BI LO OIL 3	2014 JOHN SEVIER HWY 2230 W. JOHN SEVIER HIGHWAY		KNOXVILLE KNOXVILLE	TN TN	LUST, UST HIST UST, UST
37920	U003610795	2-470450	MARMON-TRANSMOTIVE	3001 EAST JOHN SEVIER HIGHWAY	**	KNOXVILLE	TN	HIST UST
37920 37920	U004165161 U002016425	2-471143	MARMON TRANSMOTIVE WEIGEL'S 46	3001 EAST JOHN SEVIER HIGHWAY 3104 WEST JOHN SEVIER HIGHWAY	**	KNOXVILLE KNOXVILLE	TN TN	UST HIST UST, UST
37920	U004165089		ROSS TRUCKING CO, L.P.	5208 JOHN HALL ROAD		KNOXVILLE	ŤŇ	LUST, UST

ZIP	EDR-ID	Facility ID	Name	Address	Map/Dir/Dist	City	State	Databases
37920 37920 37920 37920 37920 37920 37920	U003610727 1000915057 1016241338 S107859861 1016132100 1011863795 1014199830	2-470337 TND003391489 110007848339 37920MRTHN18 TNR000014845	ROSS TRUCKING CO, L.P. ROSS TRUCKING/JOHN CHARLES ROSS TRUCKING/JOHN CHARLES MARATHON PETROLEUM COMPANY LP MARATHON PETROLEUM CO - KNOXVILLI MARATHON PETROLEUM COMPANY LLC MARATHON PETROLEUM CO - KNOXVILLI	5208 JOHN HALL ROAD JOHN HALL ROAD W JOHN HALL ROAD W 1808 JONES ROAD 1808 JONES ST 1808 JONES STREET 1808 JONES STREET	**	KNOXVILLE KNOXVILLE KNOXVILLE KNOXVILLE KNOXVILLE KNOXVILLE KNOXVILLE	TN TN TN TN TN TN	HIST UST RCRA-NonGen FINDS NPDES TRIS RCRA-NonGen TSCA
37920 37920 37920 37920 37920	2001576929 1000914879 1000876240 S116233081 1000883192	110009491754 TND987776291 110004964218	PLASTI LINE INC PLASTI LINE INC DIXIE BARREL & DRUM CO INC	1808 JONES STREET 1901 JONES ST 1901 JONES ST 2023 JONES STREET 2120 JONES STREET		KNOXVILLE KNOXVILLE KNOXVILLE KNOXVILLE KNOXVILLE	TN TN TN TN TN	ERNS RCRA-NonGen, FINDS RCRA-NonGen CERCLIS, ICIS, RCRA-NonGen,
37920	1016361904	110045012669	FORMER BAPTIST HOSPITAL - PARCEL 4	2020 KAY STREET		KNOXVILLE	TN	FINDS, PRP US BROWNFIELDS, FINDS
37920 37920 37920 37920 37920 37920 37920 37920	\$116233114 1016170755 U004184160 U003349710 \$111810959 1015615653 1015617186 1015624887	110056340428 2-471177	KIMBERLIN HEIGHTS RD ABANDONED DR GAP CREEK SCHOOL GAP CREEK MARKET KIMBERLIN HEIGHTS	206 KEEBLE AVENUE 1919 KIMBERLIN HEIGHTS RD 1920 KIMBERLIN HEIGHTS ROAD 2138 KIMBERLIN HEIGHTS ROAD 700 KIMBERLIN HEIGHTS ROAD 721 KIMBERLIN HEIGHTS RD 725 KIMBERLIN HEIGHTS RD 750 KIMBERLIN HEIGHTS RD		KNOXVILLE KNOXVILLE KNOXVILLE KNOXVILLE KNOXVILLE KNOXVILLE KNOXVILLE KNOXVILLE	TN TN TN TN TN TN TN	CERCLIS, FINDS HIST UST HIST UST, LUST, UST NPDES
37920 37920 37920	U004184181 S116234353		NEW HOPEWELL PRIMARY SCHOOL	757 KIMBERLIN HEIGHTS ROAD 6203 KING ROAD		KNOXVILLE KNOXVILLE KNOXVILLE	TN TN	HIST UST
37920 37920 37920	S104780896 U003610594 S107460319	2470799 2-470070 2470645	WEIGEL'S #19 CAMPBELL AERO INC STEVENS AVIATION, INC.	11104 KINGSTON PIKE KNOXVILLE DOWNTOWN AIRPORT 2701 S KNOXVILLE DOWNTOWN ISLAND ARPRT	**	KNOXVILLE KNOXVILLE KNOXVILLE	TN TN TN	LUST TRUST HIST UST LUST
37920 37920 37920 37920	U003610818 S101135031 1001516973 U004165300	2-470494 2-470668 2-470668	THE PANTRY # 225 STAR ENTERPRISE STAR ENTERPRISE STAR ENTERPRISE	1818 LAKE AVENUE 701 LANGFORD AVE 701 LANGFORD AVENUE 701 LANGFORD AVENUE		KNOXVILLE KNOXVILLE KNOXVILLE KNOXVILLE	TN TN TN TN	HIST UST HIST_LUST CO HIST UST LUST TRUST, NPDES, LUST,
37920	1016361879	110045012151	REGAL CORPORATION PROPERTIES	701-909 LANGFORD AVENUE		KNOXVILLE	TN	UST US BROWNFIELDS, FINDS
37920 37920	U004164947 U003610597	2-470074	CARGILL INC CARGILL INC	915 LANGFORD AVENUE 915 LANGFORD AVENUE		KNOXVILLE KNOXVILLE	TN TN	UST HIST UST
37920 37920	S116232950 S111792847		KEENEY PROPERTY	1801 LEYLAND AVENUE 646 LIVERPOOL LANE, KNOX COUNTYMA	**	KNOXVILLE KNOXVILLE	TN TN	NPDES
37920 37920	S116234300 U002099869	2-470687	TRAILWAYS INC	5907 MAGAZINE ROAD 315 MAIN ST.	I, East, 1/8 - 1/4	KNOXVILLE KNOXVILLE	TN TN	HIST UST
37920 37920	U004165310 1016046998	110045991619	TRAILWAYS INC CVS PHARMACY #3743	315 MAIN ST. 110 MAJESTIC GROVE ROAD	I, East, 1/8 - 1/4	KNOXVILLE KNOXVILLE	TN TN	UST FINDS
37920 37920	1014961406 U004165435	TNR000032722	CVS PHARMACY #3743 BILL MAXEY BOAT DOCK	110 MAJESTIC GROVE ROAD 3506 MALONEY ROAD	**	KNOXVILLE KNOXVILLE	TN TN	RCRAInfo-LQG UST
37920 37920	U003611021 1000916251	2-470979 TND045483476	BILL MAXEY BOAT DOCK MAIN W J CO	3506 MALONEY ROAD MALONEY ROAD	**	KNOXVILLE KNOXVILLE	TN TN	HIST UST RCRA-NonGen
37920 37920 37920	1016241875 1000916069 1015439044	110007855534 110004965547	MAIN W J CO MC LEMORE PRINTING CO	MALONEY ROAD 2708 MARTIN MILL PIKE 3437 MARTIN MILL PIKE	**	KNOXVILLE KNOXVILLE KNOXVILLE	TN TN TN	FINDS RCRA-NonGen, FINDS
37920 37920	S101135057 U004165450	2-471029	MASSEY CONST. INC. MASSEY CONSTRUCTION INC.	3636 MARTIN MILL PIK 3636 MARTIN MILL PIKE		KNOXVILLE KNOXVILLE	TN TN	HIST_LUST CO LUST, UST
37920 37920	U003611035 S116233852	2-471029	MASSEY CONSTRUCTION INC.	3636 MARTIN MILL PIKE 3721 WEST MARTIN MILL	**	KNOXVILLE KNOXVILLE	TN TN	HIST UST
37920 37920	1000918810 1015480384	110004999191	COMPUTER CONCEPTS CORPORATION	3731 MARTIN MILL PK 4119 MARTIN MILL PIKE		KNOXVILLE KNOXVILLE	TN TN	RCRA-NonGen, FINDS
37920 37920	U003610901 U004165294	2-470654	TANNERS AMOCO TANNERS AMOCO	4119 MARTIN MILL PIKE 4119 MARTIN MILL PIKE		KNOXVILLE KNOXVILLE	TN TN	HIST UST UST
37920 37920 37920	U003610963 U004165368 S116234087	2-470823	SOUTH CENTRAL BELL AUTO OPERATION SOUTH CENTRAL BELL AUTO OPERATION	4302 MARTIN MILL PIKE 4302 MARTIN MILL PIKE 4500 MARTIN MILL PIKE		KNOXVILLE KNOXVILLE KNOXVILLE	TN TN TN	HIST UST LUST, UST
37920 37920	S116234100 S116234116			4603 MARTIN MILL PIKE 4709 MARTIN MILL PIKE		KNOXVILLE KNOXVVILLE	TN TN	
37920 37920	U003610583 U004164930	2-470046	BONNY KATE ELE SCHOOL BONNY KATE ELE SCHOOL	7608 MARTIN MILL ROAD 7608 MARTIN MILL ROAD		KNOXVILLE KNOXVILLE	TN TN	HIST UST UST
37920 37920 37920	U003610738 U004165103	2-470356	JOE MAIDEN JOE MAIDEN	RT.10 MARTIN MILL PIKE RT.10 MARTIN MILL PIKE	**	KNOXVILLE KNOXVILLE KNOXVILLE	TN TN TN	HIST UST UST
37920	1000918745	110004998904	APPROACH 13-30 CORPORATION	1005 MARYVILLE PK		KNOXVILLE	TN	RCRA-NonGen, FINDS
37920 37920	U001314883 U004165440	2470984	CENTRAL ELECTRIC SERVICE CENTRAL ELECTRIC SERVICE, INC	1190 MARYVILLE PIKE 1190 MARYVILLE PIKE		KNOXVILLE KNOXVILLE	TN TN	LUST TRUST LUST, UST
37920 37920 37920	1004782615 U003611025 1017373793	110005002772 2-470984 110061063600	K & N PAINTING CO CENTRAL ELECTRIC SERVICE, INC PSC METALS, INC.	1190 MARYVILLE PIKE 1190 MARYVILLE PIKE 1202 MARYVILLE PIKE		KNOXVILLE KNOXVILLE KNOXVILLE	TN TN TN	RCRA-NonGen, FINDS HIST UST FINDS

ZIP	EDR-ID	Facility ID	Name	Address	Map/Dir/Dist	City	State	Databases
37920 37920 37920 37920 37920 37920 37920 37920 37920	\$107860507 1016942212 U004165192 U002099785 1000915916 1000918343 1012093849 1016279410 1000576991	2-470495 110004978329 TND079034997 1100038806218 110009331222 TND098071061	KNOXVILLE RECYCLING LLC PSC METALS, INC. KASH N KARRY KASH N KARRY MALOY CROWN & BRIDGE LAB MALOY CROWN & BRIDGE LAB SMOKEY MTN SMELTERS SMOKEY MOUNTAIN SMELTERS SMOKEY MOUNTAIN SMELTERS	1202 MARYVILLE PIKE 1202 MARYVILLE PIKE 1316 MARYVILLE PIKE 1316 MARYVILLE PIKE 134 MARYVILLE PK 134 MARYVILLE PK 1455 MARYVILLE PIKE 1508 MARYVILLE PIKE 1508 MARYVILLE PIKE		KNOXVILLE KNOXVILLE KNOXVILLE KNOXVILLE KNOXVILLE KNOXVILLE KNOXVILLE KNOXVILLE KNOXVILLE	TN TN TN TN TN TN TN TN TN	NPDES UST HIST UST RCRA-NonGen, FINDS RCRA-NonGen FINDS FINDS CERCLIS, ICIS, NPL, PRP
37920 37920 37920 37920	1016942275 1017375580 S116562904 1000202084	110061083143 110004971308	RIMMER BROTHERS, INC. RIMMER BROTHERS, INC. RIMMER BROS. TRUCK PARTS, INC. VOLUNTEER EQUIPMENT & SUPPLY, INC.	1616 MARYVILLE PIKE 1616 MARYVILLE PIKE 1616 MARYVILLE PIKE 1630 MARYVILLE PIKE		KNOXVILLE KNOXVILLE KNOXVILLE KNOXVILLE	TN TN TN TN	FINDS NPDES CERCLIS-NFRAP, RCRA-NonGen,
37920 37920	1015320499 1003610619 1006289194 1006289194 10002099795 1014836862 10044165208 1014837601 1002099711 S111806987 S114525751 1003159335 1003610802 10041644978 1003610800 1004165166 S116233155 1004782142 S116233045 1016131735 2008870242 1003610803 1014909008 1016131735 2008870242 100361093 1014909008 1016046125 2005632037 1016046125 2005632037 1016046125 101604612	2-470132 110011849526 2-470518 110042389509 110040715223 2-470327 2-470662 2-470137 2-470457 110008123495 110001856796 2-470721 110043982161 110045599223	MAYO SEED CO MAYO SEED CO MAYO SEED CO MAYO SEED CO POTTER'S MARKET FORMER POTTER'S MARKET FORMER POTTER'S MARKET FORMER POTTER'S MARKET FORMER POTTER'S MARKET F2-470518 POTTER'S MARKET KENJO #10 EAGLE POINT ROCK - EAGLE POINT ROCI ROGERS GROUP, INC. DAVID WITHERSPOON INC DAVID WITHERSPOON INC MIDWAY QUARRY HALLS MOTOR PRODUCTS VOLUNTEER ASPHALT COMPANY VOLUNTEER ASPHALT COMPANY VOLUNTEER ASPHALT ERGON-KNOXVILLE, INC. ERGON KNOXVILLE, INC. ERGON ASPHALT & EMULSIONS INC - KNI ERGON ASPHALT & EMULSIONS INC - KNI SOUTHMONT APARTMENTS KC LETTERING CO WEIGEL'S 67 FIRST TENNESSEE BANK- SOUTH GROVE CHICK-FIL-A #2775 CVS-SOUTH GROVE FOOD CITY GAS N GO 682 5307 S. NATIONAL DRIVE 5307 S. NATIONAL DRIVE 5307 S. NATIONAL DRIVE D.J. KRAHWINKEL D.J. KRAHWINKEL D.J. KRAHWINKEL COUNTY HIGHWAY MAINTENANCE SOUTHGATE MARKET SOUTHGATE MARKET BAILEY'S MARKET	2103 MARYVILLE PIKE 2306 MARYVILLE PIKE 2306 MARYVILLE PIKE 2309 MARYVILLE PIKE 2303 MARYVILLE PIKE 3415 MARYVILLE PIKE 3415 MARYVILLE PIKE 601 MARYVILLE PIKE 601 MARYVILLE PIKE 901 MARYVILLE PIKE 911 MCCLURE LANE 9111 MCCLURE LN 91	** ** ** ** ** ** ** ** ** **	KNOXVILLE		SHWS, FINDS HIST UST FINDS UST HIST UST FINDS NPDES, LUST, UST FINDS NPDES NPDES NPDES HIST UST, SHWS UST HIST UST, SHWS UST HIST UST HIST UST FINDS UST ERNS TRIS TRIS ERNS TRIS ERN
37920 37920 37920 37920 37920	U004165546 U003611116 1016279002 1000482242	2-471200 110009321046 TND987768637	LITTLE RIVER LANDING INC LITTLE RIVER LANDING INC WITHERSPOON, DAVID INCORPORATED WITHERSPOON, DAVID INCORPORATED	3320 OLD MARYVILLE PIKE 3320 OLD MARYVILLE PIKE 901 OLD MARYVILLE PIKE 901 OLD MARYVILLE PIKE	**	KNOXVILLE KNOXVILLE KNOXVILLE KNOXVILLE	TN TN TN TN	UST HIST UST FINDS CERCLIS

ZIP	EDR-ID	Facility ID	Name	Address	Map/Dir/Dist	City	State	Databases
37920	U001314850	2-470463	MOUNT OLIVE AMOCO	OLD MARYVILLE PIKE	**	KNOXVILLE	TN	HIST UST
37920	U003609963	2-050068	TENCO FEED MILL	OLD MARYVILLE PIKE OLD MARYVILLE PIKE	**	KNOXVILLE KNOXVILLE	TN	HIST UST
37920 37920	U004184180 U004164213		MOUNT OLIVE AMOCO FERTILIZER PLANT	OLD MARYVILLE PIKE OLD MARYVILLE PIKE	**	KNOXVILLE	TN TN	UST UST
37920	1016278661	110009312038	WITHERSPOON LANDFILL	OLD MARYVILLE PIKE	**	KNOXVILLE	ŤŇ	FINDS
37920	U004164212		TENCO FEED MILL	OLD MARYVILLE PIKE	**	KNOXVILLE	TN	UST
37920	1000240853	TND980848311	WITHERSPOON LANDFILL	OLD MARYVILLE PIKE	**	KNOXVILLE	<u>TN</u>	CERCLIS
37920 37920	U003609964 1000917116	2-050069 TND063191696	FERTILIZER PLANT COOKS TRAVEL TRAILERS INC	OLD MARYVILLE PIKE PAUL E. LUTH 8136264099	2.2	KNOXVILLE KNOXVILLE	TN TN	HIST UST RCRA-NonGen
37920	1016242339	110007861171	COOKS TRAVEL TRAILERS INC	PAUL E. LUTH 8136264099	**	KNOXVILLE	TN	FINDS
37920	S111798167		GILBERT LN. & PEACHTREE ST.	PEACHTREE STREET	**	KNOXVILLE	TN	NPDES
37920	1016361877	110045012133	KCDC PROPERTIES	1007-1009 PHILLIPS AVE/915 LANGFORD	**	KNOXVILLE	TN	US BROWNFIELDS, FINDS
37920 37920	1016361878	110045012142	RIVERVIEW PROPERTIES	1100 PHILLIPS AVE/1201-1207 ISLAND HO 1107 PHILLIPS AVE	**	KNOXVILLE KNOXVILLE	TN TN	US BROWNFIELDS, FINDS
37920 37920	S107861227 1000916150	110004965994	UNION PRINTERS INC UNION PRINTERS INCORPORATED	1107 PHILLIPS AVE 1107 PHILLIPS STREET		KNOXVILLE	TN	NPDES RCRA-NonGen, FINDS
37920	1015607410	110004300334	CHICKT KINTERS INCORE CITALED	703 PHILLIPS AVE		KNOXVILLE	TN	North Northean, Findbo
37920	1015669916			9055 PICKENS GAP RD		KNOXVILLE	TN	
37920	U004184218		ANDERSON ELEMENTARY	4808 PROSPECT ROAD		KNOXVILLE	TN	HIST UST
37920 37920	S111810750 1000914966	110004957743	NEW PROSPECT PRESBYTERIAN CHURC SMITHS WELDING & IRON WKS INC	4920 PROSPECT ROAD 706 REDWINE		KNOXVILLE KNOXVILLE	TN TN	NPDES RCRA-NonGen, FINDS
37920	1015188814	110004337743	SWITTIS WEEDING & INON WINS INC	1230 RHEA RD		KNOXVILLE	TN	NONA-Nonden, i indo
37920	1015278958			1804 RHEA RD		KNOXVILLE	TN	
37920	1015336699			2220 RHEA RD	**	KNOXVILLE	<u>TN</u>	
37920	S111812418		RIVERLAKE COURT APARTMENTS DEMOI	7505 RIVERLAKE LANE	**	KNOXVILLE KNOXVILLE	TN	NPDES
37920 37920	S114565396 1015660021		HINES FINE SOILS, LLC	3401 RIVERSIDE DRIVE 8700 RUBLE RD		KNOXVILLE	TN TN	
37920	1000915908	TND034685958	AD-GRAPHICS INCORPORATED	RURAL RT 23	**	KNOXVILLE	TN	RCRA-NonGen
37920	1016241678	110007852939	AD-GRAPHICS INCORPORATED	RURAL RT 23	**	KNOXVILLE	TN	FINDS
37920	S117552975	440007000077	KWIK SHOP #26	7608 RUTLEDGE PIKE		KNOXVILLE	TN	LUST
37920 37920	1009653853 S111804415	110027606277	KWIK SHOP 26 ASBURY PROJECT AREA 1	7608 RUTLEDGE PIKE N& S OF CINDER LANE AND NE OF MARB	**	KNOXVILLE KNOXVILLE	TN TN	FINDS, UST NPDES
37920	1015057554		ASBORT FROJECT AREA T	413 SAINT PAUL ST		KNOXVILLE	TN	NEDES
37920	1015644185			8118 SAM CRUZE RD		KNOXVILLE	TN	
37920	1016361880	110045012160	KNOX RIVER WAREHOUSES	2511 SCOTTISH PIKE		KNOXVILLE	<u>TN</u>	US BROWNFIELDS, FINDS
37920 37920	1000578300 U003611029	TND987783479 2-470990	CARGO REMANUFACTURED PRODUCTS, SOUTHERN COFFIN AND CASKET CO.	2547 SCOTTISH PIKE 2547 SCOTTISH PIKE		KNOXVILLE KNOXVILLE	TN TN	RCRA-NonGen HIST UST
37920	10003611029	110009491932	SPECIALTY METALS AND SUPPLY CORPC	2547 SCOTTISH PIKE 2547 SCOTTISH PIKE		KNOXVILLE	TN	US BROWNFIELDS, RCRA-NonGen,
0.020	1000011002	110000101002	or contern mentes has some contents	2017 GGGTTIGHT INC		THORVILLE		FINDS
37920	U004165444		SOUTHERN COFFIN AND CASKET CO.	2547 SCOTTISH PIKE		KNOXVILLE	TN	UST
37920 37920	1001022543 U004165400	110004957253	FINN EQUIPMENT CO THE* LIL OLE MARKET	2651 SCOTTISH PIKE SW 1014 SEVIER AVENUE		KNOXVILLE KNOXVILLE	TN TN	RCRA-NonGen, FINDS UST
37920	U003031873	2-470933	LIL OLE MARKET	1014 SEVIER AVENUE		KNOXVILLE	TN	HIST UST
37920	1014976097	2 11 0000	LIE OLE WATER	1116 SEVIER AVE		KNOXVILLE	TN	11101 001
37920	1000917901	110004975723	KNOX RAG SERVICE	2516 SEVIER AVE		KNOXVILLE	TN	RCRA-NonGen, FINDS
37920	U003610719	2-470324	HOP-IN FOOD STORE #151	2905 SEVIER AVENUE		KNOXVILLE	TN	HIST UST
37920 37920	U004165081 U004165019		HOP IN FOOD STORE 151 FIRE STATION 10	2905 SEVIER AVENUE 2911 SEVIER AVENUE		KNOXVILLE KNOXVILLE	TN TN	UST UST
37920	U003610663	2-470225	FIRE STATION #10	2911 SEVIER AVENUE		KNOXVILLE	TN	HIST UST
37920	S107460208	2470063	BRUCE MONTGOMERY BP, INC.	614 SEVIER AVE		KNOXVILLE	TN	LUST
37920	1015577340	0.470000	DDI ICE MONTCOMEDY DD	615 SEVIER AVE		KNOXVILLE	TN	LUCT TRUCT
37920 37920	S104780898 U001314812	2470063 2-470063	BRUCE MONTGOMERY BP CHEVRON	615 SEVIER AVENUE 615 SEVIER AVENUE		KNOXVILLE KNOXVILLE	TN TN	LUST TRUST HIST UST
37920	U004164938	2-470003	CHEVRON FAMILY FOOD MART	615 SEVIER AVENUE		KNOXVILLE	ŤŇ	LUST, UST
37920	1015639629			802 SEVIER AVE		KNOXVILLE	TN	,
37920	U001314874	2-470770	SEVIER MART	915 SEVIER AVENUE		KNOXVILLE	TN	HIST UST, LUST TRUST,
37920	U001314838	2-470322	KENJO #12	3644 SEVIERVILLE PIKE		KNOXVILLE	TN	LUST, UST HIST UST, UST
37920	U002016405	2-471106	KORNER MARKET	7512 SEVIERVILLE PIKE		KNOXVILLE	TN	HIST UST, LUST, UST
37920	1015625862			7521 SEVIERVILLE PIKE		KNOXVILLE	TN	,,,
37920	1015625942		DALEN DRODUCTO NO	7525 SEVIERVILLE PIKE		KNOXVILLE	TN	202411 0 511120
37920 37920	1000918354 S117036273	110004978409	DALEN PRODUCTS INC SIMS ROAD STREAM RESTORATION	201 SHERLAKE DRIVE SIMS ROAD & DAYLILY DRIVE		KNOXVILLE KNOXVILLE	TN TN	RCRA-NonGen, FINDS NPDES
37920	1015656670		SIMO ROAD STREAM RESTORATION	8536 SPANGLER RD		KNOXVILLE	TN	NI DES
37920	U003610895	2-470645	DOWNTOWN ISLAND HOME AIR	2701 SPENCE LANE		KNOXVILLE	TN	HIST UST, LUST TRUST
37920	U004165288		DOWNTOWN ISLAND AIRPORT	2701 SPENCE LANE		KNOXVILLE	TN	UST
37920 37920	2006820704 1001225660	110004972851	STEVENS AVIATION INC	2701 SPENCE PLACE 2701 SPENCE PLACE		KNOXVILLE KNOXVILLE	TN TN	ERNS RCRA-NonGen, FINDS
37920 37920	S107859218	110004812001	DOWNTOWN ISLAND AIRPORT	2701 SPENCE PLACE 2701 SPENCE PLACE		KNOXVILLE	TN	NPDES
37920	1015175730			119 STONE RD		KNOXVILLE	TN	-
37920	1014837298	110041888703	CEDAR RIDGE APARTMENTS	6033 SUNBEAM LANE		KNOXVILLE	TN	FINDS
37920	1015638404			8005 SWAGGERTY RD		KNOXVILLE	TN	

ZIP	EDR-ID	Facility ID	Name	Address	Map/Dir/Dist	City	State	Databases
37920 37920 37920 37920 37920 37920	1000917753 1016241774 1000916075 1000915919 1015157952 S116232463	110004974911 110007854269 TND041153552 110007852993	KELLER INC WEED-TROL CO WEED-TROL CO LUTTRELL DENTAL LAB	2336 SYLVANIA AVENUE 2704. N T06D81 Y Y Y 2704. N T06D81 Y Y Y 345 N T63 1111 TARKLIN VALLEY RD 1219 TARKLIN VALLEY ROAD	**	KNOXVILLE KNOXVILLE KNOXVILLE KNOXVILLE KNOXVILLE KNOXVILLE	TN TN TN TN TN	RCRA-NonGen, FINDS FINDS RCRA-NonGen RCRA-NonGen, FINDS
37920	U003083543	2-471157	CHRISTENBERRY TRUCKING AND FARM	2335 TEXAS AVENUE		KNOXVILLE	TN	HIST UST, LUST TRUST, LUST, UST
37920 37920	\$116234352 U004184217 U003610750 U004165116 \$111812496 \$111799001 10009157065 \$111812278 \$111811764 U004164820 U003712417 U003970488 U00416482 \$113451859 \$1078559834 \$116232498 \$116232498 \$116232498 \$116232498 \$116232498 \$116232498 \$116232498 \$116232498 \$116232498 \$116232498 \$116232491 \$116234441 \$104837287 \$117343560 \$116234441 \$104837287 \$11734515 \$10534441 \$1068232024 \$1064781943 \$1064781943 \$1064781943 \$1065317344 \$105317345 \$105317345 \$105317345 \$105317345 \$105317345 \$105317345 \$105317345 \$105317345 \$105317345 \$105317345 \$105317345 \$105317345 \$105317345 \$105317345 \$105317345	2-470379 TND030670335 TND003392081 2-450030 2-450031 110013284980 110020982329 TND980513451 110009492986	SOUTH YOUNG HIGH SCHOOL KINGS TEXACO KINGS TEXACO TIPTON STATION ROAD GAS LINE INSTAL TIPTON STATION ROAD GAS LINE INSTAL B & R AUTOMOTIVE DIESEL MCH SP BRADEN TRUCKS INC UHS HEART HOSPITAL UHS HEART HOSPITAL COY STONE COY STONE COY STONE COY STONE 1 COY STONE 1 BULLET BOATS, INC. BROWDER METALS LLC BULLET BOATS, INC. INTERSTATE STEEL CORPORATION CHEROKEE RIDGE APARTMENTS CLEAN WATER WORKS SOUTH CENTRAL BELL KNVLTNYH BELLSOUTH TELECOMMUNICATIONS 812 JAMES GATES PROPERTY G E KNOXVILLE SERVICE CENTER KNOX METALS CORP	1219 TARKLIN VALLEY ROAD	** ** ** ** ** ** ** ** ** **	KNOXVILLE	 	HIST UST HIST UST HIST UST UST NPDES NPDES NPDES RCRA-NonGen RCRA-NonGen NPDES UST HIST UST HIST UST HIST UST HIST UST HIST UST ST FINDS, RCRAInfo-LQG NPDES NPDES NPDES NPDES NPDES NPDES NPDES TINDS CDL FINDS RCRA-NonGen RCRA-NonGen RCRA-NonGen, FINDS LUST FINDS FINDS FINDS FINDS FINDS
37921 37921 37921 37921 37921 37921	1009665907 1009663388 1009773617 1009789642 1009787551 1009666852	110027687787 110027642406 110027781069 110027787633 110027787223 110027664800	POWELL CONSTRUCTION CO LUNN REAL ESTATE INVESTMENTS AMOCO FOOD SHOP #109 AZTEX BULK PLANT CARGO OIL CO., INC. R AND M CLIMATE CONTROL, INC.		** ** ** ** **	KNOXVILLE KNOXVILLE KNOXVILLE KNOXVILLE KNOXVILLE KNOXVILLE	TN TN TN TN TN TN	FINDS FINDS FINDS FINDS FINDS FINDS
37921 37921 37921 37921 37921 37921	1009661170 1009667459 1009657513 1009767914 1009773301 952994730	110027655106 110027678779 110027657408 110027745420 110027751742	HUMAN S BP SERVICE MULLINS MARKET #1 CITY OF KNOXVILLE GARAGE PLEASANT RIDGE 66 SERV PILOT OIL #201		** ** ** ** **	KNOXVILLE KNOXVILLE KNOXVILLE KNOXVILLE KNOXVILLE KNOXVILLE	TN TN TN TN TN TN	FINDS FINDS FINDS FINDS FINDS ERNS
37921 37921 37921 37921 37921	1009791831 1009766447 1009769087 952994731 1009766965	110027788124 110027779438 110027743066 110027772587	BOWMAN TRANSPORTATION INC BURNETTE ASSOCIATES INC CONVENIENCE CENTER RENTAL UNIFORM CO INC		** ** ** **	KNOXVILLE KNOXVILLE KNOXVILLE KNOXVILLE KNOXVILLE	TN TN TN TN TN	FINDS FINDS FINDS ERNS FINDS
37921 37921 37921 37921 37921 37921 37921 37921 37921	1009766965 1009677124 1009699313 1009768078 1009733141 1009701099 1009662177 1009669139 1009656649 2010106590	110027773507 110027733503 110027651583 110027763579 110027723104 110027653545 110027668753 110027667193	WEST HAVEN SHELL KNOXVILLE IRON CO. INC. AAA COOPER TRANSPORT RODDY COCA-COLA BOTTLING CO. FRITO LAY INC ROCKWOOD IRON METAL ROLLINS LEASING CORP SOCI 76 STATION		** ** ** ** ** ** ** **	KNOXVILLE	TN T	FINDS HMIRS

ZIP	EDR-ID	Facility ID	Name	Address	Map/Dir/Dist	City	State	Databases
37921	1009698399	110027705106	FIRE STATION #7		**	KNOXVILLE	TN	FINDS
37921	1009700907	110027754044	AIRCO FORMERLY SELOX, INC.		**	KNOXVILLE	TN	FINDS
37921 37921	1009671785 1009767214	110027728984 110027727565	HUMBOLDT EXPRESS COUNTRY WIDE TRUCK SERVICE		**	KNOXVILLE KNOXVILLE	TN TN	FINDS FINDS
37921	1009653952	110027727303	J D RICHARDSON TRUCKING CO		**	KNOXVILLE	ŤŇ	FINDS
37921	1009674981	110027731989	FRAKER SALES CO.,INC.		**	KNOXVILLE	TN	FINDS
37921 37921	1009658971 1009660486	110027639820 110027628173	W T WARREN DISTRIBUTING INC CITGO PET CORP		**	KNOXVILLE KNOXVILLE	TN TN	FINDS FINDS
37921	1009780425	110027020173	SAM EARLY CHILDHOOD CENTER		**	KNOXVILLE	TN	FINDS
37921	2013007272				**	KNOXVILLE	TN	HMIRS
37921	1009774696	110027774629	BEAUMONT ELEMENTARY		**	KNOXVILLE	TN	FINDS
37921 37921	1009700352 1009697799	110027624710 110027704535	LESSARD IND INC TAMKO ASPHALT PRODUCTS INC		**	KNOXVILLE KNOXVILLE	TN TN	FINDS FINDS
37921	1009656089	110027704333	UNKNOWN-OUR #58-9226-129		**	KNOXVILLE	ŤŇ	FINDS
37921	1009782217 1009656674	110027760386	BAXTER AVENUE SPUR		**	KNOXVILLE	TN	FINDS
37921	1009656674	110027610814	D AND V DISTRIBUTING CO SCHUBERT LUMBER CO		**	KNOXVILLE	TN	FINDS
37921 37921	1009770084 1009692540	110027782282 110027709674	FLATT PLUMBING CO INC		**	KNOXVILLE KNOXVILLE	TN TN	FINDS FINDS
37921	1009092040	110027703074	COOK'S PEST CONTROL		**	KNOXVILLE	TN	FINDS
37921	1009660013 1009661152	110027647544 110027654848	COOK'S PEST CONTROL ELM STREET GARAGE		**	KNOXVILLE	TN	FINDS
37921	1009772717	110027751458 110027783806	MLB BUILDING		**	KNOXVILLE	TN	FINDS
37921 37921	1009774848 1009650195	110027783806 110027604867	CALLIE S MARKET KUB WASTE WATER PLANT		**	KNOXVILLE KNOXVILLE	TN TN	FINDS FINDS
37921	1009030193	110027004007	NORTHWEST MARKET		**	KNOXVILLE	TN	FINDS
37921	1009664578 1009698229	110027769136 110027629742	FORMERLY GAS PLUS OF KNOXVILLE		**	KNOXVILLE	TN	FINDS
37921	1009698229	110027667317	FASTOP #214		**	KNOXVILLE	TN	FINDS
37921 37921	1009696495 1009787080	110027672347 110027758825	DON S USED TIRES ID # 2-471043 SAFTY RESTRAINTS DIV		**	KNOXVILLE KNOXVILLE	TN TN	FINDS FINDS
37921	953085851	110021130023	SALTI KESTKAINTS DIV		**	KNOXVILLE	TN	ERNS
37921	1009692498	110027700272 110027712606	TIMBERS		**	KNOXVILLE	TN	FINDS
37921	1009696653	110027712606	LOOMIS, FARGO AND CO.		**	KNOXVILLE	TN	FINDS
37921 37921	1009657692 1009664755	110027693208 110027673140	WAREHÔUSE VACANT RITE STOP FOOD MART #5		**	KNOXVILLE	TN TN	FINDS FINDS
37921	1009697966	110027073140	A T & T WIRELESS		**	KNOXVILLE	TN	FINDS
37921	1009658622	110027748052 110027689455	WEIGEL S #45		**	KNOXVILLE	TN	FINDS
37921	1009767018 1009663940	110027778091	A G HEINS CO INC		**	KNOXVILLE	TN	FINDS
37921 37921	1009663940	110027662651 110027624514	RACEWAY #6757 WEIGEL S # 22		**	KNOXVILLE KNOXVILLE	TN TN	FINDS FINDS
37921	1009656670	110027624514	SOUTHERN FACILITIES INC		**	KNOXVILLE	TN	FINDS
37921	1009657691	110027693164 110027742977	WAREHOUSE VACANT		**		TN	FINDS
37921	1009769073	110027742977	PALM BEACH CO		**	KNOXVILLE	TN TN	FINDS
37921 37921	1009661305 1009657033	110027689482 110027627815	SHELL OIL CO CUMBERLAND TRUCK SALES		**	KNOXVILLE KNOXVILLE	TN	FINDS FINDS
37921	1009783086	110027755748	BP PRODUCTS NORTH AMERICA		**	KNOXVILLE	ŤŇ	FINDS
37921	1009784487 1009656964	110027761820	BRUCE TERMINIX CO INC		**	KNOXVILLE	TN	FINDS
37921 37921	1009656964 1009767636	110027614302 110027778395	DAVIS OIL AND SUPPLY CO. BI-LO OIL #10		**	KNOXVILLE KNOXVILLE	TN TN	FINDS FINDS
37921	1009767636	110027776393	ROHM AND HAAS TENNESSEE INC		**	KNOXVILLE	TN	FINDS
37921	1009771653	110027771052	ROADWAY EXPRESS INC		**	KNOXVILLE	TN	FINDS
37921	1009663504	110027662232	REDEMPTION CHRISTIAN CENTER		**	KNOXVILLE	<u>TN</u>	FINDS
37921	1009773622	110027781112 110027765808	AMOCO OIL CO		**	KNOXVILLE KNOXVILLE	TN TN	FINDS FINDS
37921 37921	1009773415 1009768732	110027703808	ROBERT C DAVIS RAINBO BAKING CO		**	KNOXVILLE	TN	FINDS
37921	1009697293	110027735119	KNOXVILLE BEVERAGE CO		**	KNOXVILLE	TN	FINDS
37921	1009770835	110027743397	PENSKE TRUCK LEASING CO.,L.P.		**	KNOXVILLE	<u>TN</u>	FINDS
37921	1009698984	110027714944	FAVORITE MARKET #406 CHATTANOOGA BRICK TILE CO		**	KNOXVILLE KNOXVILLE	TN TN	FINDS FINDS
37921 37921	1009656648 1009659465	110027608765 110027642843	STEEL SERVICE CO		**	KNOXVILLE	TN	FINDS
37921	953084961				**	KNOXVILLE	TN	ERNS
37921	1009658348	110027687082	GOODFELLAS NO.2, INC		**	KNOXVILLE	TN	FINDS
37921 37921	1009769905 1009782178	110027770482 110027754865	REGAL PETROLEUM AVERRETT EXPRESS		**	KNOXVILLE KNOXVILLE	TN TN	FINDS FINDS
37921	2014005571	110021104000	AVEIGNETT EXTINEOU			KNOXVILLE	TN	HMIRS
37921	1009661182	110027655605	INDUSTRIAL SUPPLY		**	KNOXVILLE	TN	FINDS
37921	1009665498	110027707916	MOUNTAIN MARKET		**	KNOXVILLE	TN	FINDS
37921 37921	1009667058 2012106640	110027699122	OAKWOOD MEDICAL CENTER		**	KNOXVILLE KNOXVILLE	TN TN	FINDS HMIRS
37921	1009668409	110027639269	JOHN F LONAS PLUMBING AND HEATING		**	KNOXVILLE	TN	FINDS
37921	1009662261	110027683941	MODERN SUPPLY CO		**	KNOXVILLE	TN	FINDS
37921	1009773654	110027783450	SERVICE PUMP, INC.		**	KNOXVILLE	TN	FINDS
37921	1009773900	110027752091	PILOT STORE #111		**	KNOXVILLE	TN	FINDS

# # # # # # # # # #	ZIP	EDR-ID	Facility ID	Name	Address	Map/Dir/Dist	City	State	Databases
2014/04/079 10007797949 100007797949 100007797949 100007797949 100007797949 100007797949 100007797949 10000779	37921	953084960					KNOXVILLE	TN	ERNS
10098971 10098978 1009797875 10098978 1009897			110027761456	MCSPADDEN ST MARKET					
1999 1999			440007004754	MID DADIC CENTED					
1008997282 1008774891 1008774891 1008768293 100896813	37921 37921	1009668718	110027691754	MID PARK CENTER THIRD CREEK PHILLIPS 66			KNOXVILLE KNOXVILLE		
10000000077 10007000070 10007000070	37921					**			
1000805787 1002776780 100	37921	1009699977	110027660074	KNOXVILLE UTILITIES BOARD		**	KNOXVILLE		
1009694190 10097094050 1	37921	1009693787	110027719798	E-Z SERVE #7006		**	KNOXVILLE		
100978778 100978780 100978981 10098881 10098881 10098881 1009888			110027668325						
1000668655 1000767616 1000767616 1000767616 10007767616 10007767616 1000776761 100077661 1000776	37921	1009694190	110027690586	FIN-CLAIR CORP		**	KNOXVILLE		
1008657483 10027769780 1002779780 10027797979 1002779795 1002797979 1002797979 1002797979 1002797979 1002797979 1002797979 1002797979 1002797979 1002797979 1002797979 10027999 10027999 10027999 10027999 10027999 10027999 10027999 10027999 10027999 10027999 10027999 10027999 10027999 10027999 1002799 10027999 10027999 10027999 10027999 10027999 1002799 10027999 1	37921 37921	1009761764	110027764505	OLIALITY INSULATION CORP		**	KNOXVILLE		
100069089 10007679746						**			
1009770746 1009779076 1009779076 1009779076 1009779076 1009779076 1009779076 1009779076 1009779076 1009779076 1009779076 1009779076 1009779076 1009779076 1009779076 10097790777 10097790777 10097790777 10097790777 10097790777 10097790777 10097790777 10097790777 10097790777 100977907 1009779077 100977907 10	37921	1009660080	110027675406	SPRINT PCS-MSC		**			
1002797098	37921	1009770746	110027719351	COCA COLA ENTERPRISES		**	KNOXVILLE		
10027786987 10027786987 10027786987 10027786987 100286987 100286987 100286987 100286987 100286987 100286987 100286987 100286987 1002869	37921	1009656346	110027612778	FORMERALLY EXXON		**	KNOXVILLE		
1009989875 1009789988 1009789988 1009789988 1009789988 1009789989 100978998 10097		1009653919	110027607098	HEISKELL STREET AMOCO		**			
100960043 1002777529 1002777529 1002777529 1002777529 1002777529 1002775752 10027775752 10027775752 1002775752 10		1009770660	110027782424						
1009660992 1009767861 1009788824 1009788824 1	37921	1009699975	110027639996			**	KNOXVILLE		
100277678 10027678 10027768 10027768 1002		1009660992				**			
10095895868 100077658852 100977658852 100977658852 100977658852 100977658852 100977658852 10097766818 1000777681 100077681 100077681	37921	2010102954				**	KNOXVILLE		HMIRS
1998-1998-2281 1998-2281	37921		110027765782			**			
1992/19986489 1992/19986189 1992/19986189 1992/19986189 1992/19986189 1992/19986189 1992/19986189 1992/19986189 1992/19986189 1992/19986189 1992/19986189 1992/19986189 1992/19986189 1992/19986189 1992/1998619 1992/			110027659852						
37921 10096746918 WESTERN AVE. WRECKER SERVICE WRODYNULLE TN FINDS THAPPA AUTO PARTS WRODYNULLE TN FINDS WRODYNULLE TN FIN	37921	1009662281	110027692566			**	KNOXVILLE		
37921 1009676131 110027773471 110027704811 110027704811 110027704811 110027704811 110027704811 110027704811 110027704811 110027704811 110027704811 110027704811 110027704811 110027704811 110027704811 110027704811 110027704811 110027706804 11002706804 1100	37921		110027696032			**	KNOXVILLE KNOXVILLE		
37921 1009661341 100277704191 PUBLIX OIL TERMINAL						**			
37922 1009772610 1002774194 MAYNARD ELEMENTARY	37921	1009661341	110027704811	PUBLIX OIL TERMINAL		**	KNOXVILLE		
37921 10093768541 110027768548	37921	1009772010					KNOXVILLE		
37921 1009654631 110027763649 MEST VIEW	37921			07501 110 141110 014 014075140 1140		**	KNOXVILLE		ERNS
1009774612 1009774617 100974617 100	37921		110027706604			**	KNOXVILLE		
37921 1009773878 110027784387 1002778478 17002778478 17002778478 17002778478 17002778478 1700278478 1700278878 1700278878 1700278878 1700278878 1700278888 17									
37921 1009776375 110027704401 10027763734 110027763734 170027763734 170027763734 170027763734 17002763735 17002763735 17002763735 17002763735 17002763735 17002763735 17002763735 17002763735 17002763735 17002763735 17002763735 17002763735 17002763735 17002763735 17002763736 17002763735 17	37921	1009773661	1100277783487	SERVICE STATION MAINTENANCE, INC		**	KNOXVILLE		
37921 1009661924 10027763573 170027763792 170027657573	37921		110027718708				KNOXVILLE		
37921 1009567251 110027769393 1100276892140 1100276892140 1100276892140 1100276892140 1100276892140 1100276892140 1100276892160 1100276892160 1100276892160 1100276892160 1100276892160 1100276822160 1100276822160 1100276822160 1100276822160 1100276822160 1100276822160 1100276822160 1100276822160 1100276822160 1100276822160 1100276822160 1100276822160 1100276822160 1100276822160 1100276822160 1100276822160 1100276822160 1100276822160 110027682170 110027682170	37921	1009661325	110027704401	PORCELAIN PRODUCTS CO		**			
37921 10096678972 1100276305210 HARRY C INMAN "		1009699324	110027651734			**			
37921 1009676873 110027630543 110027630543 SQUITH CENTRAL BELL AUTO OPERATION		1009/6/251	110027736939			**			
37921 1009666677 1100277262510 WGIGEL S #43 WIGEL S #43 WIGEL S #43 WATKINS MOTOR LINES WATKINS WILLES W	37921 37921	1009692440	110027669721	SOUTH CENTRAL RELLATION OPERATION		**	KNOXVILLE KNOXVILLE		
37921 10097778043 1009778045 1009778045 1009778045 1009778045 1009778045 1009778045 1009778045 1009778045 1009778045 1009780831 1009778045 1009780831 1009778045 1009780831 1009778045 1009780831 1009778045 1009780831 1009780831 1009780831 1009780831 1009780831 1009780831 1009780831 1009780831 1009808124 1009808		1009666677	110027625210			**			
37921 10097778043 1009778045 1009778045 1009778045 1009778045 1009778045 1009778045 1009778045 1009778045 1009778045 1009780831 1009778045 1009780831 1009778045 1009780831 1009778045 1009780831 1009778045 1009780831 1009780831 1009780831 1009780831 1009780831 1009780831 1009780831 1009780831 1009808124 1009808	37921	1009676012	110027722356	WATKINS MOTOR LINES		**	KNOXVILLE		FINDS
37921 10096666667 1100277624916 WEIGEL S.#12 WEIGEL S.#1	37921		110027760475	MRS KINSER S FOODS INC		**			
37921 10097736381 110027774521 BARS DELI MART KNOXVILLE TN FINDS						**			
37921 1009774121 100027774521 10027774521 10027774521 1002763499 1002	37921	1009666667	110027624916	WEIGEL S #12		**	KNOXVILLE		
37921 1009698124 11002776349940 KAY S ICE CREAM OF KNOXVILLE INC 11009698128 110027763459 KNOXVILLE FORD TRACTOR, INC 1009698128 110027663730 RBM CO INC RBM CO	37921		110027710031	REARS DELIMART		**	KNOXVILLE KNOXVILLE		
1009692878 1100277635439 110027663730 8MD CO INC 1009664316 110027663730 8MD CO INC 17007 - SR-169 (MIDDLEBROOK PIKE) FROM LM 7 110027663730 110027663730 110027663730 110027663730 110027663730 110027663730 110027663730 110027663730 110027663730 110027663730 110027663730 110027663730 110027663730 110027663730 110027663730 11002769332 110027690 11		1009698124	110027774321	KAY S ICE CREAM OF KNOXVILLE INC		**			
1009664316 110027663730 RBM CO INC TDOT - SR-169 (MIDDLEBROOK PIKE) FRC SR-169 (MIDDLEBROOK PIKE) FROM LM 7 SR-1169 (MIDDLEBROOK PIKE PIKE PIKE PIKE PIKE PIKE PIKE PIK	37921	1009692878	110027735459	KNOXVILLE FORD TRACTOR, INC			KNOXVILLE		
37921 S114526221	37921	1009664316		RBM CO INC			KNOXVILLE		
37921 1000914982 TND003382967 TDOT - SR-62 (WESTERN AVE.) FROM EA: SR-62 (WESTERN AVE.) FROM EAST OF T	37921	S111825157		TDOT - SR-169 (MIDDLEBROOK PIKE) FRC	SR-169 (MIDDLEBROOK PIKE) FROM LM 7		KNOXVILLE		NPDES
37921 1000914982 TND003382967 KNOXVILLE RÓD & BEARING CO 111 N 17TH ST KNOXVILLE TN RCRA-NonGen 111 N TN RCRA-NonGen 111 N TN RCRA-NonGen 111 N TN TN TN TN TN TN	37921	S114526221			SR-115 (US-129) INTERSECTION AT MALU				
37921 1014975483 37921 1010022590 TND061010054 TENNESSEE-KY AUTMTC SPRINKLER* 1997 ** KNOXVILLE TN RCRA-NonGen 111 N 17TH ST			TND003382967				KNOXVILLE KNOXVILLE		
37921 1001022590 TND061010054 TENNESSEE-KY AUTMTC SPRINKLER* 1997 ***	37921	1014975483	1140000002007	THORVILLE HOD & BEARING OF	111 N 17TH ST				NOIO (Noileell
100 100			TND061010054	TENNESSEE-KY AUTMTC SPRINKLER*			KNOXVILLE	TN	RCRA-NonGen
37921 U003611072 2-471112 SOCI 76 STATION 24TH ST. AT PARTNER'S PLACE ** KNOXVILLE TN UST	37921	1016242273	110007860369	TENNESSEE-KY AUTMTC SPRINKLER*					FINDS
37921 U003610926 2-470709 UNKNOWN-OUR #58-9226-129 1200 WEST 5TH AVENUE (I-75 AND 5TH) KNOXVILLE TN HIST UST 37921 U004165321 U004165321 UNKNOWN OUR 58 9226 129 1200 WEST 5TH AVENUE (I-75 AND 5TH) KNOXVILLE TN HIST UST 37921 1015259658 1644 AILOR AVE KNOXVILLE TN 37921 U004165330 AAA RENTAL CENTER 1718 AILOR AVENUE KNOXVILLE TN UST 37921 U003610934 2-470722 AAA RENTAL CENTER 1718 AILOR AVENUE KNOXVILLE TN HIST UST 37921 1015293227 AAA RENTAL CENTER 1718 AILOR AVENUE KNOXVILLE TN HIST UST 37921 1015293227 FNOXVILLE TN HIST UST 37921 1015293327 KNOXVILLE TN HIST UST 37921 1015293327 FNOXVILLE TN FINDS 37921 1016976393 TNR000037754 TDOT 2016 AILOR AVENUE KNOXVILLE TN RCRAInfo-SQG 37921 1016976393 TNR000037754 TDOT 2016 AILOR AVENUE KNOXVILLE TN RCRAInfo-SQG 37921 1016976393 TNR000037754 TDOT 2016 AILOR AVENUE KNOXVILLE TN RCRAInfo-SQG 37921 1016976393 TNR000037754 TDOT 2016 AILOR AVENUE KNOXVILLE TN RCRAInfo-SQG				COCL 7C CTATION	807 NORTH 21ST ST				
37921 U003610926 2-470709 UNKNOWN-OUR #58-9226-129 1200 WEST 5TH AVENUE (I-75 AND 5TH) KNOXVILLE TN HIST UST 37921 U004165321 U004165321 U004165321 U004165321 U004165330 AAA RENTAL CENTER 1718 AILOR AVE KNOXVILLE TN UST 37921 U003610934 2-470722 AAA RENTAL CENTER 1718 AILOR AVENUE KNOXVILLE TN HIST UST 37921 1015293227 AAA RENTAL CENTER 1718 AILOR AVENUE KNOXVILLE TN HIST UST 37921 1015293227 FNOXVILLE TN HIST UST 37921 1017373438 110061058536 TDOT 2016 AILOR AVENUE KNOXVILLE TN FINDS 37921 1016976393 TNR000037754 TDOT 2016 AILOR AVENUE KNOXVILLE TN RCRAInfo-SQG 37921 1016976393 TNR000037754 TDOT 2016 AILOR AVENUE KNOXVILLE TN RCRAInfo-SQG 37921 1016976393 TNR000037754 TDOT 2016 AILOR AVENUE KNOXVILLE TN RCRAInfo-SQG 37921 1016976393 TNR000037754 TDOT 2016 AILOR AVENUE KNOXVILLE TN RCRAInfo-SQG			2 471112						
37921 U004165321 UNKNOWN OUR 58 9226 129 1200 WEST 5TH AVENUE Ì 75 AND 5TH KNOXVILLE TN UST 37921 1015259658 1644 AILOR AVE KNOXVILLE TN 37921 U004165330 AAA RENTAL CENTER 1718 AILOR AVENUE KNOXVILLE TN UST 37921 U003610934 2-470722 AAA RENTAL CENTER 1718 AILOR AVENUE KNOXVILLE TN HIST UST 37921 1015293227 1925 AILOR AVENUE KNOXVILLE TN 37921 1017373438 110061058536 TDOT 2016 AILOR AVENUE KNOXVILLE TN FINDS 37921 1016976393 TNR000037754 TDOT 2016 AILOR AVENUE KNOXVILLE TN FINDS 37921 \$107460437 2471145 SHAMROCK ORGANICS 2501 AIL OR AVENUE KNOXVILLE TN NPDES					1200 WEST 5TH AVENUE (I-75 AND 5TH)				
37921 1015259658 1644 AILOR AVE 1644 AILOR AVE 1718 AILOR AVE 1718 AILOR AVE 1718 AILOR AVENUE 1718 AILOR AVEN			_ 110100						
37921 U004165330 AAA RENTAL CENTER 1718 AILOR AVENUE KNOXVILLE TN UST 37921 U003610934 2-470722 AAA RENTAL CENTER 1718 AILOR AVENUE KNOXVILLE TN HIST UST 37921 1015293227 1017373438 110061058536 TDOT 2016 AILOR AVENUE KNOXVILLE TN FINDS 37921 1016976393 TNR000037754 TDOT 2016 AILOR AVENUE KNOXVILLE TN RCRAInfo-SQG 37921 1016976393 TNR000037754 TDOT 2016 AILOR AVENUE KNOXVILLE TN RCRAInfo-SQG 37921 1016976393 TNR000037754 TDOT 2016 AILOR AVENUE KNOXVILLE TN RCRAInfo-SQG	37921	1015259658			1644 AILOR AVE		KNOXVILLE		
37921 1015293227 1925 AILOR AVE KNOXVILLE TN 37921 1017373438 110061058536 TDOT 2016 AILOR AVENUE KNOXVILLE TN FINDS 37921 1016976393 TNR000037754 TDOT 2016 AILOR AVENUE KNOXVILLE TN RCRAInfo-SQG 37921 \$107460437 2471145 SHAMROCK ORGANICS 2501 AILOR AVENUE KNOXVILLE TN NPDES	37921	U004165330			1718 AILOR AVENUE		KNOXVILLE	TN	
37921 1017373438 110061058536 TDOT 2016 AILOR AVENUE KNOXVILLE TN FINDS 37921 1016976393 TNR000037754 TDOT 2016 AILOR AVENUE KNOXVILLE TN RCRAInfo-SQG 37921 \$107463437 2471145 SHAMROCK ORGANICS 2501 AIL OR AVENUE KNOXVILLE TN NPDES			2-470722	AAA RENTAL CENTER					HIST UST
37921 1016976393 TNR000037754 TDOT 2016 AILOR AVENUE KNOXVILLE TN RCRAInfo-SQG 37921 S107460437 2471145 SHAMROCK ORGANICS 2501 AILOR AVENUE KNOXVILLE TN NPDES		1015293227	110061050500	TDOT			KNOXVILLE		EINDS
37921 S107460437 2471145 SHAMROCK ORGANICS 2501 ALLOR AVENUE KNOXVILLE TN NPDES		1017373438							
37921 S113451389 SHAMROCK ORGANICS 2501 AILOR AVENUE KNOXVILLE TN NPDES		S107460437							
	37921	S113451389	-	SHAMROCK ORGANICS	2501 AILOR AVENUE		KNOXVILLE		NPDES

ZIP	EDR-ID	Facility ID	Name	Address	Map/Dir/Dist	City	State	Databases
37921	S106706513	2470273	CONOCO #42094	2417 ALCOA HIGHWAY		KNOXVILLE	TN	LUST TRUST
37921	U004184174	0.470400	KNOXVILLE SHOP	3001 ALCOA HIGHWAY		KNOXVILLE	TN	LUST, UST
37921 37921	U002099749 1015345545	2-470409	KNOXVILLE SHOP	3001 ALCOA HIGHWAY 2309 AMHERST RD		KNOXVILLE KNOXVILLE	TN TN	HIST UST
37921	U003611089	2-471150	J D RICHARDSON TRUCKING CO	3011 AMHERST ROAD		KNOXVILLE	TN	HIST UST
37921	U004165522		J D RICHARDSON TRUCKING CO	3011 AMHERST ROAD		KNOXVILLE	TN	UST
37921 37921	S111805667 1015493164		KNOXVILLE CONCRETE, INC	3021 AMHERST ROAD 4317 ANGOLA RD		KNOXVILLE KNOXVILLE	TN TN	NPDES
37921	S111798202		THIRD CREEK SEWER REPAIR @ WEST H	APPROXIMATELY 200 LF WEST FROM TO	**	KNOXVILLE	TN	NPDES
37921 37921	U003610591 U004164939	2-470064	BRUCE TERMINIX CO INC BRUCE TERMINIX CO INC	500 ARTHUR ST. 500 ARTHUR ST.		KNOXVILLE KNOXVILLE	TN TN	HIST UST LUST, UST
37921	S104780838	2470064	TERMINIX FACILITY	500 ARTHUR STREET		KNOXVILLE	TN	LUST TRUST
37921	1015493501			4321 BALL CAMP PIKE		KNOXVILLE	TN	
37921 37921	U002100032 U004165497	2-471107	RUFRUS H SMITH, JR. AND CO, INC RUFRUS H SMITH. JR. & CO. INC	4909 BALL ROAD 4909 BALL ROAD		KNOXVILLE KNOXVILLE	TN TN	HIST UST LUST, UST
37921	U002016471	2-471108		4917 BALL ROAD		KNOXVILLE	TN	HIST UST
37921	U004165498		QUALITY INSULATION CO QUALITY INSULATION CO	4917 BALL ROAD		KNOXVILLE	TN	LUST, UST
37921 37921	U004165538 U001908394	2-471180	FLATT PLUMBING CO INC FLATT PLUMBING CO INC	5507 BALL CAMP ROAD 5507 BALL CAMP ROAD		KNOXVILLE KNOXVILLE	TN TN	LUST, UST HIST UST
37921	1010046896	110028214073	HIGHERS ESTATES	BALL CAMP PARKWAY AND BAKERTOWN	**	KNOXVILLE	TN	ICIS, FINDS
37921	1015403805		DALM DEAGLEGO	3019 BARNARD RD		KNOXVILLE	TN	LUCTLICT
37921 37921	U004184183 1016345312	110038693483	PALM BEACH CO BROOKSIDE MILLS	522 WEST BAXTER 523 W. BAXTER AVENUE		KNOXVILLE KNOXVILLE	TN TN	HIST UST US BROWNFIELDS, FINDS
37921	1000918427	110009448008	GUN SHOP THE	601 BAXTER AVE NW		KNOXVILLE	TN	RCRA-NonGen, FINDS
37921	1000916677	TND055577324	CABINET CRAFT	601 BAXTER AVENUE		KNOXVILLE	TN	RCRA-NonGen
37921 37921	1000914991 S101134975	TND003383296 2-470023	FURNITURE FASHIONS INC LOWRY'S	601 BAXTER AVENÜE 815 W BAXTER AVE		KNOXVILLE KNOXVILLE	TN TN	RCRA-NonGen HIST_LUST CO, LUST
37921	U002016431	2-470023	BAXTER AVENUE SPUR	815 WEST BAXTER AVENUE 911 W BAXTER AVE		KNOXVILLE	TN	HIST UST, LUST, UST
37921	1015672276		DIL OT OIL HOLD	911 W BAXTER AVE	**	KNOXVILLE	TN	LUCT
37921 37921	S109538680 1000883641	110002455753	PILOT OIL #214 BIONOMICS, INC.	800 BEAMOUNT 1550 BEAR CREEK ROAD		KNOXVILLE OAK RIDGE	TN TN	LUST RCRA-NonGen, FINDS
37921	S116232573			1343 BEAUMONT AVENUE		KNOXVILLE	TN	
37921	1000915807	110004963415	TIEDGE FRED FURNITURE INC	1524 BEAUMONT		KNOXVILLE KNOXVILLE	TN	RCRA-NonGen, FINDS
37921 37921	1015637387 U002099906	2-470779	FRIENDS FOOD MART	800 BEAUMONT AVE 800 BEAUMONT AVENUE		KNOXVILLE	TN TN	HIST UST, LUST, UST
37921	U004184223		BEAUMONT ELEMENTARY	1211 BEAUMOUNT AVENUE		KNOXVILLE	TN	HIST UST
37921 37921	S116233400 U004165142		KNOXVILLE UTILITIES BOARD	2617 BELMONT HEIGHTS 514 BERNARD ST.	**	KNOXVILLE KNOXVILLE	TN TN	LUST, UST
37921	U003878029	2-471290	KNOX COUNTY E-911 CENTER	605 BERNARD ST.		KNOXVILLE	TN	HIST UST, UST
37921	1010332417	TNR000012195	BELLSOUTH TELECOMMUNICATIONS BELLSOUTH TELECOMMUNICATIONS	BERNARD AVENUE, MANHOLE 3-1-3 BERNARD AVENUE, MANHOLE 3-1-3	**	KNOXVILLE	TN	RCRA-NonGen
37921 37921	1010456354 1001233713	110031324001 110005003539	NORFOLK SOUTHERN RAILWAY CO	BERNARD AVENUE, MANHOLE 3-1-3 444 WEST BLOUNT AVENUE BRIDGE	**	KNOXVILLE KNOXVILLE	TN TN	FINDS RCRA-NonGen, FINDS
37921	S111807333	110003003339	BOBCAT OF KNOXVILLE	4600 BOBCAT LANE	**	KNOXVILLE	TN	NPDES
37921	S111809914		BOBCAT OF KNOXVILLE	4600 BOBCAT LANE	**	KNOXVILLE	TN	NPDES
37921 37921	1016257300 1000919074	110008130101 TND990652885	MEDICAL GASES, INC. MEDICAL GASES, INC.	PO BOX 4171 PO BOX 4171	**	KNOXVILLE KNOXVILLE	TN TN	FINDS RCRA-NonGen
37921	1016242171	110007859219	A-1 WIPING RAG CO	PO BOX 4184	**	KNOXVILLE	TN	FINDS
37921	1000916776	TND057052516	A-1 WIPING RAG CO	PO BOX 4184	**	KNOXVILLE	TN	RCRA-NonGen
37921 37921	1016241293 1000914964	110007847731 TND003381464	TOWE IRON WORKS INC TOWE IRON WORKS INC	PO BOX 4191 PO BOX 4191		KNOXVILLE KNOXVILLE	TN TN	FINDS RCRA-NonGen
37921	1000916838	TND058657644	COBRA MANUFACTURING PRIN TEX INC.	PO BOX 4246	**	KNOXVILLE	TN	RCRA-NonGen
37921 37921	1016242200 1016241022	110007859530 110007844128	COBRA MANUFACTURING PRIN TEX INC.	PO BOX 4246 PO BOX 4312	**	KNOXVILLE KNOXVILLE	TN TN	FINDS FINDS
37921	1000914448	TND000004986	FORMALL PLASTICS INC FORMALL PLASTICS INC	PO BOX 4312 PO BOX 4312		KNOXVILLE	TN	RCRA-NonGen
37921	U003610859	2-470578	ROHM AND HAAS TENNESSEE INC	PO BOX 591 730 DALE AVENUE		KNOXVILLE	TN	HIST UST
37921 37921	U004165242 1016257389	110008131048	RÖHM AND HAAS TENNESSEE INC SUR-CUT TOOL & CUTTR GRNDG INC	PÓ BÓX 591 730 DALE AVENUE PO BOX 7165	**	KNOXVILLE KNOXVILLE	TN TN	UST FINDS
37921	1000919289	TND990655888	SUR-CUT TOOL & CUTTR GRINDG INC	PO BOX 7165 PO BOX 7165	**	KNOXVILLE	TN	RCRA-NonGen
37921	1004598508	TND987791290	TRANSFER STATION	1910 BOYD ST		KNOXVILLE	TN	PADS
37921 37921	1004782885 S116233512	TNR000009134	APPLIED COATINGS INC	2921 BRADLEY LAKE LANE 2907 BRAGG STREET		KNOXVILLE KNOXVILLE	TN TN	RCRA-NonGen
37921	1009319047	110024464961	MAGELLAN KNOXVILLE I TERMINAL	BRIAN KIRK	**	KNOXVILLE	TN	FINDS
37921	1015081917			6200 BRYAN LN		KNOXVILLE	TN	
37921 37921	S116234732 1007995364	110020797468	ON NE SIDE OF BURNSIDE BETWEEN TEN	909 BURGESS AVENUE 2522 BURNSIDE ST KNOXVILLE TN 37921		KNOXVILLE KNOXVILLE	TN TN	FINDS
37921	1015401236	110020131400	SITTLE SIDE OF BORROUDE BETWEEN TEL	3003 BURNSIDE ST		KNOXVILLE	TN	11100
37921	U004165152	0.470040	LESSARD IND INC	2501 BYINGTON BEAVER RIDGE ROAD		KNOXVILLE	TN	UST
37921 37921	U003610997 U004165408	2-470942	TIMBERS TIMBERS	2612 BYINGTON SOLWAY ROAD 2612 BYINGTON SOLWAY ROAD		KNOXVILLE KNOXVILLE	TN TN	HIST UST UST
37921	1000576536	TND003376001	VINYLEX CORPORATION	2636 BYINGTON SOLWAY ROAD		KNOXVILLE	TN	RCRAInfo-SQG
37921	1011839729		TOM'S FOODS - KNOXVILLE PLANT	2648 BYINGTON - SOLWAY ROAD		KNOXVILLE	TN	RMP

ZIP	EDR-ID	Facility ID	Name	Address	Map/Dir/Dist	City	State	Databases
37921 37921	S107860622 1000918327	TND079029567	TOM'S FOODS INC., KNOXVILLE PLANT KNOXVILLE MOLD TECH MCH SHOP	2648 BYINGTON SOLWAY ROAD BYINGTON SOLWAY ROAD	**	KNOXVILLE KNOXVILLE	TN TN	NPDES RCRA-NonGen
37921	1016242856	110007867166	KNOXVILLE MOLD TECH MCH SHOP	BYINGTON SOLWAY ROAD	**	KNOXVILLE	TN	FINDS
37921	U003610784	2-470430	LESSARD IND INC	2501 BYINGTON-BEAVER RIDGE ROAD		KNOXVILLE	TN	HIST UST
37921	S116232460			1216 CALLAWAY STREET 1227 CALLAWAY STREET		KNOXVILLE	TN	
37921 37921	S116232473 S101559048	47521	COSTER SHOP-SITE CONTAMINATION	3125 N CENTRAL STREET		KNOXVILLE KNOXVILLE	TN TN	NPDES, SHWS
37921	1000408392	TND030671085	NORFOLK SOUTHERN RAILWAY CO., COS	3125 NORTH CENTRAL STREET		KNOXVILLE	ŤŇ	RCRA-NonGen
37921	1000917081	110007860920	PATENT MOLDING CO., INC., DIV OF ROCI	2221 CENTURY STREET, PO BOX 43		KNOXVILLE	TN	RCRA-NonGen, FINDS
37921 37921	1016203808	110004994622	CITY OF KNOXVILLE-FLEET SERVICES DE	CITY GARAGE 1400 LORAINE ST 5604 CLIFFWOOD RD		KNOXVILLE KNOXVILLE	TN TN	FINDS
37921	1015553932 1015483737			417 CLIFTON RD		KNOXVILLE	TN	
37921	S116234011			417 CLIFTON ROAD		KNOXVILLE	TN	
37921	1015237226			1500 CLINE ST		KNOXVILLE	TN	
37921	U001908528	2-470608	SERVICE STATION MAINTENANCE, INC SERVICE STATION MAINT INC	1500 CLINE ST.		KNOXVILLE KNOXVILLE	TN TN	HIST UST LUST, UST
37921 37921	U004165260 1015598948		SERVICE STATION MAINT INC	1500 CLINE STREET 6804 CLINTON HWY		KNOXVILLE	TN	1031, 031
37921	1015602211			6931 CLINTON HWY		KNOXVILLE	TN	
37921	U003610841	2-470543	RAINBO BAKING CO	CLINTON HIGHWAY		KNOXVILLE	TN	HIST UST
37921 37921	U004165220		RAINBO BAKING CO	CLINTON HIGHWAY	**	KNOXVILLE KNOXVILLE	TN TN	UST
37921	U004184220 U004184211		BEARDSLEY MIDDLE MAYNARD ELEMENTARY	12011 COLLEGE ST. 737 COLLEGE ST.		KNOXVILLE	TN	HIST UST HIST UST
37921	S116232530		WINTER CELEVICITY III	1304 CONNECTICUT AVENUE		KNOXVILLE	TN	11101 001
37921	1012093310	110038805816	SOUTHERN RAILWAY	COSTER SHOP	**	KNOXVILLE	TN	FINDS
37921 37921	1000428177 1016242663	TND074888462 110007864980	PETROLEUM RECYCLING CORP PETROLEUM RECYCLING CORP	CROSS LANE RD CROSS LANE ROAD	**	KNOXVILLE KNOXVILLE	TN TN	CERCLIS-NFRAP, RCRA-NonGen FINDS
37921	U003611097	2-471165	MODERN SUPPLY CO	101 DALE AVENUE		KNOXVILLE	TN	HIST UST
37921	U004165530		MODERN SUPPLY CO	101 DALE AVENUE		KNOXVILLE	TN	UST
37921	U004165171	0.470404	MOUNTAIN MARKET	406 DALE AVENUE		KNOXVILLE	TN	UST
37921 37921	U003610802 1000917703	2-470464 110004974626	MOUNTAIN MARKET GREENBRIER INDUSTRIES INC	406 DALE AVENUE 512 DALE AVENUE		KNOXVILLE KNOXVILLE	TN TN	HIST UST RCRA-NonGen, FINDS
37921	1000917703	110004974020	ROHM & HAAS CO.	730 DALE AVENUE		KNOXVILLE	TN	TSCA
37921	1005931951		ROHM & HAAS TENNESSEE INC	730 DALE AVE		KNOXVILLE	TN	TSCA
37921	1005931962		ROHM & HAAS-TENNESSEE INC	730 DALE AVE		KNOXVILLE	TN	TSCA
37921 37921	1007089622 1011836158		ROHM AND HAAS COMPANY ROHM AND HAAS CHEMICALS LLC	730 DALE AVENUE 730 DALE AVENUE		KNOXVILLE KNOXVILLE	TN TN	TSCA RMP
37921	1011836164		ROHM AND HAAS COMPANY - KNOXVILLE	730 DALE AVENUE		KNOXVILLE	TN	RMP
37921	S107860054		ROHM AND HAAS CHEMICALS, LLC	730 DALE AVENUE		KNOXVILLE	TN	NPDES
37921 37921	2001571400 1015053409			730 DALE AVENUE 3933 DEERFIELD RD		KNOXVILLE KNOXVILLE	TN TN	ERNS
37921	1007995368	110020797501		1725 DELAWARE		KNOXVILLE	TN	FINDS
37921	U004184214		SAM EARLY CHILDHOOD CENTER	1725 DELAWARE AVE		KNOXVILLE	TN	HIST UST, LUST
37921	S116232835			1623 DORA STREET		KNOXVILLE	TN	
37921 37921	S116232852 U003610992	2-470935	RITE STOP FOOD MART #5	1642 DUNBAR STREET 441 DUTCH VALLEY RD.		KNOXVILLE KNOXVILLE	TN TN	HIST UST, LUST, UST
37921	2003708374	2 17 0000	THE GIGHT GGB WILLIAM	757 EBENEZER ROAD		KNOXVILLE	TN	ERNS
37921	1015084852			6505 ELLESMERE DR		KNOXVILLE	TN	
37921 37921	U004164999 U003610642	2-470178	ELM STREET GARAGE ELM STREET GARAGE	1025 ELM ST. 1025 ELM ST.		KNOXVILLE KNOXVILLE	TN TN	UST HIST UST
37921	U004165369	2-470170	SOUTH CENTRAL BELL AUTO OPERATION	1426 ELM ST.		KNOXVILLE	TN	UST
37921	U003610964	2-470824	SOUTH CENTRAL BELL AUTO OPERATION	1426 ELM ST.		KNOXVILLE	TN	HIST UST
37921	U004165337	0.470704	WELLS FARGO ARMORED SERV CORP LOOMIS, FARGO AND CO.	1516 ELM ST		KNOXVILLE KNOXVILLE	TN	LUST, UST HIST UST
37921 37921	U003610940 1012293442	2-470734 110040075076	CINGULAR WIRELESS LLC - KNOXVILLE N	1516 ELM ST. 940 ELM STREET		KNOXVILLE	TN TN	FINDS
37921	1000917873	110004975590	KNOXVILLE CONVLSNT NURSG HM*	809 EMERALD AVENUE NORTH WEST		KNOXVILLE	TN	RCRA-NonGen, FINDS
37921	S116232642		T.1.1/0 100/1/1 T.00001/070 IV/0	1432 EXETER AVENUE		KNOXVILLE	TN	
37921 37921	S101135062 U004165510	2-471131	TAMKO ASPHALT PRODUCTS INC TAMKO ASPHALT PRODUCTS INC	3123 FERGUSON ST 3123 FERGUSON ST		KNOXVILLE KNOXVILLE	TN TN	HIST_LUST CO LUST, UST
37921	U003611080	2-471131	TAMKO ASPHALT PRODUCTS INC	3123 FERGUSON ST.		KNOXVILLE	ŤŇ	HIST UST
37921	S116232553			1323 WEST FIFTH AVENUE		KNOXVILLE	TN	
37921	1015365193		DECAL DETROLEUM	2516 FILLMORE AVE		KNOXVILLE	TN TN	LUST, UST
37921 37921	U004165565 U003745295	2-471274	REGAL PETROLEUM REGAL PETROLEUM	2516 FILLMORE ST. 2516 FILLMORE ST.		KNOXVILLE KNOXVILLE	TN	HIST UST
37921	S111811934	2 17 127 1	SUB BASIN 15/ TEXAS AVENUE WATER, G	FROM BRAGG ST. TO BURNSIDE ST., ALC	**	KNOXVILLE	TN	NPDES
37921	S113245655		SUB BASIN 15/ TEXAS AVENUE WATER, G	FROM BRAGG ST. TO BURNSIDE ST., ALC	**	KNOXVILLE	TN	NPDES
37921 37921	U004184161 1015345146		G E KNOXVILLE SERVICE CENTER	3109 GOV. JOHN SEVIER HIGHWAY 2305 HATCHER DR		KNOXVILLE KNOXVILLE	TN TN	HIST UST
37921	U001315006	2-470981	W T WARREN DISTRIBUTING INC	2305 HATCHER DR 2305 HATCHER ROAD		KNOXVILLE	TN	HIST UST
37921	U004165437		W T WARREN DISTRIBUTING INC	2305 HATCHER ROAD		KNOXVILLE	TN	LUST, UST
37921 37921	U004164905 U003610559	2-470006	A G HEINS CO INC A G HEINS CO INC	116 HEINS ST. 116 HEINS ST.		KNOXVILLE KNOXVILLE	TN TN	UST HIST UST
31321	2003010339	2710000	A G HEING GO ING	HOHEINO OI.		MOAVILL	114	11101 001

ZIP	EDR-ID	Facility ID	Name	Address	Map/Dir/Dist	City	State	Databases
37921 37921	1004596529 S111825487	110010617323	HOLSTON GASES (FORMERLY MG INDUS STERICYCLE, INC.	1000 HEISKELL AVE 1000 HEISKELL AVE.		KNOXVILLE KNOXVILLE	TN TN	ICIS, FINDS NPDES
37921 37921	1015131950 U002016428	2-470347	DADU MART	1025 HEISKELL AVE 1025 HEISKELL AVENUE		KNOXVILLE KNOXVILLE	TN TN	HIST UST, LUST TRUST,
		2-470347						LUST, UST
37921 37921	U004165070 U002016453	2-470309	HEISKELL STREET AMOCO HEISKELL STREET AMOCO	1030 HEISKELL ST. 1030 HEISKELL ST.		KNOXVILLE KNOXVILLE	TN TN	LUST, UST HIST UST
37921 37921	S111812425 U003610592	2-470067	BURNETTE ASSOCIATES INC	HENEGAR ROAD AND ALICE SPRINGS LA 3200 HENSON	**	KNOXVILLE KNOXVILLE	TN TN	NPDES HIST UST
37921 37921	U004119307 1000803504	110006451151	INTERSTATE MECHANICAL CONTRACTOF BELLSOUTH TELECOMMUNICATIONS-812	3200 HENSON ROAD 3401 HENSON ROAD		KNOXVILLE KNOXVILLE	TN TN	UST RCRA-NonGen, FINDS
37921	S114525760	110000401101	FLORIDA ROCK & TANK LINES	3408 HENSON ROAD		KNOXVILLE	TN	NPDES
37921 37921	1009307724 1000915029	110004958065	UNIVERSAL CHEMICAL MANUFACTURERS F B F INCORPORATED	4009 HENSON RD 1201 HILTON RD		KNOXVILLE KNOXVILLE	TN TN	SSTS RCRA-NonGen, FINDS
37921 37921	1015181917 1015182379			1207 HILTON RD 1209 HILTON RD		KNOXVILLE KNOXVILLE	TN TN	
37921 37921	1015184065		1212 HILTON RD.	1212 HILTON RD 1212 HILTON RD.		KNOXVILLE KNOXVILLE	TN TN	HMIRS
37921	2011004230 2010106906		1212 HILTON ROAD	1212 HILTON ROAD		KNOXVILLE	TN	HMIRS
37921 37921	S107860586 2011010736		YRC, INC. 1212 HILTON ROAD	1212 HILTÓN RÓAD 1212 HILTON ROAD		KNOXVILLE KNOXVILLE	TN TN	NPDES HMIRS
37921 37921	U004165227 U003610847	2-470557	ROADWAY EXPRESS INC ROADWAY EXPRESS INC	1212 HILTON ROAD 1212 HILTON ROAD		KNOXVILLE KNOXVILLE	TN TN	UST HIST UST
37921	U003610867	2-470596	SCHUBERT LUMBER CO	1601 HOWARD CREEK ROAD	**	KNOXVILLE	TN	HIST UST
37921 37921	U004165251 U004165236		SCHUBERT LUMBER CO ROCK TENN CO	1601 HOWARD CREEK ROAD 1906 HOWARD CREEK ROAD	**	KNOXVILLE KNOXVILLE	TN TN	UST UST
37921 37921	U003610855 S108858714	2-470566 2470034	ROCK-TENN CO BP OIL INC	1906 HOWARD CREEK ROAD 1908 HOWARD CREEK ROAD	**	KNOXVILLE KNOXVILLE	TN TN	HIST UST LUST
37921 37921	U003611090 U004165523	2-471151	INDUSTRIAL SUPPLY INDUSTRIAL SUPPLY	1908 HOWARD CREEK ROAD 3020 EAST INDUSTRAL PKWY. 3020 EAST INDUSTRAL PKWY.	**	KNOXVILLE KNOXVILLE	TN TN	HIST UST UST
37921	1010350941	110030817105	UNITED DMS OF TENNESSEE LLC	3006 F INDUSTRIAL PKWY		KNOXVILLE	TN	FINDS
37921 37921	2014078813 1014927778	TNR000032185	UNITED DMS OF TENNESSEE, LLC	3006 INDUSTRIAL PARKWAY EAST 3006 INDUSTRIAL PARKWAY EAST		KNÖXVILLE KNOXVILLE	TN TN	ERNS RCRA-NonGen
37921 37921	1015750509 1004782344	TNR000012120 110004992697	MAGNA METALS FINISHING DIAGNOSTIC IMAGING INC.	3008 WEST INDUSTRIAL PARKWAY 3010 INDUSTRIAL PARKWAY		KNOXVILLE KNOXVILLE	TN TN	RCRA-NonGen RCRA-NonGen, FINDS
37921 37921	1000919108	110005000426 110004963237	MR HOT ROD BRENCO INCORPORATED	3012 INDUSTRIAL PARKWAY		KNOXVILLE KNOXVILLE	TN TN	RCRA-NonGen, FINDS RCRA-NonGen, FINDS
37921	1000915775 1015278244	110004903237	BREINGO INCORPORATED	6030 INDUSTRIAL HEIGHTS DRIVE 1801 JACKSON RD		KNOXVILLE	TN	
37921 37921	92277056 S107860774		TAMKO BUILDING PRODUCTS, INC.	2322 JOHNSTON ST 2506 JOHNSTON ST., N.W. 2506 JOHNSTON ST.,NW		KNOXVILLE KNOXVILLE	TN TN	ERNS NPDES
37921 37921	\$116735649 1000915810	TND030683924	TAMKÓ AŠPHALT PRODÚCTŠ, INC. TAMKO ROOFING PRODUCTS, INC.	2506 JOHNSTON STREET N.W.		KNOXVILLE KNOXVILLE	TN TN	RCRA-NonGen
37921 37921	1016131659 S116232611	110000766216	TAMKO ROOFING PRODUCTS INCORPOR	2506 JOHNSTON STREET NORTHWEST 1400 JOUROLMAN AVENUE		KNOXVILLE KNOXVILLE	TN TN	FINDS
37921	1004782219	110004988602	RANKIN SIGN CO. INC.	916 KATHERINE AVE		KNOXVILLE	TN	RCRA-NonGen, FINDS
37921 37921	U004165495 U001315021	2-471104	GOODFELLAS NO.2, INC GOODFELLAS NO.2, INC	2234 KEITH AVE 2234 KEITH AVENUE		KNOXVILLE KNOXVILLE	TN TN	LUST, UST HIST UST
37921 37921	S107460283 U002099783	2470491 2-470491	CENTRAL CONVENIENCE CENTRAL CONVENIENCE	2240 KEITH AVENUE 2240 KEITH AVENUE		KNOXVILLE KNOXVILLE	TN TN	LUST TRUST HIST UST, LUST, UST
37921 37921	S104780926 U001908124	2470491 2470351	GOODFELLAS MARKET #1 LONE STAR TEXACO	2241 KEITH AVENUE 10830 KINGSTON PIKE		KNOXVILLE KNOXVILLE	TN TN	LUST TRUST LUST TRUST
37921	U004165232	2470331	ROBERTSHAW	2318 KINGSTON PIKE		KNOXVILLE	TN	NPDES, LUST, UST
37921 37921	1015355154 1016134795	110004955763	CITGO PETROLEUM CORPORATION	2409 KNOTT RD 2409 KNOTT RD		KNÖXVILLE KNOXVILLE	TN TN	FINDS
37921 37921	92292410 1000236056	TND000609750	CITGO PETROLEUM CORP.	2409 KNOTT RD 2409 KNOTT ROAD		KNOXVILLE KNOXVILLE	TN TN	ERNS HIST UST, NPDES, RCRA-NonGen
37921	1000883073 1016131736	TND000743138	MARATHON PETROLEUM COMPANY LLC MARATHON PETROLEUM CO LLC KNOXV	2601 KNOTT ROAD 2601 KNOTT ROAD		KNOXVILLE KNOXVILLE	TN TN	RCRA-NonGen
37921 37921	1009599407	110001856938 110032884047	KNOXVILLE TERMINAL	2601 KNOTT ROAD		KNOXVILLE	TN	FINDS FINDS
37921 37921	2004744876 S107860318		KENAN TRANSPORT LLC	2711 KNOTT DR. 2711 KNOTT ROAD		KNOXVILLE KNOXVILLE	TN TN	ERNS NPDES
37921 37921	U003611048 U004165468	2-471056	COUNTRY WIDE TRUCK SERVICE COUNTRY WIDE TRUCK SERVICE	2711 KNOTT ROAD 2711 KNOTT ROAD		KNOXVILLE KNOXVILLE	TN TN	HIST ÚST ÚST
37921	S111824117		TDOT WIDENING SR-62 FROM WEST OF S	KNOX	**	KARNS KARNS	TN	NPDES NPDES
37921 37921	S111799032 S111799048		TDOT WIDENING SR-62 FROM WEST OF S TDOT WIDENING SR-62 FROM WEST OF S	KNOX KNOX	**	KARNS	TN TN	NPDES
37921 37921	S111825091 S111802209		TDOT WIDENING SR-62 FROM WEST OF S TDOT WIDENING SR-62 FROM WEST OF S	KNOX KNOX	**	KARNS KARNS	TN TN	NPDES NPDES
37921 37921	S113245640 1004782162	110008123761	TDOT WIDENING SR-62 FROM WEST OF S KNOXVILLE COLLEGE	KNÓX 901 KNOXVILLE COLLEGE DRIVE	**	KARNS KNOXVILLE	TN TN	NPDES RCRA-CESQG, FINDS
37921	S104780916	2470414	BERNARD STREET LOCATION	KNOXVILLE UTILITIES	**	KNOXVILLE	ŤŇ	LUST TRUST

ZIP	EDR-ID	Facility ID	Name	Address	Map/Dir/Dist	City	State	Databases
37921	S106706509	2470412	POWER OPERATIONS CENTER	KNOXVILLE UTILITIES 5123 LANDBROOK DR	**	KNOXVILLE KNOXVILLE	TN	LUST TRUST
37921 37921	1015070408 U004164980		DAVIS OIL AND SUPPLY CO.	1915 LESLIE ST.		KNOXVILLE	TN TN	UST
37921	U003610623	2-470139	DAVIS OIL AND SUPPLY CO.	1915 LESLIE ST.		KNOXVILLE	TN	HIST UST
37921	U002016441	2470570	COCA COLA FACILITY	2200 LESLIE AVENUE		KNOXVILLE	TN	LUST TRUST
37921	U004165238	0.470570	COCA COLA ENTERPRISES	2200 LESLIE AVENUE		KNOXVILLE	TN	LUST, UST
37921 37921	U003610856 S116232951	2-470570	COCA COLA ENTERPRISES	2200 LESLIE AVENUE 1801 LINLAND AVENUE	**	KNOXVILLE KNOXVILLE	TN TN	HIST UST
37921	1000803538	2-470097	CITY OF KNOXVILLE GARAGE	1400 LORAINE ST.		KNOXVILLE	TN	HIST UST, LUST, UST
37921	1000919162	110005000685	PITTSBURGH TESTING LABORATORY	1415 LORAINE AVENUE		KNOXVILLE	TN	RCRA-NonGen, FINDS
37921	1000922325	TND987780020	CITY OF KNOXVILLE GARAGE	1400 LORRAINE STREET		KNOXVILLE	TN	LUST TRUST, RCRA-NonGen
37921	1004782355	110004992893	FEDERAL EXPRESS CORPORATION	1701 LOUISVILLE DR		KNOXVILLE	TN	RCRA-CESQG, FINDS
37921 37921	1004598358 U003610689	110011848322 2-470259	LAW ENGINEERING FRITO LAY INC	1725 LOUISVILLE DR 1729 LOUISVILLE DRIVE		KNOXVILLE KNOXVILLE	TN TN	FINDS HIST UST
37921	U004165045	2 11 0200	FRITO LAY INC	1729 LOUISVILLE DRIVE		KNOXVILLE	TN	UST
37921	1000138577	TND021570445	GREENKOTE IPC, INC.	1737 LOUISVILLE DRIVE		KNOXVILLE	TN	RCRA-NonGen
37921	1016130573	110000373499	FIN-CLAIR CORP	1737 LOUISVILLE DRIVE		KNOXVILLE	TN	FINDS
37921 37921	U004184157 1015560862		FIN-CLAIR CORP	1737 LOUISVILLE DRIVE 5813 LUCERNE LN		KNOXVILLE KNOXVILLE	TN TN	HIST UST
37921	1015292398			1919 MARYLAND AVE		KNOXVILLE	ŤŇ	
37921	1004782766	110005006340	KNOX COUNTY SCHOOL	1928 MARYLAND AVENUE		KNOXVILLE	TN	RCRA-CESQG, FINDS
37921	S116232383	440004050407	NEON OFFICE COMPANY INC	1146 MASSACHUSETTS AVENUE 1007 MAY AVENUE		KNOXVILLE	TN	DODANI O FINDO
37921 37921	1000915038 S116233189	110004958127	NEON SERVICE COMPANY INC	1007 MAY AVENUE 2209 MCCLELLAN STREET		KNOXVILLE KNOXVILLE	TN TN	RCRA-NonGen, FINDS
37921	S116233190			2209 MCCLELLAN STREET 2209 MCCLELLANSTREET	**	KNOXVILLE	TN	
37921	94356434			MCGEE ST AND AUTHER BEHIND PROPEI	**	KNOXVILLE	TN	ERNS
37921	1015542937			5313 MCKAMEY RD		KNOXVILLE	TN	
37921	U003610793	2-470445	MCSPADDEN ST MARKET	1610 MCSPADDEN ST. 1610 MCSPADDEN ST.		KNOXVILLE KNOXVILLE	TN TN	HIST UST UST
37921 37921	U004165160 S101135002	2-470286	MCSPADDEN ST MARKET BP STATION SITE #24404	101 MERCHANTS DR		KNOXVILLE	TN	HIST LUST CO
37921	U002099691	2-470286	BP STATION SITE #24404	101 MERCHANTS RD.		KNOXVILLE	TN	HIST UST, LUST, UST
37921	1015065191			4720 MEREDITH RD		KNOXVILLE	TN	
37921	2010110732	440007444450	3700 MIDDLE BROOK PIKE	3700 MIDDLE BROOK PIKE		KNOXVILLE	TN	HMIRS
37921 37921	1011923808 1011863810	110037444450 TNR000026666	SABIC POLYMERSHAPES SABIC POLYMERSHAPES	4703 MIDDLE CREEK LANE 4703 MIDDLE CREEK LANE		KNOXVILLE KNOXVILLE	TN TN	FINDS RCRA-NonGen
37921	1008161012	110020518297	LUXOTTICA OPTICAL MANUFACTURING N	4716 MIDDLE CREEK LANE		KNOXVILLE	TN	FINDS
37921	1014401507	TNR000030429	LUXOTTICA OPTICAL MANUFACTURING, I	4716 MIDDLE CREEK LANE		KNOXVILLE	TN	RCRA-NonGen
37921	S111825386		LUXOTTICA OPTICAL MANUFACTURING	4716 MIDDLE CREEK LANE		KNOXVILLE	TN	NPDES
37921 37921	1008340133 1015007098	37921CLVSN47	LUXOTTICA OPTICAL MANUFACTURING N	4716 MIDDLE CREEK LN 1814 MIDDLEBROOK PIKE		KNOXVILLE KNOXVILLE	TN TN	TRIS
37921	U004165560		POWELL CONSTRUCTION CO	2601 MIDDLEBROOK PIKE		KNOXVILLE	TN	LUST, UST
37921	U003528747	2-471256	POWELL CONSTRUCTION CO	2601 MIDDLEBROOK PIKE		KNOXVILLE	TN	HIST UST
37921	1015031174			2657 MIDDLEBROOK PIKE		KNOXVILLE	TN	
37921 37921	1015376161			2657 MIDDLEBROOK PIKE 2740 MIDDLEBROOK PIKE		KNOXVILLE KNOXVILLE	TN TN	
37921	1015382342 1015392631			2902 MIDDLEBROOK PIKE		KNOXVILLE	TN	
37921	1015393795			2916 MIDDLEBROOK PIKE		KNOXVILLE	ŤŇ	
37921	1014401440	110043779373	QUALITY RX RETURNS LLC	2936 MIDDLEBROOK PIKE		KNOXVILLE	TN	RCRA-CESQG, FINDS
37921 37921	1015415634 S111810269		JOHNSON WHOLESALE FLOORING, INC.	3122 MIDDLEBROOK PIKE 3233 MIDDLEBROOK PIKE		KNOXVILLE KNOXVILLE	TN TN	NPDES
37921	1015043739		JOHNSON WHOLESALE I LOOKING, INC.	3257 MIDDLEBROOK PIKE		KNOXVILLE	TN	NFDLS
37921	S104780907	2470031	PEPSI BOTTLING GROUP	3501 MIDDLEBROOK PIKE		KNOXVILLE	TN	LUST TRUST, NPDES
37921	U003610602	2-470086	CHATTANOOGA BRICK TILE CO	3520 MIDDLEBROOK PIKE		KNOXVILLE	TN	HIST UST
37921 37921	U004164953		CHATTANOOGA BRICK TILE CO	3520 MIDDLEBROOK PIKE		KNOXVILLE Knoxville	TN TN	LUST, UST
37921	2014006246 2013014848		3700 MIDDLEBROOK PIKE 3700 MIDDLEBROOK PIKE	3700 MIDDLEBROOK PIKE 3700 MIDDLEBROOK PIKE		Knoxville	TN	HMIRS HMIRS
37921	2014002199		3700 MIDDLEBROOK PIKE	3700 MIDDLEBROOK PIKE		Knoxville	TN	HMIRS
37921	2010102718		3700 MIDDLEBROOK PIKE	3700 MIDDLEBROOK PIKE		KNOXVILLE	TN	HMIRS
37921 37921	2013008707 2011007175		3700 MIDDLEBROOK PIKE 3700 MIDDLEBROOK PIKE	3700 MIDDLEBROOK PIKE 3700 MIDDLEBROOK PIKE		Karns KNOXVILLE	TN TN	HMIRS HMIRS
37921	2014010867		3700 MIDDLEBROOK PIKE	3700 MIDDLEBROOK PIKE		KNOXVILLE	TN	HMIRS
37921	2010100784		3700 MIDDLEBROOK PIKE	3700 MIDDLEBROOK PIKE		KARNS	TN	HMIRS
37921	2011008418		3700 MIDDLEBROOK PIKE	3700 MIDDLEBROOK PIKE		KNOXVILLE	TN	HMIRS
37921	2009057435		3700 MIDDLEBROOK PIKE	3700 MIDDLEBROOK PIKE		KARNS	TN	HMIRS
37921 37921	2009056462 2014005819		3700 MIDDLEBROOK PIKE 3700 MIDDLEBROOK PIKE	3700 MIDDLEBROOK PIKE 3700 MIDDLEBROOK PIKE		KNOXVILLE Knoxville	TN TN	HMIRS HMIRS
37921	2013012286		3700 MIDDLEBROOK PIKE	3700 MIDDLEBROOK PIKE		Knoxville	TN	HMIRS
37921	2014008432		3700 MIDDLEBROOK PIKE	3700 MIDDLEBROOK PIKE		Knoxville	TN	HMIRS
37921	2011005051		3700 MIDDLEBROOK PIKE	3700 MIDDLEBROOK PIKE		KNOXVILLE	TN	HMIRS
37921 37921	2009047288 2014014304		3700 MIDDLEBROOK PIKE 3700 MIDDLEBROOK PIKE	3700 MIDDLEBROOK PIKE 3700 MIDDLEBROOK PIKE		KNOXVILLE Knoxville	TN TN	HMIRS HMIRS
5.021	201.001							

ZIP	EDR-ID	Facility ID	Name	Address	Map/Dir/Dist	City	State	Databases
37921 37921	2010011670 2010011571		3700 MIDDLEBROOK PIKE 3700 MIDDLEBROOK PIKE	3700 MIDDLEBROOK PIKE 3700 MIDDLEBROOK PIKE		KNOXVILLE KNOXVILLE	TN TN	HMIRS HMIRS
37921	2011011571		3700 MIDDLEBROOK PIKE	3700 MIDDLEBROOK PIKE 3700 MIDDLEBROOK PIKE		KNOXVILLE	TN	HMIRS
37921	2014008209		3700 MIDDLEBROOK PIKE	3700 MIDDLEBROOK PIKE		Knoxville	TN	HMIRS
37921	2011003882		3700 MIDDLEBROOK PIKE	3700 MIDDLEBROOK PIKE		KNOXVILLE	TN	HMIRS
37921	2013005950		3700 MIDDLEBROOK PIKE	3700 MIDDLEBROOK PIKE		Karns	TN	HMIRS
37921 37921	2009054502 2010105005		3700 MIDDLEBROOK PIKE 3700 MIDDLEBROOK PIKE	3700 MIDDLEBROOK PIKE 3700 MIDDLEBROOK PIKE		KNOXVILLE KNOXVILLE	TN TN	HMIRS HMIRS
37921	2013009294		3700 MIDDLEBROOK PIKE	3700 MIDDLEBROOK PIKE		Knoxville	TN	HMIRS
37921	2012107693		3700 MIDDLEBROOK PIKE	3700 MIDDLEBROOK PIKE		KNOXVILLE	TN	HMIRS
37921 37921	2009046334 2013004038		3700 MIDDLEBROOK PIKE 3700 MIDDLEBROOK PIKE	3700 MIDDLEBROOK PIKE 3700 MIDDLEBROOK PIKE		KARNS KNOXVILLE	TN TN	HMIRS HMIRS
37921	2011005751		3700 MIDDLEBROOK PIKE	3700 MIDDLEBROOK PIKE		KNOXVILLE	TN	HMIRS
37921	2010106650		3700 MIDDLEBROOK PIKE	3700 MIDDLEBROOK PIKE		KARNS	TN	HMIRS
37921	2014006421		3700 MIDDLEBROOK PIKE	3700 MIDDLEBROOK PIKE		Knoxville	TN	HMIRS
37921 37921	2013009098 2014009046		3700 MIDDLEBROOK PIKE 3700 MIDDLEBROOK PIKE	3700 MIDDLEBROOK PIKE 3700 MIDDLEBROOK PIKE		Knoxville Knoxville	TN TN	HMIRS HMIRS
37921	2010011809		3700 MIDDLEBROOK PIKE	3700 MIDDLEBROOK PIKE		KNOXVILLE	TN	HMIRS
37921	2010104744		3700 MIDDLEBROOK PIKE	3700 MIDDLEBROOK PIKE		KNOXVILLE	TN	HMIRS
37921 37921	2011001882 2010011446		3700 MIDDLEBROOK PIKE 3700 MIDDLEBROOK PIKE	3700 MIDDLEBROOK PIKE 3700 MIDDLEBROOK PIKE		KNOXVILLE KNOXVILLE	TN TN	HMIRS HMIRS
37921	2010011446		3700 MIDDLEBROOK PIKE	3700 MIDDLEBROOK PIKE		KNOXVILLE	TN	HMIRS
37921	2013012278		3700 MIDDLEBROOK PIKE	3700 MIDDLEBROOK PIKE		Knoxville	TN	HMIRS
37921	2009057426		3700 MIDDLEBROOK PIKE	3700 MIDDLEBROOK PIKE		KNOXVILLE	TN	HMIRS
37921 37921	2014006630 2010108158		3700 MIDDLEBROOK PIKE 3700 MIDDLEBROOK PIKE	3700 MIDDLEBROOK PIKE 3700 MIDDLEBROOK PIKE		Knoxville KNOXVILLE	TN TN	HMIRS HMIRS
37921	2009051433		3700 MIDDLEBROOK PIKE	3700 MIDDLEBROOK PIKE		KNOXVILLE	TN	HMIRS
37921	2009058055		3700 MIDDLEBROOK PIKE	3700 MIDDLEBROOK PIKE		KNOXVILLE	TN	HMIRS
37921	2010110030		3700 MIDDLEBROOK PK	3700 MIDDLEBROOK PK		KNOXVILLE	TN	HMIRS
37921 37921	2013000753 2013008277		3700 MIDDLEBROOK PK 3700 MIDDLEBROOK PK	3700 MIDDLEBROOK PK 3700 MIDDLEBROOK PK		Knoxville Knoxville	TN TN	HMIRS HMIRS
37921	2010106865		3700 MIDDLEBROOK PK	3700 MIDDLEBROOK PK		KNOXVILLE	ŤŇ	HMIRS
37921	2010105703		3700 MIDDLEBROOK PK	3700 MIDDLEBROOK PK		KNOXVILLE	TN	HMIRS
37921 37921	2014007411 U002099624	2-470123	3700 MIDDLEBROOK PK COOK'S PEST CONTROL	3700 MIDDLEBROOK PK 4308 MIDDLEBROOK PIKE		Knoxville KNOXVILLE	TN TN	HMIRS HIST UST
37921	U004164968	2-4/0123	COOK'S PEST CONTROL	4308 MIDDLEBROOK PIKE		KNOXVILLE	TN	LUST, UST
37921	S101135012	2-470412	KNOXVILLE UTILITIES BOARD	4505 MIDDLEBROOK PIK		KNOXVILLE	TN	HIST_LUST CO
37921	S105980668	2470412	KUB TRANSFORMER WAREHOUSE	4505 MIDDLEBROOK PIKE		KNOXVILLE	TN	LUST TRUST
37921	1000439421	110004982555	KNOXVILLE UTILITIES BOARD	4505 MIDDLEBROOK PIKE		KNOXVILLE	TN	HIST UST, PADS, RCRA-CESQG, FINDS, LUST, UST
37921	1016289010	110011523011	KNOXVILLE UTILITY BOARD	4507 MIDDLEBROOK PIKE		KNOXVILLE	TN	FINDS
37921	1006278283		KNOXVILLE UTILITY BOARD	4507 MIDDLEBROOK PIKE	**	KNOXVILLE	TN	FTTS
37921 37921	1016463317 2009925630		CUMMINS TERMINALS, INC.	4715 MIDDLEBROOK PIKE 4715 MIDDLEBROOK PIKE	**	KNOXVILLE KNOXVILLE	TN TN	ICIS ERNS
37921	2004741339			4715 MIDDLEBROOK PIKE		KNOXVILLE	TN	ERNS
37921	1016127958	110009490871	CUMMINS TERMINALS, INC.	4715 MIDDLEBROOK PIKE	**	KNOXVILLE	TN	FINDS
37921	1000918637	TND980313951	CUMMINS TERMINALS INC	4715 MIDDLEBROOK PIKE	**	KNOXVILLE	TN	RCRA-NonGen
37921 37921	2009915397 2008915397			4715 MIDDLEBROOK PIKE 4715 MIDDLEBROOK PIKE	**	KNOXVILLE KNOXVILLE	TN TN	ERNS ERNS
37921	1015738056		CUMMINS TERMINAL	4715 MIDDLEBROOK PK	**	KNOXVILLE	ŤŇ	LINIO
37921	1016046945	110045666702	KNOXVILLE TERMINAL	4715 N. MIDDLEBROOK PIKE		KNOXVILLE	TN	FINDS
37921 37921	U002291405 1009322156	2-470966 110024412134	WEIGEL'S #43 MEGELLAN TERMINALS HOLDINGS LP	4750 MIDDLEBROOK PIKE 4801 MIDDLEBROOK PIKE	**	KNOXVILLE KNOXVILLE	TN TN	HIST UST, UST FINDS
37921	U004165282	110024412134	SOUTHERN FACILITIES INC	4801 MIDDLEBROOK PIKE	**	KNOXVILLE	TN	UST
37921	2009915454			4801 MIDDLEBROOK PIKE	**	KNOXVILLE	TN	ERNS
37921	S107860516	0.470005	MAGELLAN TERMINALS HOLDINGS, LP-KI	4801 MIDDLEBROOK PIKE	**	KNOXVILLE	TN	NPDES
37921 37921	U003186390 2008915454	2-470635	SOUTHERN FACILITIES INC	4801 MIDDLEBROOK PIKE 4801 MIDDLEBROOK PIKE	**	KNOXVILLE KNOXVILLE	TN TN	HIST UST ERNS
37921	1015514197			4801 N MIDDLEBROOK PIKE		KNOXVILLE	ŤŇ	LINIO
37921	1000408404	TND000616631	MAGELLAN TERMINALS HOLDINGS, L.P., I	4801 NORTH MIDDLEBROOK PIKE		KNOXVILLE	TN	RCRAInfo-SQG
37921 37921	2004714812 1015523287			4901 MIDDLEBROOK PIKE 5001 MIDDLEBROOK PIKE	**	KNOXVILLE KNOXVILLE	TN TN	ERNS
37921	1013323267	2-470612	SHELL OIL COMPANY	5001 MIDDLEBROOK PIKE		KNOXVILLE	TN	HIST LUST CO
37921	1016133809	110007845396	MOTIVA ENTERPRISES KNOXVILLE TERM	5001 MIDDLEBROOK PIKE	**	KNOXVILLE	TN	FINDS
37921	2010938463		MOTIVA ENTERDRICES VAIOVAULE TESA	5001 MIDDLEBROOK PIKE	**	KNOXVILLE	TN	ERNS
37921 37921	U004165264 2009915387		MOTIVA ENTERPRISES KNOXVILLE TERM	5001 MIDDLEBROOK PIKE 5001 MIDDLEBROOK PIKE	**	KNOXVILLE KNOXVILLE	TN TN	NPDES, LUST, UST ERNS
37921	U003610876	2-470612	SHELL OIL CO	5001 MIDDLEBROOK PIKE		KNOXVILLE	TN	HIST UST
37921	2011991078			5001 MIDDLEBROOK PIKE	**	KNOXVILLE	TN	ERNS
37921 37921	2008915387	TND000604413	MOTIVA ENTERPRISES LLC	5001 MIDDLEBROOK PIKE 5001 MIDDLEBROOK PK NW	**	KNOXVILLE	TN TN	ERNS RCRA-CESQG
3/921	1000883052	111111111111111111111111111111111111111	WIGHTAN ENTERFRISES LLC	JUU I WIIDDLEDROON PK NW		KNOXVILLE	IIN	NONA-CEOUG

ZIP	EDR-ID	Facility ID	Name	Address	Map/Dir/Dist	City	State	Databases
37921	1015523320			5001 N MIDDLEBROOK PIKE	**	KNOXVILLE	ŢŅ	ENIDO
37921 37921	1016130575	110000373523	EXXONMOBIL CORP KNOXVILLE TERMIN/ KINDER MORGAN SOUTHEAST TERMINAL	5009 MIDDLEBROOK PIKE 5009 MIDDLEBROOK PIKE	**	KNOXVILLE KNOXVILLE	TN TN	FINDS RMP
37921	1011829152 1016172295		KINDER MORGAN SOUTHEAST TERMINAL	5009 MIDDLEBROOK PIKE	**	KNOXVILLE	TN	RMP
37921	1000337951	TND063192249	KINDER MORGAN SOUTHEAST TERMINAL KINDER MORGAN SOUTHEAST TERMINAL	5009 MIDDLEBROOK PIKE		KNOXVILLE	TN	RCRAInfo-SQG
37921	U001314774	2-470856	KINDER MORGAN SOUTHEAST TERMINAL	5009 MIDDLEBROOK PIKE		KNOXVILLE	TN	HIST UST, LUST, UST
37921	S107460358	2470856	KINDER MORGAN SOUTHEAST TERMINAL	5009 MIDDLEBROOK PIKE	**	KNOXVILLE	TN	NPDES, LUST
37921 37921	1011829151 1015523673		KINDER MORGAN SOUTHEAST TERMINAL	5009 MIDDLEBROOK PIKE 5009 N MIDDLEBROOK PIKE	**	KNOXVILLE KNOXVILLE	TN TN	RMP
37921	1007081581	110015587649	COLONIAL PIPELINE COMPANY, KNOXVIL	5033 MIDDLEBROOK PIKE		KNOXVILLE	TN	FINDS
37921	1006931497	TNR000016667	COLONIAL PIPELINE COMPANY, KNOXVIL	5033 MIDDLEBROOK PIKE		KNOXVILLE	TN	RCRA-NonGen
37921	1000883067	TND000733444	CHEVRON USA, INC KNOXVILLE TER	5100 MIDDLEBROOK PIKE		KNOXVILLE	TN	RCRA-NonGen
37921 37921	1016127748 S107859197	110009446082	CUMMINS TERMINAL INC. CUMMINS TERMINALS, INC. (CTI)	5100 MIDDLEBROOK PIKE 5100 MIDDLEBROOK PIKE		KNOXVILLE KNOXVILLE	TN TN	FINDS NPDES
37921	1015531156		COMMINS TERMINALS, INC. (CTI)	5100 MIDDLEBROOK PIKE 5101 MIDDLEBROOK PIKE	**	KNOXVILLE	TN	NEDES
37921	1016127951	110009447768	MAGELLAN MIDSTREAM PARTNERS - KNO	5101 MIDDLEBROOK PIKE	**	KNOXVILLE	TN	FINDS
37921	2014092199			5101 MIDDLEBROOK PIKE	**	KNOXSVILLE	TN	ERNS
37921	U003610571	2-470025	AMOCO OIL CO	5101 MIDDLEBROOK PIKE NORTHWEST		KNOXVILLE	TN	HIST UST
37921 37921	U004164916 1015738051		AMOCO OIL CO MAGELLAN TERMINAL HOLDINGS LP KNC	5101 MIDDLEBROOK PIKE NORTHWEST 5101 MIDDLEBROOK PK	**	KNOXVILLE KNOXVILLE	TN TN	UST
37921	1015531185		WAGELEAN TERMINAL HOLDINGS EF RINC	5101 N MIDDLEBROOK PIKE		KNOXVILLE	TN	
37921	1016046964	110045710012	KNOXVILLE, TN	5201 NORTH MIDDLEBROOK		KNOXVILLE	TN	FINDS
37921	U004165231		ENTERPRISE WASTE OIL CO. INC./PENN	5201 NORTH MIDDLEBROOK PIKE		KNOXVILLE	TN	NPDES, LUST, UST
37921	1001483759 2009053345	110004994677	ENTERPRISE WASTE OIL CO.	5201 NORTH MIDDLEBROOK PIKE		KNOXVILLE	TN	RCRA-NonGen, FINDS
37921 37921	2009053345		5204 N. MIDDLEBROOK PIKE 5204 N. MIDDLEBROOK PIKE	5204 N. MIDDLEBROOK PIKE 5204 N. MIDDLEBROOK PIKE		KNOXVILLE KNOXVILLE	TN TN	HMIRS HMIRS
37921	2010108131		5204 N. MIDDLEBROOK PK	5204 N. MIDDLEBROOK PK		KNOXVILLE	TN	HMIRS
37921	2011004281		5204 NORTH MIDDLEBROOK PIKE	5204 NORTH MIDDLEBROOK PIKE		KNOXVILLE	TN	HMIRS
37921	U003611058	2-471078	CONW AY SOUTHERN EXPRESS	5204 NORTH MIDDLEBROOK PIKE		KNOXVILLE	TN	HIST UST
37921 37921	U004165482 1000883265	110004968599	CONW AY SOUTHERN EXPRESS PENN TANK LINES INC	5204 NORTH MIDDLEBROOK PIKE 5207 MIDDLEBROOK PIKE		KNOXVILLE KNOXVILLE	TN TN	LUST, UST RCRA-NonGen, FINDS
37921	S106706473	2470242	FLEET TRANSPORT	5207 MIDDLEBROOK PIKE		KNOXVILLE	TN	LUST TRUST
37921	U003610593	2-470069	C K SUPPLY	5210 MIDDLEBROOK PIKE		KNOXVILLE	TN	HIST UST
37921	U004164942	0.470704	C K SUPPLY	5210 MIDDLEBROOK PIKE		KNOXVILLE	TN	UST
37921	U002099900	2-470761	PILOT #106	5216 MIDDLEBROOK PIKE		KNOXVILLE	TN	HIST UST, LUST TRUST, LUST, UST
37921	1015538269			5216 N MIDDLEBROOK PIKE		KNOXVILLE	TN	2001, 001
37921	U002016430	2-470762	AZTEX BULK PLANT	5222 MIDDLEBROOK PIKE		KNOXVILLE	TN	HIST UST, LUST TRUST
37921	U004165354	0.470000	AZTEX BULK PLANT	5222 MIDDLEBROOK PK	**	KNOXVILLE	TN	LUST, UST
37921 37921	U003106986 U004165382	2-470900	SERVICE PUMP, INC. SERVICE PUMP, INC.	5225 SOUTH MIDDLEBROOK PIKE 5225 SOUTH MIDDLEBROOK PIKE		KNOXVILLE KNOXVILLE	TN TN	HIST UST UST
37921	S111812000		GOODWILL INDUSTRIES-KNOXVILLE, INC.	5228 MIDDLEBROOK PIKE	**	KNOXVILLE	TN	NPDES
37921	2009049805		5240 N MIDDI EBROOK PIKE	5240 N MIDDLEBROOK PIKE		KNOXVILLE	TN	HMIRS
37921	S117372311	440004000440	ABF TERMINAL #248	5240 NORTH MIDDLEBROOK PIKE		KNOXVILLE	TN	NPDES
37921 37921	1000256851 1015542405	110004989442	VIKING EQUIPMENT CO	5300 MIDDLEBROOK PIKE 5303 N MIDDLEBROOK PIKE		KNOXVILLE KNOXVILLE	TN TN	RCRA-NonGen, FINDS
37921	U003544348	2-471183	PUBLIX OIL TERMINAL	5404 MIDDLEBROOK PIKE		KNOXVILLE	TN	HIST UST
37921	U004165539		PUBLIX OIL TERMINAL	5404 MIDDLEBROOK PK		KNOXVILLE	TN	LUST, UST
37921	U002099878	2470712	UNIVERSAL TIRE INC	5407 MIDDLEBROOK PIKE		KNOXVILLE	TN	LUST TRUST, NPDES, LUST
37921 37921	U003610929 U004165324	2-470712	UNIVERSAL TIRE INC UNIVERSAL TIRE INC	5407 MIDDLEBROOK PIKE NORTHWEST 5407 MIDDLEBROOK PIKE NORTHWEST		KNOXVILLE KNOXVILLE	TN TN	HIST UST UST
37921	1015546537		ONIVERSAL TIKE INC	5407 N MIDDLEBROOK PIKE		KNOXVILLE	TN	001
37921	U001314989	2-470858	FASTOP 214	5501 MIDDLEBROOK PIKE		KNOXVILLE	TN	HIST UST, LUST TRUST,
07004	11000040000	0.470400	D AND V DISTRIBUTING CO	FCOO MIDDLEDDOOK DIKE		KNOWALLE	TNI	LUST, UST
37921 37921	U003610620 U004164976	2-470133	D AND V DISTRIBUTING CO D AND V DISTRIBUTING CO	5608 MIDDLEBROOK PIKE 5608 MIDDLEBROOK PIKE		KNOXVILLE KNOXVILLE	TN TN	HIST UST LUST, UST
37921	U002099629	2470133	D & V DISTRIBUTING	5608 MIDDLEBROOK PIKE		KNOXVILLE	TN	LUST TRUST
37921	1015554239			5610 MIDDLEBROOK PIKE		KNOXVILLE	TN	
37921	U003610981	2-470908	RODDY COCA-COLA BOTTLING CO.	5723 MIDDLEBROOK PIKE		KNOXVILLE	TN	HIST UST
37921	U004165388	2-470551	RODDY COCA COLA BOTTLING CO.	5723 MIDDLEBROOK PIKE 5901 MIDDLEBROOK PIKE		KNOXVILLE	TN	UST HIST UST
37921 37921	U002099812 U004165223	2 -4 10001	RENTAL UNIFORM CO INC RENTAL UNIFORM CO INC	5901 MIDDLEBROOK PIKE 5901 MIDDLEBROOK PIKE		KNOXVILLE KNOXVILLE	TN TN	LUST, UST
37921	U003610814	2-470485	O'NEAL STEEL INC	5910 MIDDLEBROOK PIKE		KNOXVILLE	TN	HIST UST
37921	U004165185	0.470700	O'NEAL STEEL INC	5910 MIDDLEBROOK PIKE		KNOXVILLE	TN	UST
37921 37921	\$107460352	2470798	WEIGEL'S# 16	7323 MIDDLEBROOK PIKE 1601 MIDPARK RD		KNOXVILLE KNOXVILLE	TN TN	LUST
37921	1015252835 1001233720	TNR000005033	ARC AUTOMOTIVE INC.	1601 MIDPARK RD 1601 B MIDPARK ROAD		KNOXVILLE	TN	RCRA-CESQG
37921	1016203864	110005005528	ARC AUTOMOTIVE INC.	1601 B MIDPARK ROAD		KNOXVILLE	TN	FINDS
37921	1000248816		KEY SAFETY SYSTEMS	1601 MIDPARK DRIVE		KNOXVILLE	TN	
37921 37921	U004164924 U003610578	2-470038	SAFTY RESTRAINTS DIV SAFTY RESTRAINTS DIV	1601 MIDPARK LANE 1601 MIDPARK LANE		KNOXVILLE KNOXVILLE	TN TN	UST HIST UST, INST CONTROL,
31321	0000010076	2-410030	OALLI NEGINAINIO DIV	TOUT WILD FAIRN LAINL		MINOAVILLL	IIN	THOT GOT, INGT CONTINUE,

ZIP	EDR-ID	Facility ID	Name	Address	Map/Dir/Dist	City	State	Databases
37921 37921 37921 37921 37921 37921 37921 37921 37921 37921 37921 37921 37921 37921	1015736581 1016130574 1010351128 1014473407 1014836882 S115813352 1015270539 1004782729 1000883425 S111812400 U004184205 S116232344 1015183750 S116232545 U003528746	TND071522940 110000373505 110030916748 TNR000031146 110043587525 110005005519 TND980845051	ALLIED CHEMICAL CORP APD BREED TECHNOLOGIES INCORPORATED ARC AUTOMOTIVE, INC. GLAXOSMITHKLINE, KNOXVILLE DISTRIBI GLAXOSMITHKLINE, KNOXVILLE DISTRIBI GLAXOSMITHKLINE/KENCO ATLANTIC RESEARCH CORPORATION AMERICAN SCREEN ART MILLERTOWN COMMERCIAL CENTER WEST VIEW WEST HAVEN AUTO PARTS	1601 MIDPARK LN 1601 MIDPARK RD. 1601 MIDPARK ROAD, SUITE 100 1704 MIDPARK ROAD 1704 MIDPARK ROAD 1704 MIDPARK ROAD 1729 MIDPARK ROAD 1729 MIDPARK ROAD 1729 MIDPARK ROAD 1801 MIDPARK ROAD 1801 MIDPARK ROAD MILLERTOWN PIKE-1/2 MILE EAST OF I-6- 1714 MINGLE AVENUE 1112 MINNESOTA AVENUE 1316 MINNESOTA AVENUE 13608 MONTGOMERY AVENUE	**	KNOXVILLE	TN T	NPDES CERCLIS-NFRAP, RCRA-CESQG FINDS FINDS RCRAInfo-LQG FINDS NPDES RCRA-NonGen, FINDS RCRA-NonGen NPDES HIST UST
37921 37921	1015542174 1000922303	110008125484	PENSKE TRUCK LEASING CO L.P.	5300 MONTWOOD DR 1530 W MORRIS BLVD		KNOXVILLE MORRISTOWN	TN TN	LUST TRUST, RCRA-NonGen,
37921 37921	1000922303 \$116232475 \$116232622 U002099742 \$101135008 1005678427 \$1017360626 U004165127 U003610761 \$111806522 1011907208 \$116232152 1015159759 U003610660 U004165016 1015207703 U003610660 U004165502 \$111811774 2014014554 U003202667 1000918363 U003610680 U004165025 U003610680 U004165025 U003610883 U001314983 U001314983 1015590880 1015591009 U004165453 U003610885 \$111792773 2001568750 U004164983 U003160268 1016203885 \$111825237 1012188460 1004782968	110008125484 2470392 2-470392 110002371683 2-470392 110037246450 2-470222 2-471113 2-471245 110004978481 2-470231 2-470623 2-470777 2-471034 2-47118 110004978310 2-470147 110005008464 TNR000010108	KNOX PORCELAIN PRODUCTS PORCELAIN PRODUCTS CO TOWE IRON WORKS GERDAU AMERISTEEL KNOX PORCELAIN CORP PORCELAIN PRODUCTS CO GERDAU AMERISTEEL ROGERS PETROLEUM FIRE STATION #7 FIRE STATION #7 FIRE STATION 7 KUB WASTE WATER PLANT KUB WASTE WATER PLANT RIDGEDALE BAPTIST CHURCH 5204 NORTHHWEST PARK DRIVE AZTEX 109 RAINES CONVALESCENT HOME WEST HAVEN SHELL WEST HAVEN SHELL FIRE STATION #17 WEIGEL'S #12 FORMERLY GAS PLUS OF KNOXVILLE FORMERLY GAS PLUS OF KNOXVILLE FORMERLY GAS PLUS OF KNOXVILLE PILOT OIL #201 BEARS DELI MART BEARS DELI MART WEIGEL'S #45 NORTHWEST GENERAL HOSPITAL KUB - NW OF WALKER SPRINGS RD. AND E Z SERVE #7006 FLOWERS BAKING INTERSTATE BRANDS CORP - MERITA BA FLOWERS BAKING COMPANY OF KNOXVI FLOWERS BAKING INTERSTATE BRANDS CORP - MERITA BA FLOWERS BAKING COMPANY OF KNOXVI FLOWERS BAKING	1530 W MORRIS BLVD 1227 MOSES AVENUE 1409 MOSES AVENUE 2706 MYANDERESE 2706 MYNDERS AVE 2511 MYNDERS AVE 2511 MYNDERSE AVENUE 2706 MYNDERSE AVENUE 2706 MYNDERSE ST 2707 MYNDERSE AVENUE MYNDRESSE AVENUE 1005 NEW YORK AVENUE 1119 NEW YORK AVENUE 1119 NEW YORK AVENUE 1216 NEW YORK AVENUE 1216 NEW YORK AVENUE 1322 NEW YORK AVENUE 1322 NEW YORK AVE 2015 NEYLAND DRIVE 2015 NEYLAND DRIVE 2015 NEYLAND DRIVE 3812 NICKLE ROAD 5204 NORTHHWEST PARK DRIVE 1014 OAK AVENUE 3812 OAK RIDGE HIGHWAY 4804 OAK RIDGE HIGHWAY 4804 OAK RIDGE HIGHWAY 4804 OAK RIDGE HIGHWAY 5710 OAK RIDGE HIGHWAY	** ** ** ** **	MORRISTOWN KNOXVILLE		LUST TRUST HIST_LUST CO FINDS NPDES LUST, UST HIST UST HIST UST HIST UST UST HIST UST UST HIST UST UST HIST UST, LUST, UST RCRA-NonGen, FINDS HIST UST LUST, UST LUST, UST LUST, UST UST HIST UST LUST, UST UST HIST UST LUST, UST UST HIST UST LUST HIST UST LUST HIST UST RCRA-NonGen, FINDS NPDES ERNS LUST, UST HIST UST H
37921 37921 37921 37921	S111825397 U003610990 U004165399 1004782696	2-470931 TNR000003962	IBC - MERITA BAKERY R AND M CLIMATE CONTROL, INC. R AND M CLIMATE CONTROL, INC. YELLOW FREIGHT SYSTEM INC.	3100 NW PARK DRIVE 3111 NORTHWEST PARK DRIVE 3111 NORTHWEST PARK DRIVE 3116 NORTHWEST PARK DRIVE		KNOXVILLE KNOXVILLE KNOXVILLE KNOXVILLE	TN TN TN TN	NPDES HIST UST UST RCRA-NonGen, LUST
37921 37921 37921 37921 37921	\$107861198 1014836813 1000835898 1016203819 2013014883	110043582977 TND987788726 110004997317	YELLOW FREIGHT SYSTEM-KNOXVILLE YELLOW FREIGHT SYSTEM INC. SIGNAL PRINTING INK CORP SIGNAL PRINTING INK CORP 3244 NORTHWEST PARK DRIVE	3116 NORTHWEST PARK DRIVE 3116 NORTHWEST PARK DRIVE 3121 NW PARK DR. 3121 NW PARK DR. 3244 NORTHWEST PARK DRIVE		KNOXVILLE KNOXVILLE KNOXVILLE KNOXVILLE KNOXVILLE	TN TN TN TN TN	NPDES FINDS RCRA-NonGen FINDS HMIRS

ZIP	EDR-ID	Facility ID	Name	Address	Map/Dir/Dist	City	State	Databases
37921 37921	S111807383 1000917117	TND063192025	ESTES EXPRESS LINES KARNS ANIMAL CLINIC	3244 NW PARK DR. PAUL E. LUTH 8136264099	**	KNOXVILLE KNOXVILLE	TN TN	NPDES RCRA-NonGen
37921	S116233395	1140000102020	TO ILLIA TITUITALE GENTIO	2612 PIEDMONT AVENUE		KNOXVILLE	TN	Noto Noticell
37921	S116233396	TNDOOOOAOOO	LLO ENEDOVOVOTEMO INO. ENVIDONIM	2612 PIEDMONT STREET		KNOXVILLE	TN	DODA N. O
37921 37921	1007116480 1007214126	TNR000012930 110016711682	U.S. ENERGY SYSTEMS INC., ENVIRONME U.S. ENERGY SYSTEMS INC., ENVIRONME	3100 PLEASANT RIDGE ROAD 3100 PLEASANT RIDGE ROAD		KNOXVILLE KNOXVILLE	TN TN	RCRA-NonGen FINDS
37921	U002099794	2-470516	PLEASANT RIDGE 66 SERV	3110 PLEASANT RIDGE ROAD		KNOXVILLE	TN	HIST UST
37921	U004165206		PLEASANT RIDGE 66 SERV	3110 PLEASANT RIDGE ROAD		KNOXVILLE	TN	LUST, UST
37921 37921	U004165509 U003611079	2-471130	WAREHOUSE VACANT WAREHOUSE VACANT COMMERCIAL HYDRAULICS INC	3500 PLEASANT RIDGE ROAD 3500 PLEASANT RIDGE ROAD 3527 PLEASANT RIDGE RD		KNOXVILLE KNOXVILLE	TN TN	UST HIST UST
37921	1000298018	110004985810	COMMERCIAL HYDRAULICS INC	3527 PLEASANT RIDGE RD		KNOXVILLE	TN	RCRA-NonGen, FINDS
37921	U003611110	2-471189	REDEMPTION CHRISTIAN CENTER	3550 PLEASANT RIDGE ROAD 3550 PLEASANT RIDGE ROAD 3600 PLEASANT RIDGE RD		KNOXVILLE	TN	HIST UST
37921 37921	U004184237 U002099731	2470368	REDEMPTION CHRISTIAN CENTER KAY'S ICE CREAM OF KNOXVILLE INC	3600 PLEASANT RIDGE ROAD		KNOXVILLE KNOXVILLE	TN TN	UST VCP, INST CONTROL, LUST
37921	1008216668	110022416928	PROCESSED FOODS CORP.	3600 PLEASANT RIDGE RD. 3600 PLEASANT RIDGE ROAD 3600 PLEASANT RIDGE ROAD		KNOXVILLE	TN	FINDS
37921 37921	S107860783 1014475038		PROCESSED FOODS CORPORATION PROCESSED FOOD CORPORATION (CUS	3600 PLEASANT RIDGE ROAD		KNOXVILLE KNOXVILLE	TN TN	NPDES RMP
37921	1015449462		FROCESSED FOOD CORFORATION (COS	3614 PLEASANT RIDGE RD		KNOXVILLE	TN	KWIF
37921	S104780871	2470116	CONSOLIDATED FREIGHTWAYS-KNO	3614 PLEASANT RIDGE ROAD		KNOXVILLE	TN	LUST TRUST, NPDES, LUST
37921 37921	U004165243 1004781814	110004958109	ROLLINS LEASING CORP ROLLINS LEASIN CORP BR#310-A	3621 PLEASANT RIDGE RD		KNÓXVILLE KNOXVILLE	TN TN	LUST, UST RCRA-NonGen, FINDS
37921	U003031872	2-470802	WEIGEL'S # 22	3621 PLEASANT RIDGE ROAD 3900 PLEASANT RIDGE ROAD		KNOXVILLE	TN	HIST UST, UST
37921	U003610988	2-470927	NORTHWEST MARKET	5401 PLEASANT RIDGE ROAD		KNOXVILLE	TN	HIST UST
37921 37921	U004165395 1006814169	37921SFTYK66	NORTHWEST MARKET	5401 PLEASANT RIDGE ROAD 6617 PLEASANT RIDGE RD		KNOXVILLE KNOXVILLE	TN TN	LUST, UST TRIS
37921	S107860920	3/92/35/11/00	SAFETY-KLEEN SYSTEMS (308001) SAFETY-KLEEN SYSTEMS, INC.	6617 PLEASANT RIDGE ROAD		KNOXVILLE	TN	NPDES, SPILLS
37921	1016131633	110000702080	SAFETY-KLEEN SYSTEMS (308001)	6617 PLEASANT RIDGE ROAD		KNOXVILLE	TN	FINDS
37921 37921	U003610894 U004165287	2-470643	STERLING WINDOW SYSTEMS INC STERLING WINDOW SYSTEMS INC	6705 PLEASANT RIDGE ROAD 6705 PLEASANT RIDGE ROAD		KNOXVILLE KNOXVILLE	TN TN	HIST UST LUST, UST
37921	1015596502		STEREING WINDOW STOTEMS INC	6709 PLEASANT RIDGE RD		KNOXVILLE	TN	2001, 001
37921	1005522432	110001865704	EAST TENNESSEE TEXTILE PROCESSOR	6711 PLEASANT RIDGE RD		KNOXVILLE	TN	FINDS
37921 37921	1000883628 1015599335	110004986560	SPORTS BELLE INC	6723 PLEASANT RIDGE RD 6816 PLEASANT RIDGE RD		KNOXVILLE KNOXVILLE	TN TN	RCRA-NonGen, FINDS
37921	U004184248		COMMERCIAL HYDRAULICS	3527 PLESANT RIDGE	**	KNOXVILLE	TN	HIST UST
37921	U004165108	0.470000	KAY'S ICE CREAM OF KNOXVILLE INC	3527 PLESANT RIDGE 3600 PLESANT RIDGE ROAD		KNOXVILLE	TN	UST
37921 37921	U003610744 S111806077	2-470368	KAY'S ICE CREAM OF KNOXVILLE INC W J SAVAGE COMPANY	3600 PLESANT RIDGE ROAD 1225 PROCTOR STREET		KNOXVILLE KNOXVILLE	TN TN	HIST UST NPDES
37921	1000919058	110005000202	MARSHALLS INCORPORATED	1318 PROCTOR ST		KNOXVILLE	TN	RCRA-NonGen, FINDS
37921	S107860506	110001002701	KNOXVILLE RECYCLED FIBER CO ROCK	1323 PROCTOR ST.		KNOXVILLE	TN	NPDES
37921 37921	1004782345 1015252372	110004992704	JOHN B. LONG CO.	1504 PROCTOR STREET 1600 PROCTOR ST		KNOXVILLE KNOXVILLE	TN TN	RCRA-NonGen, FINDS
37921	1012235562 1016352633		KNOXVILLE RECYCLED FIBERS (ZONE 2)	PROCTOR STREET	**	KNOXVILLE	TN	US BROWNFIELDS
37921 37921	1016352633 1000914858	110039555601 TND003374600	KNOXVILLE RECYCLED FIBERS (ZONE 2) MYERS-WHALEY COMPANY, INC.	PROCTOR STREET PROCTOR STREET @ CENTURY	**	KNOXVILLE KNOXVILLE	TN TN	FINDS RCRA-NonGen
37921	1016241248	110007847143	MYERS-WHALEY COMPANY, INC.	PROCTOR STREET @ CENTURY		KNOXVILLE	TN	FINDS
37921	2012107227		3700 Middlebrook Pike	3700 Middlebrook Pike		Knoxville	TN	HMIRS
37921 37921	2012104711 1017375146	110061078391	3700 Middlebrook Pike TENNESSEE METALS COMPANY	3700 Middlebrook Pike 305 WEST QUINCY STREET	**	KARNS KNOXVILLE	TN TN	HMIRS FINDS
37921	1016942611	110001070001	TENNESSEE METALS COMPANY	305 WEST QUINCY STREET	**	KNOXVILLE	TN	TINDO
37921	S116233481	TND007704004	KNOV METALO CORRODATION	2810 RAMONA AVENUE		KNOXVILLE	TN	OFFICIAL NEDAD
37921 37921	1003869489 1004782897	TND987781234 110005008017	KNOX METALS CORPORATION BRADEN'S WHOLESALE FURNITURE CO I	110 RAMSEY STREET 115 RAMSEY STREET		KNOXVILLE KNOXVILLE	TN TN	CERCLIS-NFRAP RCRA-NonGen, FINDS
37921	U004165135		KNOX METALS CORP	115 RAMSEY STREET 822 RICHARDS ST.		KNOXVILLE	TN	UST
37921	S107860838	2.470402	PSC METALS, INC.	822 RICHARDS STREET	EG NINI\N/ 1/2 1	KNOXVILLE KNOXVILLE	TN TN	NPDES HIST UST
37921 37921	U003610769 1015507605	2-470403	PHILIP METALS, INC.	822 RICHARDS STREET 4621 ROYALVIEW RD	56, NNW, 1/2 - 1	KNOXVILLE	TN	HIST UST
37921	S101134980	2-470129	CUMBERLAND TRUCK SALES	3316 RUDY ST		KNOXVILLE	TN	HIST_LUST CO
37921 37921	U004164973 U003610617	2-470129	CUMBERLAND TRUCK SALES CUMBERLAND TRUCK SALES	3316 RUDY ST. 3316 RUDY ST.		KNOXVILLE KNOXVILLE	TN TN	LUST, UST HIST UST
37921	1016241336	110007848311	A & Z MACHINE SHOP	RURAL ROUTE 17	**	KNOXVILLE	TN	FINDS
37921	1000915054	TND003391091	A & Z MACHINE SHOP	RURAL ROUTE 17	**	KNOXVILLE	TN	RCRA-NonGen
37921 37921	1001022610 1016256635	TND084056142 110008119188	ACTION TERMITE & PEST CONTROL ACTION TERMITE & PEST CONTROL	RURAL RT 15 RURAL RT 15	**	KNOXVILLE KNOXVILLE	TN TN	RCRA-NonGen FINDS
37921	1016256635 1016257433	110008131495	WARD GEORGE W	RURAL RT 18	**	KNOXVILLE	TN	FINDS
37921	1000919367	TND990656886	WARD GEORGE W	RURAL RT 18	**	KNOXVILLE	TN	RCRA-NonGen
37921 37921	U004165173 U003610804	2-470466	MULLINS MARKET 1 MULLINS MARKET #1	10011 RUTLEDGE PIKE 10011 RUTLEDGE PIKE		KNOXVILLE KNOXVILLE	TN TN	UST HIST UST, NPDES
37921	1000203910	110007846304	MORELAND MCKESSON COMPANY	871 N S01T50	**	KNOXVILLE	TN	RCRA-NonGen, FINDS
37921	1000918440	110004978855	KNOXVILLE ACDY PET EMRGY CLC*	513 FT SANDERS AVENUE		KNOXVILLE	TN	RCRA-NonGen, FINDS
37921 37921	U004165046 1000883580	110004985419	PENSKE TRUCK LEASING CO.,L.P. PENSKE TRUCK LEASING	1808 SANDERSON RD 1808 SANDERSON RD		KNOXVILLE KNOXVILLE	TN TN	LUST, SPILLS, UST RCRA-NonGen, FINDS
						-		,

ZIP	EDR-ID	Facility ID	Name	Address	Map/Dir/Dist	City	State	Databases
37921 37921	U003610690 U002016468	2-470262 2470262	PENSKE TRUCK LEASING CO.,L.P. PENSKE TRUCK LEASING CO	1808 SANDERSON ROAD 1808 SANDERSON ROAD		KNOXVILLE KNOXVILLE	TN TN	HIST UST LUST TRUST
37921	1015035523	247 0202	TENORE TROCK LEASING CO	2906 SANDERSON RD		KNOXVILLE	TN	2001 11001
37921	1001194205	110004978917	VELDA ROSE CLEANERS, INC	2906 SANDERSON ROAD		KNOXVILLE	TN	RCRA-CESQG, FINDS
37921 37921	1015035636 U002291066	2-470022	BRT AMHERST	2910 SANDERSON RD 2833 SANDS ROAD		KNOXVILLE KNOXVILLE	TN TN	HIST UST, UST
37921	1007733361	110018903141	THE HOME DEPOT#728	2751 SCHAAD ROAD		KNOXVILLE	TN	FINDS
37921 37921	1007571792 S107861513	TNR000018812	THE HOME DEPOT#728 VIDEO PUBLISHING/PRINTING INC	2751 SCHAAD ROAD 3102 SCHAAD RD		KNOXVILLE KNOXVILLE	TN TN	RCRAInfo-SQG NPDES
37921	1015444743		VIDEO I ODEIOI III VOI I VIII VOI IVO	3528 SCHAAD RD 3715 SCHAAD RD		KNOXVILLE	TN	111 520
37921 37921	1015454584 1015455025			3715 SCHAAD RD 3721 SCHAAD RD		KNOXVILLE KNOXVILLE	TN TN	
37921	U004165286		STEEL SERVICE CO	2404 SCHOFIELD AVENUE 2404 SCHOFIELD AVENUE	**	KNOXVILLE	TN	UST
37921 37921	U003610893 U003610854	2-470642	STEEL SERVICE CO ROCKWOOD IRON METAL	2404 SCHOFIELD AVENUE 2420 SCHOFIELD AVENUE	**	KNOXVILLE KNOXVILLE	TN TN	HIST UST HIST UST
37921	U003610854 U004165235	2-470565	ROCKWOOD IRON METAL ROCKWOOD IRON METAL	2420 SCHOFIELD AVENUE	**	KNOXVILLE	TN	UST
37921	2012026980			2420 SCHOFIELD AVENUE 2522 WEST SCOTT BLVD.	**	KARNS	TN	ERNS
37921 37921	1007734194 S116234759	110018917029	JOE HILL COMPANY INC.	546 W SCOTT AVENUE 925 WEST SCOTT AVENUE		KNOXVILLE KNOXVILLE	TN TN	FINDS
37921	1015503464			4524 SHANE LN		KNOXVILLE	TN	
37921 37921	1015302702 2013009446		2007 SHODDERS I ANE	2000 SHOPPERS LN 2007 SHOPPERS LANE		KNOXVILLE KNOXVILLE	TN TN	HMIRS
37921	2013002995		2007 SHOPPERS LANE 2007 SHOPPERS LANE NW	2007 SHOPPERS LANE NW		KNOXVILLE	TN	HMIRS
37921	S113451899		VITRAN EXPRESS	2007 SHOPPERS LANE, NW		KNOXVILLE	TN	NPDES
37921 37921	S111810653 1009218528	TNR000021535	EASTERDAY ESTATES ATLANTIC INDUSTRIAL SERVICES, INC.	3614 SISK ROAD 1525 STERCHI STREET		KNOXVILLE KNOXVILLE	TN TN	NPDES RCRA-NonGen
37921	S107861588		ATLANTIC INDUSTRIAL SERVICES	1525 STERCHI STREET		KNOXVILLE	TN	NPDES
37921 37921	1009317159 1015486233	110024428243	ATLANTIC INDUSTRIAL SERVICES, INC.	1525 STERCHI STREET 4201 SULLIVAN RD		KNOXVILLE KNOXVILLE	TN TN	FINDS
37921	1015289756			1901 SUTHERLAND AVE		KNOXVILLE	TN	
37921 37921	1015290492 1015296093			1905 SUTHERLAND AVE		KNOXVILLE KNOXVILLE	TN	
37921	1004597393	110001858785	SOUTHERN CAST STONE	1955 SUTHERLAND AVE 2000 SUTHERLAND AVE		KNOXVILLE	TN TN	FINDS
37921	S111805608	44000070005	SOUTHEAST PRECAST CORPORATION;U	2000 SUTHERLAND AVE 2000 SUTHERLAND AVE. 2000 SUTHERLAND AVE.		KNOXVILLE	TN	NPDES
37921 37921	1005532198 S117036670	110009789835	SOUTHEAST PRECAST CORP. UTK SUPPORT SERVICES COMPLEX (FAC	2000 SUTHERLAND AVE. 2000 SUTHERLAND AVENUE NEAR ALCO	**	KNOXVILLE KNOXVILLE	TN TN	FINDS NPDES
37921	U004165381		GENEVA GRAPHICS	2210 SYCAMORE DR		KNOXVILLE	TN	NPDES, LUST, UST
37921 37921	U003610976 S101135028	2-470898 2-470599	FORMERÁLLY EXXÓN AIRCO FORMERLY SELOX, INC.	2210 SYCAMORE DRIVE 2300 SYCAMORE DR		KNOXVILLE KNOXVILLE	TN TN	HIST UST HIST_LUST CO
37921	U003610868	2-470599	AIRCO FORMERLY SELOX, INC.	2300 SYCAMORE DRIVE 2300 SYCAMORE DRIVE		KNOXVILLE	TN	HIST UST
37921	U004165254	TNDOOOOOOO	AIRCO FORMERLY SELOX, INC.	2300 SYCAMORE DRIVE		KNOXVILLE KNOXVILLE	TN TN	LUST, UST RCRA-NonGen
37921 37921	1015750559 1016046162	TNR000033803 110046405626	HERITAGE-CRYSTAL CLEÁN, LLC, KNOXV HERITAGE-CRYSTAL CLEAN, LLC, KNOXV	2300 SYCAMORE DRIVE 2300 SYCAMORE DRIVE		KNOXVILLE	TN	FINDS
37921	1000914988	110004957878	LAKE FLITE PLASTICS INC	2312 SYCAMORE DR.		KNOXVILLE	TN	RCRA-NonGen, FINDS
37921 37921	1000919658 U004165407	110004952908	GALBRAITH LABORATORIES FRAKER SALES CO.,INC.	2323 SYCAMORE DR 233 SYCAMORE DR	**	KNOXVILLE KNOXVILLE	TN TN	RCRA-CESQG, FINDS LUST, UST
37921	U003610996	2-470941	FRAKER SALES CO.,INC.	233 SYCAMORE DR. 233 SYCAMORE DRIVE	**	KNOXVILLE	TN	HIST ÚST
37921 37921	1000914957 1015355989	110004957672	MINNEWAWA MANUFACTURING CO*	2409 SYCAMORE DRIVE 2415 SYCAMORE DR		KNOXVILLE KNOXVILLE	TN TN	RCRA-NonGen, FINDS
37921	1015356776			2423 SYCAMORE DR		KNOXVILLE	TN	
37921	1000914869	TND003375102	BROYLES DAN COMPANY INC	3840 N T63		KNOXVILLE	TN	RCRA-NonGen
37921 37921	U004165480 U002016456	2-471076	JOHN F LONAS PLBG & HTG CO JOHN F LONAS PLUMBING AND HEATING	1022 TENNESSEE AVE 1022 TENNESSEE AVENUE		KNOXVILLE KNOXVILLE	TN TN	LUST, UST HIST UST
37921	S116232348			1114 TENNESSEE AVENUE		KNOXVILLE	TN	
37921 37921	1000915002 1000374320	110004957967 110004964263	MASTER PRINTERS INC LAYS CLEANERS	1150-1152 TENNESSEE AVENUE 1724 TENNESSEE AVE		KNOXVILLE KNOXVILLE	TN TN	RCRA-NonGen, FINDS RCRA-NonGen, FINDS
37921	1016241611	110007852010	LAYS INDUSTRIAL RAG SV INC	1724-1/2 TENNESSEE AVE	**	KNOXVILLE	TN	FINDS
37921 37921	1000915787 S116232920	TND030676845	LAYS INDUSTRIAL RAG SV INC	1724-1/2 TENNESSEE AVE 1738 TENNESSEE AVENUE		KNOXVILLE KNOXVILLE	TN TN	RCRA-NonGen
37921	S111085639		AMERISTEEL	1919 TENNESSEE AVE.		KNOXVILLE	TN	SPILLS
37921	1000883223	110000373480	GERDAU KNOXVILLE	1919 TENNESSEE AVENUE		KNOXVILLE	TN	FINDS, RCRAInfo-LQG
37921 37921	1014199149 1014401450	TNR000029751	GERDAU AMERISTEEL - KNOXVILLE STEE LINDE LLC	1919 TENNESSEE AVENUE 1919 TENNESSEE AVENUE, SITE B		KNOXVILLE KNOXVILLE	TN TN	TSCA RCRA-CESQG
37921	1014837237	110041681098	LINDE LLC	1919 TENNESSEE AVENUE, SITE B		KNOXVILLE	TN	FINDS
37921 37921	1000916772 1000917712	110004969473 110004974706	NICHOLS LABORATORIES INC NEWCOMB MACHINE SHOP	1924 TENNESSEE AVE NW 2172 TENNESSEE AVE		KNOXVILLE KNOXVILLE	TN TN	RCRA-NonGen, FINDS RCRA-NonGen. FINDS
37921	1016172770		SYSCO KNOXVILLE, LLC	900 TENNESSEE AVENUE		KNOXVILLE	TN	RMP
37921 37921	S111810827 1011838781		SYSCO FOOD SERVICES OF KNOXVILLE, SYSCO FOOD SERVICES OF KNOXVILLE	900 TENNESSEE AVENUE 900 TENNESSEE AVENUE		KNOXVILLE KNOXVILLE	TN TN	NPDES RMP
37921	S111807301		SYSCO FOOD SERVICES OF KNOXVILLE,	900 TENNESSEE AVENUE		KNOXVILLE	TN	NPDES
37921	1015526641			5039 TENWOOD DR		KNOXVILLE	TN	

ZIP	EDR-ID	Facility ID	Name	Address	Map/Dir/Dist	City	State	Databases
37921 37921	S116232541		WATKINS MOTOR LINES	1313 TEXAS AVENUE 2301 TEXAS AVENUE		KNOXVILLE KNOXVILLE	TN	UST
37921	U004165334 U003610937	2-470728	WATKINS MOTOR LINES WATKINS MOTOR LINES	2301 TEXAS AVENUE 2301 TEXAS AVENUE		KNOXVILLE	TN TN	HIST UST
37921	1005433990	2 470720	NISUS CORPORATION	2601-R TEXAS AVE		KNOXVILLE	TN	SSTS
37921	U004184186		RBM CO INC	2601-R TEXAS AVE 2700 TEXAS AVENUE NORTHWEST		KNOXVILLE	TN	HIST UST
37921	1000917399	110004972860	INTERSTATE MOTOR FREIGHT SYSTEM	2818 TEXAS AVE		KNOXVILLE	TN	RCRA-NonGen, FINDS
37921 37921	S104780720	2470333	ABF FREIGHT LINES	2818 TEXAS AVE		KNOXVILLE	TN	LUST TRUST LUST, UST
37921	U004165087 U003610725	2-470333	ADF FREIGHT LINES HUMBOLDT EYDDESS	2818 TEXAS AVE 2818 TEXAS AVENUE		KNOXVILLE KNOXVILLE	TN TN	HIST UST
37921	U004165125	2 47 0000	ABF FREIGHT LINES ABF FREIGHT LINES HUMBOLDT EXPRESS KNOXVILLE BEVERAGE CO KNOXVILLE BEVERAGE CO HUMBOLDT EXPRESS INC SERVICE TRANSPORT, INC SECOND CREEK SEWER BASIN 22/TEXAS SECOND CREEK SEWER BASIN 22/TEXAS SECOND CREEK SEWER BASIN 22/TEXAS	2822 TEXAS AVENUE PO BOX 4162		KNOXVILLE	TN	UST
37921	U003610759	2-470389	KNOXVILLE BEVERAGE CO	2822 TEXAS AVENUE PO BOX 4162 2822 TEXAS AVENUE PO BOX 4162		KNOXVILLE	TN	HIST UST
37921	U004165504	0.474440	HUMBOLDT EXPRESS INC	2829 TEXAS AVE		KNOXVILLE	TN	LUST, UST
37921 37921	U001908238 S111797132	2-471116	SERVICE TRANSPORT, INC	2829 TEXAS AVE 2829 TEXAS AVENUE TEXAS AVE. FROM WESTERN AVE. TO BF TEXAS AVE. FROM WESTERN AVE. TO BF 1601 THIRD CREEK ROAD 1611 THIRD CREEK ROAD	**	KNOXVILLE KNOXVILLE	TN TN	HIST UST NPDES
37921	S111797132 S111812217		SECOND CREEK SEWER BASIN 22/TEXAS	TEXAS AVE. FROM WESTERN AVE. TO BE	**	KNOXVILLE	TN	NPDES
37921	U001908491	2470596	ECO ENERGY KNOXVILLE	1601 THIRD CREEK ROAD		KNOXVILLE KNOXVILLE	TN	LUST TRUST, NPDES, LUST
37921	1007116445	TNR000010934	ATLANTIC RESEARCH CORPORATION	1611 THIRD CREEK ROAD		KNOXVILLE	TN	RCRA-NonGen
37921	S111807358	440005000740	ARC AUTOMOTIVE, INC. ATLANTIC RESEARCH CORPORATION	1611 THIRD CREEK ROAD		KNOXVILLE	TN	NPDES
37921 37921	1004783019 S111804028	110005008712	ARC AUTOMOTIVE, INC.	1611 THIRD CREEK ROAD		KNOXVILLE KNOXVILLE	TN TN	FINDS NPDES
37921	1015278328		AITO AOTOMOTIVE, INC.			KNOXVILLE	TN	NI DES
37921	1016129711	110007173968	BP PRODUCTS NORTH AMERICA KNOXVI BP PRODUCTS NORTH AMERICA	1801 THIRD CREEK RD 1801 THIRD CREEK ROAD		KNOX\/II I E	TN	FINDS
37921	U004164923		BP PRODUCTS NORTH AMERICA	1801 THIRD CREEK ROAD		KNOXVILLE	TN	UST
37921	2012000658		DD DDODLICTS NODTH AMEDICA KNOV	1801 THIRD CREEK ROAD		KNOXVILLE KNOXVILLE	TN TN	ERNS NPDES
37921 37921	S107858924 U002099587	2-470034	BP PRODUCTS NORTH AMERICA - KNOX\ BP PRODUCTS NORTH AMERICA	1801 THIRD CREEK ROAD 1801 THIRD CREEK ROAD		KNOXVILLE	TN	HIST UST
37921	1000227144	TND000604355	BP PRODUCTS NORTH AMERICA INC., KN	1801 THIRD CREEK ROAD		KNOXVILLE	TN	CERCLIS-NFRAP, RCRAInfo-LQG
37921	S111806288		ROCKTENN - KNOXVILLE FOLDING CART(1801 THIRD CREEK ROAD 1906 THIRD CREEK RD 1906 THIRD CREEK ROAD		KNOXVILLE	TN	NPDES
37921	1000922271	TND982141699	ROCK-TENN CONVERTING FOLDING DIVI:	1906 THIRD CREEK ROAD		KNOXVILLE	TN	RCRA-NonGen
37921 37921	1015290838 1017368695	110060348556	BD EXPLORATION & OIL INC-KNOXVILLE 1	1908 THIRD CREEK RD		KNOXVILLE KNOXVILLE	TN TN	FINDS
37921	1000883258	110000348330	BP EXPLORATION & OIL INC-KNOXVILLE TEAST TENNESSEE TRUCKS INC	1908 THIRD CREEK ROAD 9925 TRUCKERS LANE		KNOXVILLE	ŤŇ	RCRA-NonGen, FINDS
37921	S105585858	2470434	FORMER CALLIE'S MARKET	1600 UNIVERSITY AVE		KNOXVILLE	TN	LUST TRUST
37921	U004165156	0.4=0.40.4	CALLIE'S MARKET CALLIE'S MARKET	1600 UNIVERSITY AVENUE 1600 UNIVERSITY AVENUE		KNOXVILLE	TN	LUST, UST
37921 37921	U003610788 1000914956	2-470434 110004957663	CALLIE'S MARKET	1600 UNIVERSITY AVENUE		KNOXVILLE KNOXVILLE	TN TN	HIST UST RCRA-NonGen, FINDS
37921	U002016466	2470475	M P BATTERY CO INC. NEWMAN AND PEMBERTON CORP	1920 UNIVERSITY AVE 2007 UNIVERSITY AVE NW		KNOXVILLE	TN	LUST TRUST, LUST
37921	U003610808	2-470475	NEWMAN AND PEMBERTON CORP	2007 UNIVERSITY AVENUE NORTH WEST		KNOXVILLE	ŤŇ	HIST UST
37921	U004165179		NEWMAN AND PEMBERTON CORP NUCYCLE TECHNOLOGIES AVERRETT EXPRESS	2007 UNIVERSITY AVENUE NORTH WEST	**	KNOXVILLE	TN	UST
37921 37921	S110676778 U004164922		NUCYCLE TECHNOLOGIES	2010 UNIVERSITY AVE. UNKNOWN	**	KNOXVILLE KNOXVILLE	TN TN	UST
37921	U002016429	2-470033	AVERRETT EXPRESS AVERRETT EXPRESS	UNKNOWN		KNOXVILLE	TN	HIST UST
37921	U004164929	2 11 0000	LUNN REAL ESTATE INVESTMENTS			KNOXVILLE	TN	UST
37921	U003610582	2-470045	LUNN REAL ESTATE INVESTMENTS	601 VAN ST. NORTHWEST 601 VAN ST. NORTHWEST		KNOXVILLE	TN	HIST UST
37921	1007995374	110020797565	1919 VT AVE	1919 VERMONT AVENUE		KNOXVILLE	TN	FINDS
37921 37921	U004184216 1015320636		RULE HIGH	1919 VERMONT AVENUE 2104 VERMONT AVE		KNOXVILLE KNOXVILLE	TN TN	HIST UST
37921	94406499			871 WEISGERBER RD	**	KNOXVILLE	TN	ERNS
37921	1015238040			1501 WESTERN AVE		KNOXVILLE	TN	
37921	U004165401	0.470004	WESTERN AVE. WRECKER SERVICE	1501 WESTERN AVE.		KNOXVILLE	TN	LUST, UST
37921 37921	U003610991 S111825533	2-470934	WESTERN AVE. WRECKER SERVICE HOYA KNOXVILLE	1501 WESTERN AVENUE		KNOXVILLE KNOXVILLE	TN TN	HIST UST NPDES
37921	U003759698	2-471275	PILOT STORE #111	1529 WESTERN AVE 1826 WESTERN AVENUE		KNOXVILLE	ŤŇ	HIST UST, LUST, UST
37921	U004083019	2471471	FOOD CITY GAS N GO 676	1900 WESTERN AVENUE		KNOXVILLE	TN	UST
37921	U004165372	0.470000	BI LO OIL 10	1904 WESTERN AVENUE 1904 WESTERN AVENUE		KNOXVILLE	TN	UST
37921 37921	U003610966 U003610986	2-470869 2-470558	BI-LO OIL #10	2322 WESTERN AVENUE		KNOXVILLE KNOXVILLE	TN TN	HIST UST HIST UST
37921	U003970493	2-470922	ROBERT C DAVIS ROBERT C DAVIS ROBERT C DAVIS	2322 WESTERN AVENUE		KNOXVILLE	TN	HIST UST
37921	U004165228	2 0022	ROBERT C DAVIS	2322 WESTERN AVENUE 2322 WESTERN AVENUE		KNOXVILLE	TN	UST
37921	U001314976	2-470727	WASTE MGMT OF TENN-KNOXVILLE	2552 WESTERN AVE		KNOXVILLE	TN	HIST UST, LUST, UST
37921 37921	S107460332 1009658992	2470727 110027640621	WASTE MANAGEMENT OF KNOXVILLE WASTE MANAGEMENT OF TN-KNOXVILLE	2552 WESTERN AVENUE		KNOXVILLE	TN TN	NPDES FINDS
37921	U004165176	110027640621	NATIONAL LINEN SERVICE	2552 WESTERN AVENUE 2612 WESTERN AVENUE		KNOXVILLE KNOXVILLE	TN	UST
37921	1000918720	110004998771	NATIONAL LINEN SERVICE	2612 WESTERN AVENUE		KNOXVILLE	TN	HIST UST, RCRA-NonGen,
								FINDS
37921	1009662612	110027670072	SCHAAD'S DO-IT CENTER	2625 WESTERN AVE		KNOXVILLE	TN	FINDS
37921 37921	U004165409 U003610998	2-470943	SCHAAD'S DO IT CENTER SCHAAD'S DO-IT CENTER	2625 WESTERN AVENUE 2625 WESTERN AVENUE		KNOXVILLE KNOXVILLE	TN TN	UST HIST UST
37921	S101134977	2-470048	BOWMAN TRANSPORTATION INC	2650 WESTERN AVE		KNOXVILLE	TN	HIST_LUST CO
37921	U003608103	2-471176	AAA COOPER TRANSPORT	2650 WESTERN AVENUE		KNOXVILLE	TN	HIST UST, NPDES, LUST,
								UST

ZIP	EDR-ID	Facility ID	Name	Address	Map/Dir/Dist	City	State	Databases
37921	U003608089	2-470048	BOWMAN TRANSPORTATION INC	2650 WESTERN AVENUE		KNOXVILLE KNOXVILLE	TN TN	HIST UST
37921 37921	U003610658 U004165014	2-470220	MLB BUILDING MLB BUILDING	2747 WESTERN AVENUE 2747 WESTERN AVENUE		KNOXVILLE	TN	HIST UST UST
37921	1000918401	110004978686	KNOXVILLE DENTAL LABORATORY, INC.	2811 WESTERN AVENUE NW		KNOXVILLE	TN	RCRA-NonGen, FINDS
37921	1015430713			3308 WESTERN AVE		KNOXVILLE	TN	
37921 37921	1015430776 U001314957	2-470546	HUMAN'S BP SERVICE	3309 WESTERN AVE 3309 WESTERN AVE		KNOXVILLE KNOXVILLE	TN TN	HIST UST, LUST, UST
37921	U003611038	2-471043	DON'S USED TIRES ID # 2-471043	3408 WESTERN AVENUE		KNOXVILLE	TN	HIST UST
37921	U004165460		DON'S USED TIRES ID 2 471043	3408 WESTERN AVENUE		KNOXVILLE	TN	LUST, UST
37921 37921	1015453604 1015458429			3701 WESTERN AVE		KNOXVILLE KNOXVILLE	TN TN	
37921	1015459312			3800 WESTERN AVE 3811 WESTERN AVE		KNOXVILLE	TN	
37921	1015053082			3909 WESTERN AVE		KNOXVILLE	TN	
37921	U004165483	0.474070	WEAVER FUNERAL HOME	3930 WESTERN AVENUE		KNOXVILLE	TN	UST
37921 37921	U003611059 1014961409	2-471079 TNR000032755	WEAVER FUNERAL HOME CVS PHARMACY #4180	3930 WESTERN AVENUE 4406 WESTERN AVENUE		KNOXVILLE KNOXVILLE	TN TN	HIST UST RCRA-CESQG
37921	1016047001	110045991646	CVS PHARMACY #4180	4406 WESTERN AVENUE		KNOXVILLE	ŤŇ	FINDS
37921	U001314980	2-470756	FAVORITE MARKET #406	4409 WESTERN AVENUE		KNOXVILLE	TN	HIST UST, UST
37921 37921	1015498356 U002099941	2-470891	RACETRAC # 367	4418 WESTERN AVE 4418 WESTERN AVENUE		KNOXVILLE KNOXVILLE	TN TN	HIST UST, UST
37921	1015062144	2 47 003 1	10.02110.00 # 507	4436 WESTERN AVE		KNOXVILLE	TN	11101 001, 001
37921	U001908141	2-470917	CARGO OIL CO INC	4439 WESTERN AVENUE		KNOXVILLE	TN	HIST UST, UST
37921 37921	U004157677 1015510425		KROGER STORE 870	4440 WESTERN AVENUE 4701 WESTERN AVE		KNOXVILLE KNOXVILLE	TN TN	UST
37921	U004165396		THIRD CREEK PHILLIPS 66	4707 WESTERN AVE.		KNOXVILLE	TN	LUST TRUST, LUST, UST
37921	1015065196			4720 WESTERN AVE		KNOXVILLE	TN	
37921	1015511540			4724 WESTERN AVE		KNOXVILLE	TN	
37921 37921	1015512602 1015513191			4754 WESTERN AVE 4780 WESTERN AVE		KNOXVILLE KNOXVILLE	TN TN	
37921	U004165132		KNOXVILLE FORD TRACTOR, INC	4780 WESTERN AVENUE		KNOXVILLE	TN	LUST, UST
37921	U003610766	2-470400	KNOXVILLE FORD TRACTOR, INC	4780 WESTERN AVENUE		KNOXVILLE	TN	HIST UST
37921 37921	S111812399 U003611037	2-471036	WESTERN AVENUE BORROW SITE OAKWOOD MEDICAL CENTER	4800 WESTERN AVENUE 5310 WESTERN AVENUE AT BALL CAMP	**	KNOXVILLE KNOXVILLE	TN TN	NPDES HIST UST
37921	U004165454	2-47 1030	OAKWOOD MEDICAL CENTER	5310 WESTERN AVENUE AT BALL CAMP	**	KNOXVILLE	TN	UST
37921	U004165462		HARRY C INMAN	5410 WESTERN AVENUE		KNOXVILLE	TN	LUST, UST
37921 37921	U003611041 1015554439	2-471047	HARRY C INMAN	5410 WESTERN AVENUE 5616 WESTERN AVE		KNOXVILLE KNOXVILLE	TN TN	HIST UST
37921	U002099914	2-470795	WEIGEL'S 12	5621 WESTERN AVENUE		KNOXVILLE	ŤŇ	HIST UST, NPDES, UST
37921	1015557463			5710 WESTERN AVE		KNOXVILLE	TN	
37921 37921	1015076829 1004782127	110004985286	CUMBERLAND ESTATES CLEANERS	5753 WESTERN AVE 5753 WESTERN AVENUE		KNOXVILLE KNOXVILLE	TN TN	RCRA-CESQG, FINDS
37921	U004179797	110004303200	FOOD CITY GAS N GO 678	5801 WESTERN AVENUE		KNOXVILLE	TN	UST
37921	1009669719	110027740265	WEAVER FUNERAL HOME	5815 WESTERN AVENUE		KNOXVILLE	TN	FINDS
37921 37921	1015576598 S111811198		MAACO COLLISION REPAIR AND AUTO PA	6130 WESTERN AVE 6130 WESTERN AVENUE		KNOXVILLE KNOXVILLE	TN TN	NPDES
37921	S111792774		MAACO COLLISION REPAIR AND AUTO P	6130 WESTERN AVENUE		KNOXVILLE	TN	NPDES
37921	1015588229			6419 WESTERN AVE		KNOXVILLE	TN	
37921 37921	S116234293			5808 WEXFORD LANE 5900 WOODED ACRES DRIVE		KNOXVILLE KNOXVILLE	TN TN	
37921	S116234299 U002016494	2-470746	WOODSMITH MARKET	2240 WOODSMITH ROAD		KNOXVILLE	TN	HIST UST
37921	1009666695	110027632603	WOODSMITH MARKET	2240 WOODSMITH ROAD		KNOXVILLE	TN	FINDS, LUST, UST
37921 37921	U004165553 1001125686	110005003888	MID PARK CENTER AETNA LIFE INSURANCE CO	3501 WORKMAN ROAD 3501 WORKMAN ROAD		KNOXVILLE KNOXVILLE	TN TN	UST RCRA-NonGen, FINDS
37921	U003611124	2-471229	MID PARK CENTER	3501 WORKMAN ROAD 3501 WORKMAN ROAD		KNOXVILLE	TN	HIST UST
37921	U002099737	2-470381	MRS KINSER'S FOODS INC	3511 WORKMAN ROAD		KNOXVILLE	TN	HIST UST
37921	U004184172	0.474040	MRS KINSER'S FOODS INC	3511 WORKMAN ROAD		KNOXVILLE KNOXVILLE	TN	UST
37921 37921	U003349712 U003697739	2-471248 2-471263	SPRINT PCS MSC A T & T WIRELESS	3575 WORKMAN DRIVE 3585 WORKMAN DRIVE		KNOXVILLE	TN TN	HIST UST, UST HIST UST
37921	U004165561	2 17 1200	AT AND T MOBILITY	3585 WORKMAN ROAD		KNOXVILLE	TN	LUST, UST
37921	U003610767	2-470401	KNOXVILLE IRON CO. INC.	1919 WWEST TENNESSEE AVENUE	**	KNOXVILLE	TN	HIST UST
37921 37921	U004165133 2012110364		KNOXVILLE IRON CO. INC. 3601 pLEASANT RIDGE ROAD	1919 WWEST TENNESSEE AVENUE 3601 pLEASANT RIDGE ROAD		KNOXVILLE KNOXVILLE	TN TN	UST HMIRS
37921	2012108912		3700 middlebrook pike	3700 middlebrook pike		Knoxville	TN	HMIRS
37921	2012101749		3700 middlebrook pike	3700 middlebrook pike		Knoxville	TN	HMIRS
37921 37921	2012110444 2012112851		3700 middlebrook pike 3700 middlebrook pike	3700 middlebrook pike 3700 middlebrook pike		Knoxville Knoxville	TN TN	HMIRS HMIRS
37921	2012108111		3700 middlebrook pike	3700 middlebrook pike		Knoxville	TN	HMIRS
37921	2012112729		3700 middlebrook pike	3700 middlebrook pike		Knoxville	TN	HMIRS
37921 37921	2012106909 2012107030		3700 middlebrook pike 3700 middlebrook pike	3700 middlebrook pike 3700 middlebrook pike		KARNS Knoxville	TN TN	HMIRS HMIRS
37921	2012112010		3700 middlebrook pike	3700 middlebrook pike		Knoxville	TN	HMIRS

ZIP	EDR-ID	Facility ID	Name	Address	Map/Dir/Dist	City	State	Databases
37921 37921 37921	2012112706 2012106821 2012103643		3700 middlebrook pike 3700 middlebrook pike 3700 middlebrook pike	3700 middlebrook pike 3700 middlebrook pike 3700 middlebrook pike		Knoxville Knoxville Knoxville	TN TN TN	HMIRS HMIRS HMIRS

To maintain currency of the following federal and state databases, EDR contacts the appropriate governmental agency on a monthly or quarterly basis, as required.

Number of Days to Update: Provides confirmation that EDR is reporting records that have been updated within 90 days from the date the government agency made the information available to the public.

STANDARD ENVIRONMENTAL RECORDS

Federal NPL site list

NPL: National Priority List

National Priorities List (Superfund). The NPL is a subset of CERCLIS and identifies over 1,200 sites for priority cleanup under the Superfund Program. NPL sites may encompass relatively large areas. As such, EDR provides polygon coverage for over 1,000 NPL site boundaries produced by EPA's Environmental Photographic Interpretation Center (EPIC) and regional EPA offices.

Date of Government Version: 12/16/2014 Source: EPA
Date Data Arrived at EDR: 01/08/2015 Telephone: N/A

Number of Days to Update: 32 Next Scheduled EDR Contact: 07/20/2015
Data Release Frequency: Quarterly

NPL Site Boundaries

Sources

EPA's Environmental Photographic Interpretation Center (EPIC)

Telephone: 202-564-7333

EPA Region 1 EPA Region 6

Telephone 617-918-1143 Telephone: 214-655-6659

EPA Region 3 EPA Region 7

Telephone 215-814-5418 Telephone: 913-551-7247

EPA Region 4 EPA Region 8

Telephone 404-562-8033 Telephone: 303-312-6774

EPA Region 5 EPA Region 9

Telephone 312-886-6686 Telephone: 415-947-4246

EPA Region 10

Telephone 206-553-8665

Proposed NPL: Proposed National Priority List Sites

A site that has been proposed for listing on the National Priorities List through the issuance of a proposed rule in the Federal Register. EPA then accepts public comments on the site, responds to the comments, and places on the NPL those sites that continue to meet the requirements for listing.

Date of Government Version: 12/16/2014 Source: EPA
Date Data Arrived at EDR: 01/08/2015 Telephone: N/A

Number of Days to Update: 32 Next Scheduled EDR Contact: 07/20/2015
Data Release Frequency: Quarterly

NPL LIENS: Federal Superfund Liens

Federal Superfund Liens. Under the authority granted the USEPA by CERCLA of 1980, the USEPA has the authority to file liens against real property in order to recover remedial action expenditures or when the property owner received notification of potential liability. USEPA compiles a listing of filed notices of Superfund Liens.

Date of Government Version: 10/15/1991 Date Data Arrived at EDR: 02/02/1994 Date Made Active in Reports: 03/30/1994

Number of Days to Update: 56

Source: EPA Telephone: 202-564-4267 Last EDR Contact: 08/15/2011

Next Scheduled EDR Contact: 11/28/2011 Data Release Frequency: No Update Planned

Federal Delisted NPL site list

DELISTED NPL: National Priority List Deletions

The National Oil and Hazardous Substances Pollution Contingency Plan (NCP) establishes the criteria that the EPA uses to delete sites from the NPL. In accordance with 40 CFR 300.425.(e), sites may be deleted from the NPL where no further response is appropriate.

Date of Government Version: 12/16/2014 Date Data Arrived at EDR: 01/08/2015 Date Made Active in Reports: 02/09/2015

Number of Days to Update: 32

Source: EPA Telephone: N/A

Last EDR Contact: 04/08/2015
Next Scheduled EDR Contact: 07/20/2015
Data Release Frequency: Quarterly

Federal CERCLIS list

CERCLIS: Comprehensive Environmental Response, Compensation, and Liability Information System

CERCLIS contains data on potentially hazardous waste sites that have been reported to the USEPA by states, municipalities, private companies and private persons, pursuant to Section 103 of the Comprehensive Environmental Response, Compensation, and Liability Act (CERCLA). CERCLIS contains sites which are either proposed to or on the National Priorities List (NPL) and sites which are in the screening and assessment phase for possible inclusion on the NPL.

Date of Government Version: 10/25/2013
Date Data Arrived at EDR: 11/11/2013
Date Made Active in Reports: 02/13/2014

Number of Days to Update: 94

Source: EPA Telephone: 703-412-9810

Last EDR Contact: 05/29/2015

Next Scheduled EDR Contact: 09/07/2015 Data Release Frequency: Quarterly

FEDERAL FACILITY: Federal Facility Site Information listing

A listing of National Priority List (NPL) and Base Realignment and Closure (BRAC) sites found in the Comprehensive Environmental Response, Compensation and Liability Information System (CERCLIS) Database where EPA Federal Facilities Restoration and Reuse Office is involved in cleanup activities.

Date of Government Version: 07/21/2014 Date Data Arrived at EDR: 10/07/2014 Date Made Active in Reports: 10/20/2014

Number of Days to Update: 13

Source: Environmental Protection Agency

Telephone: 703-603-8704 Last EDR Contact: 04/08/2015

Next Scheduled EDR Contact: 07/20/2015 Data Release Frequency: Varies

Federal CERCLIS NFRAP site List

CERCLIS-NFRAP: CERCLIS No Further Remedial Action Planned

Archived sites are sites that have been removed and archived from the inventory of CERCLIS sites. Archived status indicates that, to the best of EPA's knowledge, assessment at a site has been completed and that EPA has determined no further steps will be taken to list this site on the National Priorities List (NPL), unless information indicates this decision was not appropriate or other considerations require a recommendation for listing at a later time. This decision does not necessarily mean that there is no hazard associated with a given site; it only means that, based upon available information, the location is not judged to be a potential NPL site.

Date of Government Version: 10/25/2013 Date Data Arrived at EDR: 11/11/2013 Date Made Active in Reports: 02/13/2014

Number of Days to Update: 94

Source: EPA Telephone: 703-412-9810 Last EDR Contact: 05/29/2015

Next Scheduled EDR Contact: 09/07/2015 Data Release Frequency: Quarterly

Federal RCRA CORRACTS facilities list

CORRACTS: Corrective Action Report

CORRACTS identifies hazardous waste handlers with RCRA corrective action activity.

Date of Government Version: 12/09/2014 Date Data Arrived at EDR: 12/29/2014 Date Made Active in Reports: 01/29/2015

Number of Days to Update: 31

Source: EPA

Telephone: 800-424-9346 Last EDR Contact: 03/31/2015

Next Scheduled EDR Contact: 07/13/2015 Data Release Frequency: Quarterly

Federal RCRA non-CORRACTS TSD facilities list

RCRA-TSDF: RCRA - Treatment, Storage and Disposal

RCRAInfo is EPA's comprehensive information system, providing access to data supporting the Resource Conservation and Recovery Act (RCRA) of 1976 and the Hazardous and Solid Waste Amendments (HSWA) of 1984. The database includes selective information on sites which generate, transport, store, treat and/or dispose of hazardous waste as defined by the Resource Conservation and Recovery Act (RCRA). Transporters are individuals or entities that move hazardous waste from the generator offsite to a facility that can recycle, treat, store, or dispose of the waste. TSDFs treat, store, or dispose of the waste.

Date of Government Version: 12/09/2014 Date Data Arrived at EDR: 12/29/2014 Date Made Active in Reports: 01/29/2015

Number of Days to Update: 31

Source: Environmental Protection Agency

Telephone: (404) 562-8651 Last EDR Contact: 03/31/2015

Next Scheduled EDR Contact: 07/13/2015 Data Release Frequency: Quarterly

Federal RCRA generators list

RCRA-LQG: RCRA - Large Quantity Generators

RCRAInfo is EPA's comprehensive information system, providing access to data supporting the Resource Conservation and Recovery Act (RCRA) of 1976 and the Hazardous and Solid Waste Amendments (HSWA) of 1984. The database includes selective information on sites which generate, transport, store, treat and/or dispose of hazardous waste as defined by the Resource Conservation and Recovery Act (RCRA). Large quantity generators (LQGs) generate over 1,000 kilograms (kg) of hazardous waste, or over 1 kg of acutely hazardous waste per month.

Date of Government Version: 12/09/2014 Date Data Arrived at EDR: 12/29/2014 Date Made Active in Reports: 01/29/2015

Number of Days to Update: 31

Source: Environmental Protection Agency

Telephone: (404) 562-8651 Last EDR Contact: 03/31/2015

Next Scheduled EDR Contact: 07/13/2015 Data Release Frequency: Quarterly

RCRA-SQG: RCRA - Small Quantity Generators

RCRAInfo is EPA's comprehensive information system, providing access to data supporting the Resource Conservation and Recovery Act (RCRA) of 1976 and the Hazardous and Solid Waste Amendments (HSWA) of 1984. The database includes selective information on sites which generate, transport, store, treat and/or dispose of hazardous waste as defined by the Resource Conservation and Recovery Act (RCRA). Small quantity generators (SQGs) generate between 100 kg and 1,000 kg of hazardous waste per month.

Date of Government Version: 12/09/2014 Date Data Arrived at EDR: 12/29/2014 Date Made Active in Reports: 01/29/2015

Number of Days to Update: 31

Source: Environmental Protection Agency

Telephone: (404) 562-8651 Last EDR Contact: 03/31/2015

Next Scheduled EDR Contact: 07/13/2015 Data Release Frequency: Quarterly

RCRA-CESQG: RCRA - Conditionally Exempt Small Quantity Generators

RCRAInfo is EPA's comprehensive information system, providing access to data supporting the Resource Conservation and Recovery Act (RCRA) of 1976 and the Hazardous and Solid Waste Amendments (HSWA) of 1984. The database includes selective information on sites which generate, transport, store, treat and/or dispose of hazardous waste as defined by the Resource Conservation and Recovery Act (RCRA). Conditionally exempt small quantity generators (CESQGs) generate less than 100 kg of hazardous waste, or less than 1 kg of acutely hazardous waste per month.

Date of Government Version: 12/09/2014 Date Data Arrived at EDR: 12/29/2014 Date Made Active in Reports: 01/29/2015

Number of Days to Update: 31

Source: Environmental Protection Agency

Telephone: (404) 562-8651 Last EDR Contact: 03/31/2015

Next Scheduled EDR Contact: 07/13/2015 Data Release Frequency: Varies

Federal institutional controls / engineering controls registries

US ENG CONTROLS: Engineering Controls Sites List

A listing of sites with engineering controls in place. Engineering controls include various forms of caps, building foundations, liners, and treatment methods to create pathway elimination for regulated substances to enter environmental media or effect human health.

Date of Government Version: 03/16/2015 Date Data Arrived at EDR: 03/17/2015 Date Made Active in Reports: 06/02/2015

Number of Days to Update: 77

Source: Environmental Protection Agency

Telephone: 703-603-0695 Last EDR Contact: 06/01/2015

Next Scheduled EDR Contact: 09/14/2015 Data Release Frequency: Varies

US INST CONTROL: Sites with Institutional Controls

A listing of sites with institutional controls in place. Institutional controls include administrative measures, such as groundwater use restrictions, construction restrictions, property use restrictions, and post remediation care requirements intended to prevent exposure to contaminants remaining on site. Deed restrictions are generally required as part of the institutional controls.

Date of Government Version: 03/16/2015 Date Data Arrived at EDR: 03/17/2015 Date Made Active in Reports: 06/02/2015

Number of Days to Update: 77

Source: Environmental Protection Agency

Telephone: 703-603-0695 Last EDR Contact: 06/01/2015

Next Scheduled EDR Contact: 09/14/2015 Data Release Frequency: Varies

LUCIS: Land Use Control Information System

LUCIS contains records of land use control information pertaining to the former Navy Base Realignment and Closure properties.

Date of Government Version: 12/03/2014 Date Data Arrived at EDR: 12/12/2014 Date Made Active in Reports: 01/29/2015

Number of Days to Update: 48

Source: Department of the Navy Telephone: 843-820-7326 Last EDR Contact: 05/18/2015

Next Scheduled EDR Contact: 08/31/2015 Data Release Frequency: Varies

Federal ERNS list

ERNS: Emergency Response Notification System

Emergency Response Notification System. ERNS records and stores information on reported releases of oil and hazardous substances.

Date of Government Version: 03/30/2015 Date Data Arrived at EDR: 03/31/2015 Date Made Active in Reports: 06/02/2015

Number of Days to Update: 63

Source: National Response Center, United States Coast Guard

Telephone: 202-267-2180 Last EDR Contact: 03/31/2015

Next Scheduled EDR Contact: 07/13/2015 Data Release Frequency: Annually

State- and tribal - equivalent NPL

SHWS: Promulgated Sites

"Inactive hazardous substance sites that constitute an imminent, substantial danger" is an inactive hazardous substance site where there is a threat of danger to the public health, safety, or environment which is both real and presently existing. Such situations may include, but are not limited to one or more of the following: an immediate action is necessary to minimize an ongoing threat to the public health or pollution of the environment, an inactive hazardous substance site where there is an active release, where direct access to the hazardous substance is not controlled, or where incompatible hazardous substances are found in close proximity. Also known as Promulgated Sites List.

Date of Government Version: 02/11/2015 Date Data Arrived at EDR: 04/08/2015 Date Made Active in Reports: 04/24/2015

Number of Days to Update: 16

Source: Department of Environment & Conservation

Telephone: 615-532-0900 Last EDR Contact: 04/06/2015

Next Scheduled EDR Contact: 07/20/2015 Data Release Frequency: Semi-Annually

State and tribal landfill and/or solid waste disposal site lists

SWF/LF: Solid Waste Disposal Facilities

Solid Waste Facilities/Landfill Sites. SWF/LF type records typically contain an inventory of solid waste disposal facilities or landfills in a particular state. Depending on the state, these may be active or inactive facilities or open dumps that failed to meet RCRA Subtitle D Section 4004 criteria for solid waste landfills or disposal sites

Date of Government Version: 03/16/2015 Date Data Arrived at EDR: 03/19/2015 Date Made Active in Reports: 03/31/2015

Number of Days to Update: 12

Source: Department of Environment and Conservation

Telephone: 615-532-0804 Last EDR Contact: 03/19/2015

Next Scheduled EDR Contact: 06/29/2015 Data Release Frequency: Annually

State and tribal leaking storage tank lists

LUST: Fund Eligible Leaking Underground Storage Tank Sites
A listing of leaking underground storage tank site locations.

Date of Government Version: 02/11/2015 Date Data Arrived at EDR: 02/19/2015 Date Made Active in Reports: 03/06/2015

Number of Days to Update: 15

Source: Department of Environment and Conservation

Telephone: 615-532-0945 Last EDR Contact: 05/21/2015

Next Scheduled EDR Contact: 08/31/2015 Data Release Frequency: Quarterly

LUST TRUST: LUST TRUST Fund Database

This list contains information on sites that had accidental releases of petroleum and are eligible for reimbursement from the TN Petroleum UST Fund.

Date of Government Version: 02/11/2015 Date Data Arrived at EDR: 02/19/2015 Date Made Active in Reports: 03/10/2015

Number of Days to Update: 19

Source: Department of Environment & Conservation

Telephone: 615-532-0971 Last EDR Contact: 05/21/2015

Next Scheduled EDR Contact: 08/31/2015 Data Release Frequency: Varies

HIST_LUST CO: Leaking Underground Storage Tanks Sites

A listing of leaking underground storage tank site locations from the Columbia Field Office. The listing is no longer updated.

Date of Government Version: 10/18/1994 Date Data Arrived at EDR: 10/24/1994 Date Made Active in Reports: 12/30/1994

Number of Days to Update: 67

Source: Department of Environmental Conservation, Columbia Field Office

Telephone: 931-380-3371 Last EDR Contact: 06/29/2009

Next Scheduled EDR Contact: 09/28/2009 Data Release Frequency: No Update Planned

INDIAN LUST R6: Leaking Underground Storage Tanks on Indian Land

LUSTs on Indian land in New Mexico and Oklahoma.

Date of Government Version: 01/23/2015 Date Data Arrived at EDR: 02/10/2015 Date Made Active in Reports: 03/13/2015

Number of Days to Update: 31

Source: EPA Region 6 Telephone: 214-665-6597 Last EDR Contact: 01/26/2015

Next Scheduled EDR Contact: 05/11/2015 Data Release Frequency: Varies

INDIAN LUST R5: Leaking Underground Storage Tanks on Indian Land

Leaking underground storage tanks located on Indian Land in Michigan, Minnesota and Wisconsin.

Date of Government Version: 01/30/2015 Date Data Arrived at EDR: 02/05/2015 Date Made Active in Reports: 03/09/2015

Number of Days to Update: 32

Source: EPA, Region 5 Telephone: 312-886-7439 Last EDR Contact: 04/27/2015

Next Scheduled EDR Contact: 08/10/2015 Data Release Frequency: Varies

INDIAN LUST R10: Leaking Underground Storage Tanks on Indian Land LUSTs on Indian land in Alaska, Idaho, Oregon and Washington.

Date of Government Version: 02/03/2015 Date Data Arrived at EDR: 02/12/2015 Date Made Active in Reports: 03/13/2015

Number of Days to Update: 29

Source: EPA Region 10 Telephone: 206-553-2857 Last EDR Contact: 04/27/2015

Next Scheduled EDR Contact: 08/10/2015 Data Release Frequency: Quarterly

INDIAN LUST R9: Leaking Underground Storage Tanks on Indian Land LUSTs on Indian land in Arizona, California, New Mexico and Nevada

Date of Government Version: 01/08/2015 Date Data Arrived at EDR: 01/08/2015 Date Made Active in Reports: 02/09/2015

Number of Days to Update: 32

Source: Environmental Protection Agency

Telephone: 415-972-3372 Last EDR Contact: 01/08/2015

Next Scheduled EDR Contact: 05/11/2015 Data Release Frequency: Quarterly

INDIAN LUST R8: Leaking Underground Storage Tanks on Indian Land

LUSTs on Indian land in Colorado, Montana, North Dakota, South Dakota, Utah and Wyoming.

Date of Government Version: 01/28/2015 Date Data Arrived at EDR: 01/30/2015 Date Made Active in Reports: 03/13/2015

Number of Days to Update: 42

Source: EPA Region 8 Telephone: 303-312-6271 Last EDR Contact: 04/27/2015

Next Scheduled EDR Contact: 08/10/2015 Data Release Frequency: Quarterly

INDIAN LUST R7: Leaking Underground Storage Tanks on Indian Land LUSTs on Indian land in Iowa, Kansas, and Nebraska

Date of Government Version: 09/23/2014

Date Data Arrived at EDR: 11/25/2014
Date Made Active in Reports: 01/29/2015

Number of Days to Update: 65

Source: EPA Region 7 Telephone: 913-551-7003 Last EDR Contact: 04/27/2015

Next Scheduled EDR Contact: 08/10/2015 Data Release Frequency: Varies

INDIAN LUST R4: Leaking Underground Storage Tanks on Indian Land LUSTs on Indian land in Florida, Mississippi and North Carolina.

Date of Government Version: 09/30/2014 Date Data Arrived at EDR: 03/03/2015 Date Made Active in Reports: 03/13/2015

Number of Days to Update: 10

Source: EPA Region 4 Telephone: 404-562-8677 Last EDR Contact: 04/27/2015

Next Scheduled EDR Contact: 08/10/2015 Data Release Frequency: Semi-Annually

INDIAN LUST R1: Leaking Underground Storage Tanks on Indian Land
A listing of leaking underground storage tank locations on Indian Land.

Date of Government Version: 02/01/2013 Date Data Arrived at EDR: 05/01/2013 Date Made Active in Reports: 11/01/2013

Number of Days to Update: 184

Source: EPA Region 1 Telephone: 617-918-1313 Last EDR Contact: 04/03/2015

Next Scheduled EDR Contact: 08/10/2015 Data Release Frequency: Varies

State and tribal registered storage tank lists

UST: Facility and Tank Report

Registered Underground Storage Tanks. UST's are regulated under Subtitle I of the Resource Conservation and Recovery Act (RCRA) and must be registered with the state department responsible for administering the UST program. Available information varies by state program.

Date of Government Version: 02/11/2015 Date Data Arrived at EDR: 02/19/2015 Date Made Active in Reports: 03/06/2015

Number of Days to Update: 15

Source: Department of Environment and Conservation

Telephone: 615-532-0945 Last EDR Contact: 05/21/2015

Next Scheduled EDR Contact: 08/31/2015 Data Release Frequency: Quarterly

AST: Aboveground Storage Tanks

Registered Aboveground Storage Tanks.

Date of Government Version: 10/01/1999 Date Data Arrived at EDR: 10/12/1999 Date Made Active in Reports: 11/05/1999

Number of Days to Update: 24

Source: Department of Environment and Conservation

Telephone: 615-532-0965 Last EDR Contact: 04/27/2015

Next Scheduled EDR Contact: 08/10/2015 Data Release Frequency: No Update Planned

INDIAN UST R9: Underground Storage Tanks on Indian Land

The Indian Underground Storage Tank (UST) database provides information about underground storage tanks on Indian lead in EDA Region 9 (Arizona, California, Housei, Noveda, the Regific Islands, and Tribal Nationa)

land in EPA Region 9 (Arizona, California, Hawaii, Nevada, the Pacific Islands, and Tribal Nations).

Date of Government Version: 12/14/2014 Date Data Arrived at EDR: 02/13/2015 Date Made Active in Reports: 03/13/2015

Number of Days to Update: 28

Source: EPA Region 9 Telephone: 415-972-3368 Last EDR Contact: 01/26/2015

Next Scheduled EDR Contact: 05/11/2015 Data Release Frequency: Quarterly

INDIAN UST R10: Underground Storage Tanks on Indian Land

The Indian Underground Storage Tank (UST) database provides information about underground storage tanks on Indian land in EPA Region 10 (Alaska, Idaho, Oregon, Washington, and Tribal Nations).

Date of Government Version: 02/03/2015 Date Data Arrived at EDR: 02/12/2015 Date Made Active in Reports: 03/13/2015

Number of Days to Update: 29

Source: EPA Region 10 Telephone: 206-553-2857 Last EDR Contact: 04/27/2015

Next Scheduled EDR Contact: 08/10/2015 Data Release Frequency: Quarterly

INDIAN UST R8: Underground Storage Tanks on Indian Land

The Indian Underground Storage Tank (UST) database provides information about underground storage tanks on Indian land in EPA Region 8 (Colorado, Montana, North Dakota, South Dakota, Utah, Wyoming and 27 Tribal Nations).

Date of Government Version: 01/29/2015 Date Data Arrived at EDR: 01/30/2015 Date Made Active in Reports: 03/13/2015

Number of Days to Update: 42

Source: EPA Region 8 Telephone: 303-312-6137 Last EDR Contact: 04/27/2015

Next Scheduled EDR Contact: 08/10/2015 Data Release Frequency: Quarterly

INDIAN UST R6: Underground Storage Tanks on Indian Land

The Indian Underground Storage Tank (UST) database provides information about underground storage tanks on Indian land in EPA Region 6 (Louisiana, Arkansas, Oklahoma, New Mexico, Texas and 65 Tribes).

Date of Government Version: 01/23/2015 Date Data Arrived at EDR: 02/13/2015 Date Made Active in Reports: 03/13/2015

Number of Days to Update: 28

Source: EPA Region 6 Telephone: 214-665-7591 Last EDR Contact: 01/26/2015

Next Scheduled EDR Contact: 05/11/2015 Data Release Frequency: Semi-Annually

INDIAN UST R5: Underground Storage Tanks on Indian Land

The Indian Underground Storage Tank (UST) database provides information about underground storage tanks on Indian land in EPA Region 5 (Michigan, Minnesota and Wisconsin and Tribal Nations).

Date of Government Version: 01/30/2015 Date Data Arrived at EDR: 02/05/2015 Date Made Active in Reports: 03/13/2015

Number of Days to Update: 36

Source: EPA Region 5 Telephone: 312-886-6136 Last EDR Contact: 04/27/2015

Next Scheduled EDR Contact: 08/10/2015 Data Release Frequency: Varies

INDIAN UST R7: Underground Storage Tanks on Indian Land

The Indian Underground Storage Tank (UST) database provides information about underground storage tanks on Indian land in EPA Region 7 (Iowa, Kansas, Missouri, Nebraska, and 9 Tribal Nations).

Date of Government Version: 09/23/2014 Date Data Arrived at EDR: 11/25/2014 Date Made Active in Reports: 01/29/2015

Number of Days to Update: 65

Source: EPA Region 7 Telephone: 913-551-7003 Last EDR Contact: 04/27/2015

Next Scheduled EDR Contact: 08/10/2015 Data Release Frequency: Varies

INDIAN UST R1: Underground Storage Tanks on Indian Land

The Indian Underground Storage Tank (UST) database provides information about underground storage tanks on Indian land in EPA Region 1 (Connecticut, Maine, Massachusetts, New Hampshire, Rhode Island, Vermont and ten Tribal Nations).

Date of Government Version: 02/01/2013

Date Data Arrived at EDR: 05/01/2013
Date Made Active in Reports: 01/27/2014

Number of Days to Update: 271

Source: EPA, Region 1 Telephone: 617-918-1313 Last EDR Contact: 04/28/2015

Next Scheduled EDR Contact: 08/10/2015 Data Release Frequency: Varies

INDIAN UST R4: Underground Storage Tanks on Indian Land

The Indian Underground Storage Tank (UST) database provides information about underground storage tanks on Indian land in EPA Region 4 (Alabama, Florida, Georgia, Kentucky, Mississippi, North Carolina, South Carolina, Tennessee and Tribal Nations)

Date of Government Version: 09/30/2014 Date Data Arrived at EDR: 03/03/2015 Date Made Active in Reports: 03/13/2015

Number of Days to Update: 10

Source: EPA Region 4 Telephone: 404-562-9424 Last EDR Contact: 04/27/2015

Next Scheduled EDR Contact: 08/10/2015 Data Release Frequency: Semi-Annually

FEMA UST: Underground Storage Tank Listing

A listing of all FEMA owned underground storage tanks.

Date of Government Version: 01/01/2010 Date Data Arrived at EDR: 02/16/2010 Date Made Active in Reports: 04/12/2010

Number of Days to Update: 55

Source: FEMA

Telephone: 202-646-5797 Last EDR Contact: 04/13/2015

Next Scheduled EDR Contact: 07/27/2015 Data Release Frequency: Varies

State and tribal institutional control / engineering control registries

ENG CONTROLS: Engineering Control Sites Sites that have engineering controls.

Date of Government Version: 02/18/2015 Date Data Arrived at EDR: 02/20/2015 Date Made Active in Reports: 03/06/2015

Number of Days to Update: 14

Source: Department of Environment & Conservation

Telephone: 615-532-0900 Last EDR Contact: 05/18/2015

Next Scheduled EDR Contact: 08/31/2015 Data Release Frequency: Varies

INST CONTROL: Institutional Control Sites Sites that have institutional controls.

Date of Government Version: 02/18/2015 Date Data Arrived at EDR: 02/20/2015 Date Made Active in Reports: 03/06/2015

Number of Days to Update: 14

Source: Department of Environment & Conservation

Telephone: 615-532-0900 Last EDR Contact: 05/18/2015

Next Scheduled EDR Contact: 08/31/2015 Data Release Frequency: Varies

State and tribal voluntary cleanup sites

VCP: Voluntary Cleanup, Oversight and Assistance Program Sites

The Voluntary Cleanup Oversight and Assistance Program (VOAP) offers people the opportunity to work proactively with state government to address necessary cleanup of a property to return it to productive use. In return for their efforts, participants can receive a No Further Action letter and a release of liability for areas where investigation and cleanup is conducted. The program is open to everyone with an interest in addressing contamination at a site.

Date of Government Version: 04/06/2015 Date Data Arrived at EDR: 04/08/2015 Date Made Active in Reports: 04/24/2015

Number of Days to Update: 16

Source: Department of Environmental & Conservation

Telephone: 615-532-0912 Last EDR Contact: 04/06/2015

Next Scheduled EDR Contact: 07/20/2015 Data Release Frequency: Varies

INDIAN VCP R7: Voluntary Cleanup Priority Lisitng

A listing of voluntary cleanup priority sites located on Indian Land located in Region 7.

Date of Government Version: 03/20/2008 Date Data Arrived at EDR: 04/22/2008 Date Made Active in Reports: 05/19/2008

Number of Days to Update: 27

Source: EPA, Region 7 Telephone: 913-551-7365 Last EDR Contact: 04/20/2009

Next Scheduled EDR Contact: 07/20/2009 Data Release Frequency: Varies

SRP: State Remediation Program List

The State Remediation Program (SRP) was established in 1994 within the Division of Solid Waste Management for the purpose of providing owners, prospective purchasers and other interested parties the means to voluntarily investigate, clean up or monitor contaminated sites not regulated under RCRA, CERCLA or the Tennessee Division of Underground Tanks (UST).

Date of Government Version: 05/04/2015 Date Data Arrived at EDR: 05/07/2015 Date Made Active in Reports: 05/19/2015

Number of Days to Update: 12

Source: Department of Environemtn & Conservation

Telephone: 615-532-0853 Last EDR Contact: 05/04/2015

Next Scheduled EDR Contact: 08/17/2015 Data Release Frequency: Varies

INDIAN VCP R1: Voluntary Cleanup Priority Listing

A listing of voluntary cleanup priority sites located on Indian Land located in Region 1.

Date of Government Version: 09/29/2014 Date Data Arrived at EDR: 10/01/2014 Date Made Active in Reports: 11/06/2014

Number of Days to Update: 36

Source: EPA, Region 1 Telephone: 617-918-1102 Last EDR Contact: 04/02/2015

Next Scheduled EDR Contact: 07/13/2015 Data Release Frequency: Varies

State and tribal Brownfields sites

BROWNFIELDS: Superfund VOAP Listing

Brownfields sites included on the Superfund Voluntary Cleanup, Oversight & Assistance Program listing.

Date of Government Version: 04/06/2015 Date Data Arrived at EDR: 04/08/2015 Date Made Active in Reports: 04/24/2015

Number of Days to Update: 16

Source: Department of Environment & Conservation

Telephone: 615-532-0912 Last EDR Contact: 04/06/2015

Next Scheduled EDR Contact: 07/20/2015 Data Release Frequency: Varies

ADDITIONAL ENVIRONMENTAL RECORDS

Local Brownfield lists

US BROWNFIELDS: A Listing of Brownfields Sites

Brownfields are real property, the expansion, redevelopment, or reuse of which may be complicated by the presence or potential presence of a hazardous substance, pollutant, or contaminant. Cleaning up and reinvesting in these properties takes development pressures off of undeveloped, open land, and both improves and protects the environment. Assessment, Cleanup and Redevelopment Exchange System (ACRES) stores information reported by EPA Brownfields grant recipients on brownfields properties assessed or cleaned up with grant funding as well as information on Targeted Brownfields Assessments performed by EPA Regions. A listing of ACRES Brownfield sites is obtained from Cleanups in My Community. Cleanups in My Community provides information on Brownfields properties for which information is reported back to EPA, as well as areas served by Brownfields grant programs.

Date of Government Version: 03/23/2015 Date Data Arrived at EDR: 03/24/2015 Date Made Active in Reports: 06/02/2015

Number of Days to Update: 70

Source: Environmental Protection Agency Telephone: 202-566-2777

Last EDR Contact: 03/24/2015

Next Scheduled EDR Contact: 07/06/2015 Data Release Frequency: Semi-Annually

Local Lists of Landfill / Solid Waste Disposal Sites

DEBRIS REGION 9: Torres Martinez Reservation Illegal Dump Site Locations

A listing of illegal dump sites location on the Torres Martinez Indian Reservation located in eastern Riverside County and northern Imperial County, California.

Date of Government Version: 01/12/2009 Date Data Arrived at EDR: 05/07/2009 Date Made Active in Reports: 09/21/2009

Number of Days to Update: 137

Source: EPA, Region 9 Telephone: 415-947-4219 Last EDR Contact: 04/23/2015

Next Scheduled EDR Contact: 08/10/2015
Data Release Frequency: No Update Planned

ODI: Open Dump Inventory

An open dump is defined as a disposal facility that does not comply with one or more of the Part 257 or Part 258 Subtitle D Criteria.

Date of Government Version: 06/30/1985
Date Data Arrived at EDR: 08/09/2004

Date Made Active in Reports: 09/17/2004 Number of Days to Update: 39 Source: Environmental Protection Agency

Telephone: 800-424-9346 Last EDR Contact: 06/09/2004 Next Scheduled EDR Contact: N/A

Data Release Frequency: No Update Planned

SWRCY: Recycling Facilities Listing
A listing of recycling facility locations.

Date of Government Version: 04/15/2015 Date Data Arrived at EDR: 04/17/2015 Date Made Active in Reports: 05/18/2015

Number of Days to Update: 31

Source: Department of Environment & Conservation

Telephone: 615-532-8657 Last EDR Contact: 04/10/2015

Next Scheduled EDR Contact: 07/27/2015 Data Release Frequency: Varies

INDIAN ODI: Report on the Status of Open Dumps on Indian Lands

Location of open dumps on Indian land.

Date of Government Version: 12/31/1998 Date Data Arrived at EDR: 12/03/2007 Date Made Active in Reports: 01/24/2008

Number of Days to Update: 52

Source: Environmental Protection Agency

Telephone: 703-308-8245 Last EDR Contact: 05/01/2015

Next Scheduled EDR Contact: 08/17/2015 Data Release Frequency: Varies

Local Lists of Hazardous waste / Contaminated Sites

US CDL: Clandestine Drug Labs

A listing of clandestine drug lab locations. The U.S. Department of Justice ("the Department") provides this web site as a public service. It contains addresses of some locations where law enforcement agencies reported they found chemicals or other items that indicated the presence of either clandestine drug laboratories or dumpsites. In most cases, the source of the entries is not the Department, and the Department has not verified the entry and does not guarantee its accuracy. Members of the public must verify the accuracy of all entries by, for example, contacting local law enforcement and local health departments.

Date of Government Version: 02/25/2015 Date Data Arrived at EDR: 03/10/2015 Date Made Active in Reports: 03/25/2015

Number of Days to Update: 15

Source: Drug Enforcement Administration

Telephone: 202-307-1000 Last EDR Contact: 05/29/2015

Next Scheduled EDR Contact: 09/14/2015 Data Release Frequency: Quarterly

DEL SHWS: Deleted State Hazardous Waste Sites

A listing of sites removed from the Promulgated Sites Listing.

Date of Government Version: 12/09/2014 Date Data Arrived at EDR: 04/08/2015 Date Made Active in Reports: 04/24/2015

Number of Days to Update: 16

Source: Department of Environment & Conservation

Telephone: 615-532-0900 Last EDR Contact: 04/06/2015

Next Scheduled EDR Contact: 07/20/2015 Data Release Frequency: Varies

PRIORITY CLEANERS: DCERP Remediation Sites Listing

Drycleaner Environmental Response Program remediation sites.

Date of Government Version: 04/07/2015 Date Data Arrived at EDR: 04/20/2015 Date Made Active in Reports: 05/18/2015

Number of Days to Update: 28

Source: Department of Environment & Conservation

Telephone: 615-253-3876 Last EDR Contact: 04/16/2015

Next Scheduled EDR Contact: 08/03/2015 Data Release Frequency: Varies

CDL: Registry of Contaminated Properties

Pursuant to TCA 68212509 the following properties have been quarantined because of methamphetamine production, but have not been cleaned and certified within the 60day time frame allotted by the statute. These properties are hereby registered by the Tennessee Department of Environment and Conservation as unremediated methamphetamine sites. This is not a comprehensive list of quarantined properties. These are properties that TDEC has been notified as being quarantined, but have not been cleaned within the 60 day grace period. Other properties where methamphetamine production residues are a concern may not have been quarantined, may not have been reported to TDEC, or may not have passed the 60day grace

Date of Government Version: 04/06/2015 Date Data Arrived at EDR: 05/06/2015 Date Made Active in Reports: 05/18/2015

Number of Days to Update: 12

Source: Department of Environment & Conservation

Telephone: 615-532-0900 Last EDR Contact: 05/06/2015

Next Scheduled EDR Contact: 08/17/2015 Data Release Frequency: Varies

US HIST CDL: National Clandestine Laboratory Register

A listing of clandestine drug lab locations. The U.S. Department of Justice ("the Department") provides this web site as a public service. It contains addresses of some locations where law enforcement agencies reported they found chemicals or other items that indicated the presence of either clandestine drug laboratories or dumpsites. In most cases, the source of the entries is not the Department, and the Department has not verified the entry and does not guarantee its accuracy. Members of the public must verify the accuracy of all entries by, for example, contacting local law enforcement and local health departments.

Date of Government Version: 02/25/2015 Date Data Arrived at EDR: 03/10/2015 Date Made Active in Reports: 03/25/2015

Number of Days to Update: 15

Source: Drug Enforcement Administration

Telephone: 202-307-1000 Last EDR Contact: 05/29/2015

Next Scheduled EDR Contact: 09/14/2015 Data Release Frequency: No Update Planned

Local Lists of Registered Storage Tanks

HIST UST: Underground Storage Tank Database

This database is no longer updated by the agency. It contains records and detail fields that the current UST database does not.

Date of Government Version: 02/11/2015 Date Data Arrived at EDR: 02/19/2015 Date Made Active in Reports: 03/06/2015

Number of Days to Update: 15

Source: Department of Environment & Conservation

Telephone: 615-532-0945 Last EDR Contact: 05/21/2015

Next Scheduled EDR Contact: 08/31/2015 Data Release Frequency: No Update Planned

Local Land Records

LIENS 2: CERCLA Lien Information

A Federal CERCLA ('Superfund') lien can exist by operation of law at any site or property at which EPA has spent Superfund monies. These monies are spent to investigate and address releases and threatened releases of contamination. CERCLIS provides information as to the identity of these sites and properties.

Date of Government Version: 02/18/2014 Date Data Arrived at EDR: 03/18/2014 Date Made Active in Reports: 04/24/2014

Number of Days to Update: 37

Source: Environmental Protection Agency

Telephone: 202-564-6023 Last EDR Contact: 04/27/2015

Next Scheduled EDR Contact: 08/10/2015 Data Release Frequency: Varies

LIENS: Liens Information

A listing of sites with environmental liens information.

Date of Government Version: 03/10/2015 Date Data Arrived at EDR: 04/07/2015 Date Made Active in Reports: 04/30/2015

Number of Days to Update: 23

Source: Department of Environment & Conservation

Telephone: 615-532-0900 Last EDR Contact: 04/06/2015

Next Scheduled EDR Contact: 07/20/2015 Data Release Frequency: Varies

Records of Emergency Release Reports

HMIRS: Hazardous Materials Information Reporting System

Hazardous Materials Incident Report System. HMIRS contains hazardous material spill incidents reported to DOT.

Date of Government Version: 12/29/2014 Date Data Arrived at EDR: 12/30/2014 Date Made Active in Reports: 03/09/2015

Number of Days to Update: 69

Source: U.S. Department of Transportation

Telephone: 202-366-4555 Last EDR Contact: 03/31/2015

Next Scheduled EDR Contact: 07/13/2015 Data Release Frequency: Annually

SPILLS: State Spills

A listing of spills locations.

Date of Government Version: 01/05/2015 Date Data Arrived at EDR: 01/06/2015 Date Made Active in Reports: 02/10/2015

Number of Days to Update: 35

Source: Department of Environment & Conservation

Telephone: 615-532-0109 Last EDR Contact: 04/16/2015

Next Scheduled EDR Contact: 07/20/2015 Data Release Frequency: Varies

Other Ascertainable Records

RCRA NonGen / NLR: RCRA - Non Generators / No Longer Regulated

RCRAInfo is EPA's comprehensive information system, providing access to data supporting the Resource Conservation and Recovery Act (RCRA) of 1976 and the Hazardous and Solid Waste Amendments (HSWA) of 1984. The database includes selective information on sites which generate, transport, store, treat and/or dispose of hazardous waste as defined by the Resource Conservation and Recovery Act (RCRA). Non-Generators do not presently generate hazardous waste.

Date of Government Version: 12/09/2014 Date Data Arrived at EDR: 12/29/2014 Date Made Active in Reports: 01/29/2015

Number of Days to Update: 31

Source: Environmental Protection Agency

Telephone: (404) 562-8651 Last EDR Contact: 03/31/2015

Next Scheduled EDR Contact: 07/13/2015 Data Release Frequency: Varies

DOT OPS: Incident and Accident Data

Department of Transporation, Office of Pipeline Safety Incident and Accident data.

Date of Government Version: 07/31/2012 Date Data Arrived at EDR: 08/07/2012 Date Made Active in Reports: 09/18/2012

Number of Days to Update: 42

Source: Department of Transporation, Office of Pipeline Safety

Telephone: 202-366-4595 Last EDR Contact: 05/05/2015

Next Scheduled EDR Contact: 08/17/2015 Data Release Frequency: Varies

DOD: Department of Defense Sites

This data set consists of federally owned or administered lands, administered by the Department of Defense, that have any area equal to or greater than 640 acres of the United States, Puerto Rico, and the U.S. Virgin Islands.

Date of Government Version: 12/31/2005 Date Data Arrived at EDR: 11/10/2006 Date Made Active in Reports: 01/11/2007

Number of Days to Update: 62

Source: USGS

Telephone: 888-275-8747 Last EDR Contact: 04/14/2015

Next Scheduled EDR Contact: 07/27/2015 Data Release Frequency: Semi-Annually

FUDS: Formerly Used Defense Sites

The listing includes locations of Formerly Used Defense Sites properties where the US Army Corps of Engineers is actively working or will take necessary cleanup actions.

Date of Government Version: 06/06/2014 Date Data Arrived at EDR: 09/10/2014 Date Made Active in Reports: 09/18/2014

Number of Days to Update: 8

Source: U.S. Army Corps of Engineers

Telephone: 202-528-4285 Last EDR Contact: 03/13/2015

Next Scheduled EDR Contact: 06/22/2015 Data Release Frequency: Varies

CONSENT: Superfund (CERCLA) Consent Decrees

Major legal settlements that establish responsibility and standards for cleanup at NPL (Superfund) sites. Released periodically by United States District Courts after settlement by parties to litigation matters.

Date of Government Version: 12/31/2014 Date Data Arrived at EDR: 04/17/2015 Date Made Active in Reports: 06/02/2015

Number of Days to Update: 46

Source: Department of Justice, Consent Decree Library

Telephone: Varies

Last EDR Contact: 03/30/2015

Next Scheduled EDR Contact: 07/13/2015 Data Release Frequency: Varies

ROD: Records Of Decision

Record of Decision. ROD documents mandate a permanent remedy at an NPL (Superfund) site containing technical and health information to aid in the cleanup.

Date of Government Version: 11/25/2013 Date Data Arrived at EDR: 12/12/2013 Date Made Active in Reports: 02/24/2014

Number of Days to Update: 74

Source: EPA

Telephone: 703-416-0223 Last EDR Contact: 03/10/2015

Next Scheduled EDR Contact: 06/22/2015 Data Release Frequency: Annually

UMTRA: Uranium Mill Tailings Sites

Uranium ore was mined by private companies for federal government use in national defense programs. When the mills shut down, large piles of the sand-like material (mill tailings) remain after uranium has been extracted from the ore. Levels of human exposure to radioactive materials from the piles are low; however, in some cases tailings were used as construction materials before the potential health hazards of the tailings were recognized.

Date of Government Version: 09/14/2010 Date Data Arrived at EDR: 10/07/2011 Date Made Active in Reports: 03/01/2012

Number of Days to Update: 146

Source: Department of Energy Telephone: 505-845-0011 Last EDR Contact: 05/26/2015

Next Scheduled EDR Contact: 09/07/2015 Data Release Frequency: Varies

US MINES: Mines Master Index File

Contains all mine identification numbers issued for mines active or opened since 1971. The data also includes violation information.

Date of Government Version: 12/30/2014 Date Data Arrived at EDR: 12/31/2014 Date Made Active in Reports: 01/29/2015

Number of Days to Update: 29

Source: Department of Labor, Mine Safety and Health Administration

Telephone: 303-231-5959 Last EDR Contact: 03/06/2015

Next Scheduled EDR Contact: 06/15/2015 Data Release Frequency: Semi-Annually

TRIS: Toxic Chemical Release Inventory System

Toxic Release Inventory System. TRIS identifies facilities which release toxic chemicals to the air, water and land in reportable quantities under SARA Title III Section 313.

Date of Government Version: 12/31/2013 Date Data Arrived at EDR: 02/12/2015 Date Made Active in Reports: 06/02/2015

Number of Days to Update: 110

Source: EPA

Telephone: 202-566-0250 Last EDR Contact: 01/29/2015

Next Scheduled EDR Contact: 06/08/2015 Data Release Frequency: Annually

TSCA: Toxic Substances Control Act

Toxic Substances Control Act. TSCA identifies manufacturers and importers of chemical substances included on the TSCA Chemical Substance Inventory list. It includes data on the production volume of these substances by plant site.

Date of Government Version: 12/31/2012 Date Data Arrived at EDR: 01/15/2015 Date Made Active in Reports: 01/29/2015

Number of Days to Update: 14

Source: EPA

Telephone: 202-260-5521 Last EDR Contact: 03/27/2015

Next Scheduled EDR Contact: 07/06/2015 Data Release Frequency: Every 4 Years

FTTS: FIFRA/ TSCA Tracking System - FIFRA (Federal Insecticide, Fungicide, & Rodenticide Act)/TSCA (Toxic Substances Control Act) FTTS tracks administrative cases and pesticide enforcement actions and compliance activities related to FIFRA, TSCA and EPCRA (Emergency Planning and Community Right-to-Know Act). To maintain currency, EDR contacts the Agency on a quarterly basis.

Date of Government Version: 04/09/2009 Date Data Arrived at EDR: 04/16/2009 Date Made Active in Reports: 05/11/2009

Number of Days to Update: 25

Source: EPA/Office of Prevention, Pesticides and Toxic Substances

Telephone: 202-566-1667 Last EDR Contact: 05/20/2015

Next Scheduled EDR Contact: 09/07/2015 Data Release Frequency: Quarterly

FTTS INSP: FIFRA/ TSCA Tracking System - FIFRA (Federal Insecticide, Fungicide, & Rodenticide Act)/TSCA (Toxic Substances Control Act) A listing of FIFRA/TSCA Tracking System (FTTS) inspections and enforcements.

Date of Government Version: 04/09/2009 Date Data Arrived at EDR: 04/16/2009 Date Made Active in Reports: 05/11/2009

Number of Days to Update: 25

Source: EPA

Telephone: 202-566-1667 Last EDR Contact: 05/20/2015

Next Scheduled EDR Contact: 09/07/2015 Data Release Frequency: Quarterly

HIST FTTS: FIFRA/TSCA Tracking System Administrative Case Listing

A complete administrative case listing from the FIFRA/TSCA Tracking System (FTTS) for all ten EPA regions. The information was obtained from the National Compliance Database (NCDB). NCDB supports the implementation of FIFRA (Federal Insecticide, Fungicide, and Rodenticide Act) and TSCA (Toxic Substances Control Act). Some EPA regions are now closing out records. Because of that, and the fact that some EPA regions are not providing EPA Headquarters with updated records, it was decided to create a HIST FTTS database. It included records that may not be included in the newer FTTS database updates. This database is no longer updated.

Date of Government Version: 10/19/2006 Date Data Arrived at EDR: 03/01/2007 Date Made Active in Reports: 04/10/2007

Number of Days to Update: 40

Source: Environmental Protection Agency

Telephone: 202-564-2501 Last EDR Contact: 12/17/2007

Next Scheduled EDR Contact: 03/17/2008 Data Release Frequency: No Update Planned

HIST FTTS INSP: FIFRA/TSCA Tracking System Inspection & Enforcement Case Listing

A complete inspection and enforcement case listing from the FIFRA/TSCA Tracking System (FTTS) for all ten EPA regions. The information was obtained from the National Compliance Database (NCDB). NCDB supports the implementation of FIFRA (Federal Insecticide, Fungicide, and Rodenticide Act) and TSCA (Toxic Substances Control Act). Some EPA regions are now closing out records. Because of that, and the fact that some EPA regions are not providing EPA Headquarters with updated records, it was decided to create a HIST FTTS database. It included records that may not be included in the newer FTTS database updates. This database is no longer updated.

Date of Government Version: 10/19/2006
Date Data Arrived at EDR: 03/01/2007
Date Made Active in Reports: 04/10/2007

Number of Days to Update: 40

Source: Environmental Protection Agency

Telephone: 202-564-2501 Last EDR Contact: 12/17/2008

Next Scheduled EDR Contact: 03/17/2008 Data Release Frequency: No Update Planned

SSTS: Section 7 Tracking Systems

Section 7 of the Federal Insecticide, Fungicide and Rodenticide Act, as amended (92 Stat. 829) requires all registered pesticide-producing establishments to submit a report to the Environmental Protection Agency by March 1st each year. Each establishment must report the types and amounts of pesticides, active ingredients and devices being produced, and those having been produced and sold or distributed in the past year.

Date of Government Version: 12/31/2009 Date Data Arrived at EDR: 12/10/2010 Date Made Active in Reports: 02/25/2011

Number of Days to Update: 77

Source: EPA

Telephone: 202-564-4203 Last EDR Contact: 04/10/2015

Next Scheduled EDR Contact: 08/10/2015 Data Release Frequency: Annually

ICIS: Integrated Compliance Information System

The Integrated Compliance Information System (ICIS) supports the information needs of the national enforcement and compliance program as well as the unique needs of the National Pollutant Discharge Elimination System (NPDES) program.

Date of Government Version: 01/23/2015 Date Data Arrived at EDR: 02/06/2015 Date Made Active in Reports: 03/09/2015

Number of Days to Update: 31

Source: Environmental Protection Agency

Telephone: 202-564-5088 Last EDR Contact: 04/09/2015

Next Scheduled EDR Contact: 07/27/2015 Data Release Frequency: Quarterly

PADS: PCB Activity Database System

PCB Activity Database. PADS Identifies generators, transporters, commercial storers and/or brokers and disposers of PCB's who are required to notify the EPA of such activities.

Date of Government Version: 07/01/2014 Date Data Arrived at EDR: 10/15/2014 Date Made Active in Reports: 11/17/2014

Number of Days to Update: 33

Source: EPA

Telephone: 202-566-0500 Last EDR Contact: 04/17/2015

Next Scheduled EDR Contact: 07/27/2015 Data Release Frequency: Annually

MLTS: Material Licensing Tracking System

MLTS is maintained by the Nuclear Regulatory Commission and contains a list of approximately 8,100 sites which possess or use radioactive materials and which are subject to NRC licensing requirements. To maintain currency, EDR contacts the Agency on a quarterly basis.

Date of Government Version: 12/29/2014 Date Data Arrived at EDR: 01/08/2015 Date Made Active in Reports: 01/29/2015

Number of Days to Update: 21

Source: Nuclear Regulatory Commission

Telephone: 301-415-7169 Last EDR Contact: 03/09/2015

Next Scheduled EDR Contact: 06/22/2015 Data Release Frequency: Quarterly

RADINFO: Radiation Information Database

The Radiation Information Database (RADINFO) contains information about facilities that are regulated by U.S. Environmental Protection Agency (EPA) regulations for radiation and radioactivity.

Date of Government Version: 02/27/2015 Date Data Arrived at EDR: 02/27/2015 Date Made Active in Reports: 03/25/2015

Number of Days to Update: 26

Source: Environmental Protection Agency

Telephone: 202-343-9775 Last EDR Contact: 04/09/2015

Next Scheduled EDR Contact: 07/20/2015 Data Release Frequency: Quarterly

FINDS: Facility Index System/Facility Registry System

Facility Index System. FINDS contains both facility information and 'pointers' to other sources that contain more detail. EDR includes the following FINDS databases in this report: PCS (Permit Compliance System), AIRS (Aerometric Information Retrieval System), DOCKET (Enforcement Docket used to manage and track information on civil judicial enforcement cases for all environmental statutes), FURS (Federal Underground Injection Control), C-DOCKET (Criminal Docket System used to track criminal enforcement actions for all environmental statutes), FFIS (Federal Facilities Information System), STATE (State Environmental Laws and Statutes), and PADS (PCB Activity Data System).

Date of Government Version: 01/18/2015 Date Data Arrived at EDR: 02/27/2015 Date Made Active in Reports: 03/25/2015

Number of Days to Update: 26

Source: EPA

Telephone: (404) 562-9900 Last EDR Contact: 03/09/2015

Next Scheduled EDR Contact: 06/22/2015 Data Release Frequency: Quarterly

RAATS: RCRA Administrative Action Tracking System

RCRA Administration Action Tracking System. RAATS contains records based on enforcement actions issued under RCRA pertaining to major violators and includes administrative and civil actions brought by the EPA. For administration actions after September 30, 1995, data entry in the RAATS database was discontinued. EPA will retain a copy of the database for historical records. It was necessary to terminate RAATS because a decrease in agency resources made it impossible to continue to update the information contained in the database.

Date of Government Version: 04/17/1995 Date Data Arrived at EDR: 07/03/1995 Date Made Active in Reports: 08/07/1995

Number of Days to Update: 35

Source: EPA

Telephone: 202-564-4104 Last EDR Contact: 06/02/2008

Next Scheduled EDR Contact: 09/01/2008 Data Release Frequency: No Update Planned

RMP: Risk Management Plans

When Congress passed the Clean Air Act Amendments of 1990, it required EPA to publish regulations and guidance for chemical accident prevention at facilities using extremely hazardous substances. The Risk Management Program Rule (RMP Rule) was written to implement Section 112(r) of these amendments. The rule, which built upon existing industry codes and standards, requires companies of all sizes that use certain flammable and toxic substances to develop a Risk Management Program, which includes a(n): Hazard assessment that details the potential effects of an accidental release, an accident history of the last five years, and an evaluation of worst-case and alternative accidental releases; Prevention program that includes safety precautions and maintenance, monitoring, and employee training measures; and Emergency response program that spells out emergency health care, employee training measures and procedures for informing the public and response agencies (e.g the fire department) should an accident occur.

Date of Government Version: 02/01/2015 Date Data Arrived at EDR: 02/13/2015 Date Made Active in Reports: 03/25/2015

Number of Days to Update: 40

Source: Environmental Protection Agency

Telephone: 202-564-8600 Last EDR Contact: 04/27/2015

Next Scheduled EDR Contact: 08/10/2015 Data Release Frequency: Varies

BRS: Biennial Reporting System

The Biennial Reporting System is a national system administered by the EPA that collects data on the generation and management of hazardous waste. BRS captures detailed data from two groups: Large Quantity Generators (LQG) and Treatment, Storage, and Disposal Facilities.

Date of Government Version: 12/31/2011 Date Data Arrived at EDR: 02/26/2013 Date Made Active in Reports: 04/19/2013

Number of Days to Update: 52

Source: EPA/NTIS Telephone: 800-424-9346 Last EDR Contact: 05/29/2015

Next Scheduled EDR Contact: 09/07/2015 Data Release Frequency: Biennially

DRYCLEANERS: Registered Facilities List

A list of all active registered drycleaner facilities, There may be some inactive facilities included.

Date of Government Version: 06/09/2014 Date Data Arrived at EDR: 07/25/2014 Date Made Active in Reports: 08/20/2014

Number of Days to Update: 26

Source: Dept. of Environment & Conservation

Telephone: 615-532-0900 Last EDR Contact: 04/23/2015

Next Scheduled EDR Contact: 08/03/2015 Data Release Frequency: Annually

NPDES: Permitted Facility Listing

A listing of permitted wastewater facilities.

Date of Government Version: 02/23/2015 Date Data Arrived at EDR: 02/24/2015 Date Made Active in Reports: 03/09/2015

Number of Days to Update: 13

Source: Department of Environment & Conservation

Telephone: 615-253-2245 Last EDR Contact: 05/29/2015

Next Scheduled EDR Contact: 09/07/2015 Data Release Frequency: Varies

AIRS: Listing of Permitted Sources

A listing of permitted sources issued by the Division of Air Pollution Control.

Date of Government Version: 02/23/2015 Date Data Arrived at EDR: 02/24/2015 Date Made Active in Reports: 03/06/2015

Number of Days to Update: 10

Source: Department of Environment & Conservation

Telephone: 615-532-0545 Last EDR Contact: 05/18/2015

Next Scheduled EDR Contact: 08/17/2015 Data Release Frequency: Varies

LEAD CERT: Lead Safe Housing Registry

A listing of Tennessee properties that have achieved a lead safe designation.

Date of Government Version: 03/25/2015 Date Data Arrived at EDR: 03/26/2015 Date Made Active in Reports: 04/06/2015

Number of Days to Update: 11

Source: Department of Environment & Conservation

Telephone: 615-532-8011 Last EDR Contact: 03/09/2015

Next Scheduled EDR Contact: 06/22/2015 Data Release Frequency: Quarterly

INDIAN RESERV: Indian Reservations

This map layer portrays Indian administered lands of the United States that have any area equal to or greater than 640 acres.

Date of Government Version: 12/31/2005 Date Data Arrived at EDR: 12/08/2006 Date Made Active in Reports: 01/11/2007

Number of Days to Update: 34

Source: USGS

Telephone: 202-208-3710 Last EDR Contact: 04/14/2015

Next Scheduled EDR Contact: 07/27/2015 Data Release Frequency: Semi-Annually

SCRD DRYCLEANERS: State Coalition for Remediation of Drycleaners Listing

The State Coalition for Remediation of Drycleaners was established in 1998, with support from the U.S. EPA Office of Superfund Remediation and Technology Innovation. It is comprised of representatives of states with established drycleaner remediation programs. Currently the member states are Alabama, Connecticut, Florida, Illinois, Kansas, Minnesota, Missouri, North Carolina, Oregon, South Carolina, Tennessee, Texas, and Wisconsin.

Date of Government Version: 03/07/2011 Date Data Arrived at EDR: 03/09/2011 Date Made Active in Reports: 05/02/2011

Number of Days to Update: 54

Source: Environmental Protection Agency

Telephone: 615-532-8599 Last EDR Contact: 05/21/2015

Next Scheduled EDR Contact: 08/31/2015 Data Release Frequency: Varies

LEAD SMELTER 2: Lead Smelter Sites

A list of several hundred sites in the U.S. where secondary lead smelting was done from 1931and 1964. These sites may pose a threat to public health through ingestion or inhalation of contaminated soil or dust

Date of Government Version: 04/05/2001 Date Data Arrived at EDR: 10/27/2010 Date Made Active in Reports: 12/02/2010

Number of Days to Update: 36

Source: American Journal of Public Health

Telephone: 703-305-6451 Last EDR Contact: 12/02/2009 Next Scheduled EDR Contact: N/A

Data Release Frequency: No Update Planned

LEAD SMELTER 1: Lead Smelter Sites

A listing of former lead smelter site locations.

Date of Government Version: 11/25/2014 Date Data Arrived at EDR: 11/26/2014 Date Made Active in Reports: 01/29/2015

Number of Days to Update: 64

Source: Environmental Protection Agency

Telephone: 703-603-8787 Last EDR Contact: 04/10/2015

Next Scheduled EDR Contact: 07/20/2015 Data Release Frequency: Varies

2020 COR ACTION: 2020 Corrective Action Program List

The EPA has set ambitious goals for the RCRA Corrective Action program by creating the 2020 Corrective Action Universe. This RCRA cleanup baseline includes facilities expected to need corrective action. The 2020 universe contains a wide variety of sites. Some properties are heavily contaminated while others were contaminated but have since been cleaned up. Still others have not been fully investigated yet, and may require little or no remediation. Inclusion in the 2020 Universe does not necessarily imply failure on the part of a facility to meet its RCRA obligations.

Date of Government Version: 04/22/2013 Date Data Arrived at EDR: 03/03/2015 Date Made Active in Reports: 03/09/2015

Number of Days to Update: 6

Source: Environmental Protection Agency

Telephone: 703-308-4044 Last EDR Contact: 05/14/2015

Next Scheduled EDR Contact: 08/24/2015 Data Release Frequency: Varies

PRP: Potentially Responsible Parties

A listing of verified Potentially Responsible Parties

Date of Government Version: 10/25/2013 Date Data Arrived at EDR: 10/17/2014 Date Made Active in Reports: 10/20/2014

Number of Days to Update: 3

Source: EPA

Telephone: 202-564-6023 Last EDR Contact: 05/14/2015

Next Scheduled EDR Contact: 08/24/2015 Data Release Frequency: Quarterly

EPA WATCH LIST: EPA WATCH LIST

EPA maintains a "Watch List" to facilitate dialogue between EPA, state and local environmental agencies on enforcement matters relating to facilities with alleged violations identified as either significant or high priority. Being on the Watch List does not mean that the facility has actually violated the law only that an investigation by EPA or a state or local environmental agency has led those organizations to allege that an unproven violation has in fact occurred. Being on the Watch List does not represent a higher level of concern regarding the alleged violations that were detected, but instead indicates cases requiring additional dialogue between EPA, state and local agencies - primarily because of the length of time the alleged violation has gone unaddressed or unresolved.

Date of Government Version: 08/30/2013 Date Data Arrived at EDR: 03/21/2014 Date Made Active in Reports: 06/17/2014

Number of Days to Update: 88

Source: Environmental Protection Agency

Telephone: 617-520-3000 Last EDR Contact: 05/07/2015

Next Scheduled EDR Contact: 08/24/2015 Data Release Frequency: Quarterly

PCB TRANSFORMER: PCB Transformer Registration Database

The database of PCB transformer registrations that includes all PCB registration submittals.

Date of Government Version: 02/01/2011 Date Data Arrived at EDR: 10/19/2011 Date Made Active in Reports: 01/10/2012

Number of Days to Update: 83

Source: Environmental Protection Agency

Telephone: 202-566-0517 Last EDR Contact: 05/01/2015

Next Scheduled EDR Contact: 08/10/2015 Data Release Frequency: Varies

COAL ASH EPA: Coal Combustion Residues Surface Impoundments List

A listing of coal combustion residues surface impoundments with high hazard potential ratings.

Date of Government Version: 07/01/2014 Date Data Arrived at EDR: 09/10/2014 Date Made Active in Reports: 10/20/2014

Number of Days to Update: 40

Source: Environmental Protection Agency

Telephone: N/A

Last EDR Contact: 03/13/2015

Next Scheduled EDR Contact: 06/22/2015 Data Release Frequency: Varies

US FIN ASSUR: Financial Assurance Information

All owners and operators of facilities that treat, store, or dispose of hazardous waste are required to provide proof that they will have sufficient funds to pay for the clean up, closure, and post-closure care of their facilities.

Date of Government Version: 03/09/2015 Date Data Arrived at EDR: 03/10/2015 Date Made Active in Reports: 03/25/2015

Number of Days to Update: 15

Source: Environmental Protection Agency

Telephone: 202-566-1917 Last EDR Contact: 05/14/2015

Next Scheduled EDR Contact: 08/31/2015 Data Release Frequency: Quarterly

US AIRS MINOR: Air Facility System Data A listing of minor source facilities.

Date of Government Version: 10/16/2014 Date Data Arrived at EDR: 10/31/2014 Date Made Active in Reports: 11/17/2014

Number of Days to Update: 17

Source: EPA

Telephone: 202-564-2496 Last EDR Contact: 03/30/2015

Next Scheduled EDR Contact: 07/13/2015 Data Release Frequency: Annually

US AIRS (AFS): Aerometric Information Retrieval System Facility Subsystem (AFS)

The database is a sub-system of Aerometric Information Retrieval System (AIRS). AFS contains compliance data on air pollution point sources regulated by the U.S. EPA and/or state and local air regulatory agencies. This information comes from source reports by various stationary sources of air pollution, such as electric power plants, steel mills, factories, and universities, and provides information about the air pollutants they produce. Action, air program, air program pollutant, and general level plant data. It is used to track emissions and compliance data from industrial plants.

Date of Government Version: 10/16/2014 Date Data Arrived at EDR: 10/31/2014 Date Made Active in Reports: 11/17/2014

Number of Days to Update: 17

Source: EPA

Telephone: 202-564-2496 Last EDR Contact: 03/30/2015

Next Scheduled EDR Contact: 07/13/2015 Data Release Frequency: Annually

COAL ASH DOE: Steam-Electric Plant Operation Data

A listing of power plants that store ash in surface ponds.

Date of Government Version: 12/31/2005 Date Data Arrived at EDR: 08/07/2009 Date Made Active in Reports: 10/22/2009

Number of Days to Update: 76

Source: Department of Energy Telephone: 202-586-8719 Last EDR Contact: 04/15/2015

Next Scheduled EDR Contact: 07/27/2015 Data Release Frequency: Varies

FEDLAND: Federal and Indian Lands

Federally and Indian administrated lands of the United States. Lands included are administrated by: Army Corps of Engineers, Bureau of Reclamation, National Wild and Scenic River, National Wildlife Refuge, Public Domain Land, Wilderness, Wilderness Study Area, Wildlife Management Area, Bureau of Indian Affairs, Bureau of Land Management, Department of Justice, Forest Service, Fish and Wildlife Service, National Park Service.

Date of Government Version: 12/31/2005 Date Data Arrived at EDR: 02/06/2006 Date Made Active in Reports: 01/11/2007

Number of Days to Update: 339

Source: U.S. Geological Survey Telephone: 888-275-8747 Last EDR Contact: 04/14/2015

Next Scheduled EDR Contact: 07/27/2015

Data Release Frequency: N/A

EDR HIGH RISK HISTORICAL RECORDS

EDR Exclusive Records

EDR MGP: EDR Proprietary Manufactured Gas Plants

The EDR Proprietary Manufactured Gas Plant Database includes records of coal gas plants (manufactured gas plants) compiled by EDR's researchers. Manufactured gas sites were used in the United States from the 1800's to 1950's to produce a gas that could be distributed and used as fuel. These plants used whale oil, rosin, coal, or a mixture of coal, oil, and water that also produced a significant amount of waste. Many of the byproducts of the gas production, such as coal tar (oily waste containing volatile and non-volatile chemicals), sludges, oils and other compounds are potentially hazardous to human health and the environment. The byproduct from this process was frequently disposed of directly at the plant site and can remain or spread slowly, serving as a continuous source of soil and groundwater contamination.

Date of Government Version: N/A
Date Data Arrived at EDR: N/A
Date Made Active in Reports: N/A
Number of Days to Update: N/A

Source: EDR, Inc. Telephone: N/A Last EDR Contact: N/A

Next Scheduled EDR Contact: N/A

Data Release Frequency: No Update Planned

EDR US Hist Auto Stat: EDR Exclusive Historic Gas Stations

EDR has searched selected national collections of business directories and has collected listings of potential gas station/filling station/service station sites that were available to EDR researchers. EDR's review was limited to those categories of sources that might, in EDR's opinion, include gas station/filling station/service station establishments. The categories reviewed included, but were not limited to gas, gas station, gasoline station, filling station, auto, automobile repair, auto service station, service station, etc. This database falls within a category of information EDR classifies as "High Risk Historical Records", or HRHR. EDR's HRHR effort presents unique and sometimes proprietary data about past sites and operations that typically create environmental concerns, but may not show up in current government records searches.

Date of Government Version: N/A Date Data Arrived at EDR: N/A Date Made Active in Reports: N/A Number of Days to Update: N/A Source: EDR, Inc. Telephone: N/A Last EDR Contact: N/A

Next Scheduled EDR Contact: N/A Data Release Frequency: Varies

EDR US Hist Cleaners: EDR Exclusive Historic Dry Cleaners

EDR has searched selected national collections of business directories and has collected listings of potential dry cleaner sites that were available to EDR researchers. EDR's review was limited to those categories of sources that might, in EDR's opinion, include dry cleaning establishments. The categories reviewed included, but were not limited to dry cleaners, cleaners, laundry, laundromat, cleaning/laundry, wash & dry etc. This database falls within a category of information EDR classifies as "High Risk Historical Records", or HRHR. EDR's HRHR effort presents unique and sometimes proprietary data about past sites and operations that typically create environmental concerns, but may not show up in current government records searches.

Date of Government Version: N/A Date Data Arrived at EDR: N/A Date Made Active in Reports: N/A Number of Days to Update: N/A Source: EDR, Inc.
Telephone: N/A
Last EDR Contact: N/A

Next Scheduled EDR Contact: N/A Data Release Frequency: Varies

EDR RECOVERED GOVERNMENT ARCHIVES

Exclusive Recovered Govt. Archives

RGA LF: Recovered Government Archive Solid Waste Facilities List

The EDR Recovered Government Archive Landfill database provides a list of landfills derived from historical databases and includes many records that no longer appear in current government lists. Compiled from Records formerly available from the Department of Environment and Conservation in Tennessee.

Date of Government Version: N/A
Date Data Arrived at EDR: 07/01/2013
Date Made Active in Reports: 01/15/2014
Number of Days to Update: 198

Telephone: N/A
Last EDR Contact: 06/01/2012
Next Scheduled EDR Contact: N/A
Data Release Frequency: Varies

Source: Department of Environment and Conservation

RGA LUST: Recovered Government Archive Leaking Underground Storage Tank

The EDR Recovered Government Archive Leaking Underground Storage Tank database provides a list of LUST incidents derived from historical databases and includes many records that no longer appear in current government lists. Compiled from Records formerly available from the Department of Environment and Conservation in Tennessee.

Date of Government Version: N/A
Date Data Arrived at EDR: 07/01/2013
Date Made Active in Reports: 01/03/2014
Number of Days to Update: 186

Source: Department of Environment and Conservation Telephone: N/A Last EDR Contact: 06/01/2012

Next Scheduled EDR Contact: N/A
Data Release Frequency: Varies

OTHER DATABASE(S)

Depending on the geographic area covered by this report, the data provided in these specialty databases may or may not be complete. For example, the existence of wetlands information data in a specific report does not mean that all wetlands in the area covered by the report are included. Moreover, the absence of any reported wetlands information does not necessarily mean that wetlands do not exist in the area covered by the report.

CT MANIFEST: Hazardous Waste Manifest Data

Facility and manifest data. Manifest is a document that lists and tracks hazardous waste from the generator through transporters to a tsd facility.

Date of Government Version: 07/30/2013 Date Data Arrived at EDR: 08/19/2013 Date Made Active in Reports: 10/03/2013

Number of Days to Update: 45

Source: Department of Energy & Environmental Protection

Telephone: 860-424-3375 Last EDR Contact: 05/18/2015

Next Scheduled EDR Contact: 08/31/2015 Data Release Frequency: No Update Planned

NY MANIFEST: Facility and Manifest Data

Manifest is a document that lists and tracks hazardous waste from the generator through transporters to a TSD facility.

Date of Government Version: 05/01/2015 Date Data Arrived at EDR: 05/06/2015 Date Made Active in Reports: 05/20/2015

Number of Days to Update: 14

Source: Department of Environmental Conservation

Telephone: 518-402-8651 Last EDR Contact: 05/06/2015

Next Scheduled EDR Contact: 08/17/2015 Data Release Frequency: Annually

PA MANIFEST: Manifest Information

Hazardous waste manifest information.

Date of Government Version: 12/31/2013 Date Data Arrived at EDR: 07/21/2014 Date Made Active in Reports: 08/25/2014

Number of Days to Update: 35

Source: Department of Environmental Protection

Telephone: 717-783-8990 Last EDR Contact: 04/16/2015

Next Scheduled EDR Contact: 08/03/2015 Data Release Frequency: Annually

RI MANIFEST: Manifest information

Hazardous waste manifest information

Date of Government Version: 12/31/2013 Date Data Arrived at EDR: 07/15/2014 Date Made Active in Reports: 08/13/2014

Number of Days to Update: 29

Source: Department of Environmental Management

Telephone: 401-222-2797 Last EDR Contact: 05/26/2015

Next Scheduled EDR Contact: 09/07/2015 Data Release Frequency: Annually

VT MANIFEST: Hazardous Waste Manifest Data Hazardous waste manifest information.

Date of Government Version: 12/22/2014 Date Data Arrived at EDR: 02/06/2015 Date Made Active in Reports: 02/27/2015

Number of Days to Update: 21

Source: Department of Environmental Conservation

Telephone: 802-241-3443 Last EDR Contact: 04/17/2015

Next Scheduled EDR Contact: 08/03/2015 Data Release Frequency: Annually

WI MANIFEST: Manifest Information

Hazardous waste manifest information.

Date of Government Version: 12/31/2014 Date Data Arrived at EDR: 03/19/2015 Date Made Active in Reports: 04/07/2015

Number of Days to Update: 19

Source: Department of Natural Resources

Telephone: N/A

Last EDR Contact: 03/13/2015

Next Scheduled EDR Contact: 06/29/2015 Data Release Frequency: Annually

Oil/Gas Pipelines: This data was obtained by EDR from the USGS in 1994. It is referred to by USGS as GeoData Digital Line Graphs from 1:100,000-Scale Maps. It was extracted from the transportation category including some oil, but primarily gas pipelines.

Sensitive Receptors: There are individuals deemed sensitive receptors due to their fragile immune systems and special sensitivity to environmental discharges. These sensitive receptors typically include the elderly, the sick, and children. While the location of all sensitive receptors cannot be determined, EDR indicates those buildings and facilities - schools, daycares, hospitals, medical centers, and nursing homes - where individuals who are sensitive receptors are likely to be located.

AHA Hospitals:

Source: American Hospital Association, Inc.

Telephone: 312-280-5991

The database includes a listing of hospitals based on the American Hospital Association's annual survey of hospitals.

Medical Centers: Provider of Services Listing

Source: Centers for Medicare & Medicaid Services

Telephone: 410-786-3000

A listing of hospitals with Medicare provider number, produced by Centers of Medicare & Medicaid Services,

a federal agency within the U.S. Department of Health and Human Services.

Nursing Homes

Source: National Institutes of Health

Telephone: 301-594-6248

Information on Medicare and Medicaid certified nursing homes in the United States.

Public Schools

Source: National Center for Education Statistics

Telephone: 202-502-7300

The National Center for Education Statistics' primary database on elementary

and secondary public education in the United States. It is a comprehensive, annual, national statistical database of all public elementary and secondary schools and school districts, which contains data that are

comparable across all states.

Private Schools

Source: National Center for Education Statistics

Telephone: 202-502-7300

The National Center for Education Statistics' primary database on private school locations in the United States.

Daycare Centers: Child Care Listing Source: Department Of Human Services

Telephone: 615-313-4778

Flood Zone Data: This data, available in select counties across the country, was obtained by EDR in 2003 & 2011 from the Federal Emergency Management Agency (FEMA). Data depicts 100-year and 500-year flood zones as defined by FEMA.

NWI: National Wetlands Inventory. This data, available in select counties across the country, was obtained by EDR in 2002, 2005 and 2010 from the U.S. Fish and Wildlife Service.

State Wetlands Data: Wetlands Inventory Source: Tennessee Spatial Data Server

Telephone: 931-528-6481

Scanned Digital USGS 7.5' Topographic Map (DRG)

Source: United States Geologic Survey

A digital raster graphic (DRG) is a scanned image of a U.S. Geological Survey topographic map. The map images are made by scanning published paper maps on high-resolution scanners. The raster image

is georeferenced and fit to the Universal Transverse Mercator (UTM) projection.

STREET AND ADDRESS INFORMATION

© 2010 Tele Atlas North America, Inc. All rights reserved. This material is proprietary and the subject of copyright protection and other intellectual property rights owned by or licensed to Tele Atlas North America, Inc. The use of this material is subject to the terms of a license agreement. You will be held liable for any unauthorized copying or disclosure of this material.

GEOCHECK®-PHYSICAL SETTING SOURCE ADDENDUM

TARGET PROPERTY ADDRESS

OLD SUPREME COURT BUILDING 617 CUMBERLAND AVENUE KNOXVILLE, TN 37902

TARGET PROPERTY COORDINATES

Latitude (North): 35.9614 - 35° 57' 41.04" Longitude (West): 83.9205 - 83° 55' 13.80"

Universal Tranverse Mercator: Zone 17 UTM X (Meters): 236612.1 UTM Y (Meters): 3983410.8

Elevation: 920 ft. above sea level

USGS TOPOGRAPHIC MAP

Target Property Map: 35083-H8 KNOXVILLE, TN

Most Recent Revision: 1978

EDR's GeoCheck Physical Setting Source Addendum is provided to assist the environmental professional in forming an opinion about the impact of potential contaminant migration.

Assessment of the impact of contaminant migration generally has two principal investigative components:

- 1. Groundwater flow direction, and
- 2. Groundwater flow velocity.

Groundwater flow direction may be impacted by surface topography, hydrology, hydrogeology, characteristics of the soil, and nearby wells. Groundwater flow velocity is generally impacted by the nature of the geologic strata.

GROUNDWATER FLOW DIRECTION INFORMATION

Groundwater flow direction for a particular site is best determined by a qualified environmental professional using site-specific well data. If such data is not reasonably ascertainable, it may be necessary to rely on other sources of information, such as surface topographic information, hydrologic information, hydrogeologic data collected on nearby properties, and regional groundwater flow information (from deep aquifers).

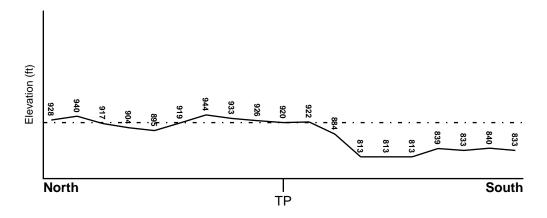
TOPOGRAPHIC INFORMATION

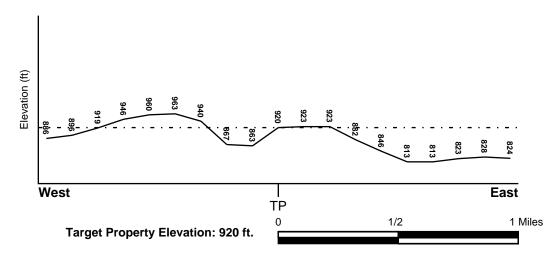
Surface topography may be indicative of the direction of surficial groundwater flow. This information can be used to assist the environmental professional in forming an opinion about the impact of nearby contaminated properties or, should contamination exist on the target property, what downgradient sites might be impacted.

TARGET PROPERTY TOPOGRAPHY

General Topographic Gradient: General SSW

SURROUNDING TOPOGRAPHY: ELEVATION PROFILES





Source: Topography has been determined from the USGS 7.5' Digital Elevation Model and should be evaluated on a relative (not an absolute) basis. Relative elevation information between sites of close proximity should be field verified.

HYDROLOGIC INFORMATION

Surface water can act as a hydrologic barrier to groundwater flow. Such hydrologic information can be used to assist the environmental professional in forming an opinion about the impact of nearby contaminated properties or, should contamination exist on the target property, what downgradient sites might be impacted.

Refer to the Physical Setting Source Map following this summary for hydrologic information (major waterways and bodies of water).

FEMA FLOOD ZONE

FEMA Flood Electronic Data

Target Property County KNOX, TN

YES - refer to the Overview Map and Detail Map

Flood Plain Panel at Target Property:

47093C - FEMA DFIRM Flood data

Additional Panels in search area:

Not Reported

NATIONAL WETLAND INVENTORY

NWI Electronic

NWI Quad at Target Property

Data Coverage

KNOXVILLE

YES - refer to the Overview Map and Detail Map

HYDROGEOLOGIC INFORMATION

Hydrogeologic information obtained by installation of wells on a specific site can often be an indicator of groundwater flow direction in the immediate area. Such hydrogeologic information can be used to assist the environmental professional in forming an opinion about the impact of nearby contaminated properties or, should contamination exist on the target property, what downgradient sites might be impacted.

AQUIFLOW®

Search Radius: 1.000 Mile.

EDR has developed the AQUIFLOW Information System to provide data on the general direction of groundwater flow at specific points. EDR has reviewed reports submitted by environmental professionals to regulatory authorities at select sites and has extracted the date of the report, groundwater flow direction as determined hydrogeologically, and the depth to water table.

LOCATION GENERAL DIRECTION

MAP ID FROM TP GROUNDWATER FLOW

1/2 / Mile FOR

E23 1/2 - 1 Mile ESE N E

For additional site information, refer to Physical Setting Source Map Findings.

GROUNDWATER FLOW VELOCITY INFORMATION

Groundwater flow velocity information for a particular site is best determined by a qualified environmental professional using site specific geologic and soil strata data. If such data are not reasonably ascertainable, it may be necessary to rely on other sources of information, including geologic age identification, rock stratigraphic unit and soil characteristics data collected on nearby properties and regional soil information. In general, contaminant plumes move more quickly through sandy-gravelly types of soils than silty-clayey types of soils.

GEOLOGIC INFORMATION IN GENERAL AREA OF TARGET PROPERTY

Geologic information can be used by the environmental professional in forming an opinion about the relative speed at which contaminant migration may be occurring.

ROCK STRATIGRAPHIC UNIT

GEOLOGIC AGE IDENTIFICATION

Era: Paleozoic Category: Stratified Sequence

System: Cambrian Series: Cambrian

Code: C (decoded above as Era, System & Series)

Geologic Age and Rock Stratigraphic Unit Source: P.G. Schruben, R.E. Arndt and W.J. Bawiec, Geology of the Conterminous U.S. at 1:2,500,000 Scale - a digital representation of the 1974 P.B. King and H.M. Beikman Map, USGS Digital Data Series DDS - 11 (1994).

DOMINANT SOIL COMPOSITION IN GENERAL AREA OF TARGET PROPERTY

The U.S. Department of Agriculture's (USDA) Soil Conservation Service (SCS) leads the National Cooperative Soil Survey (NCSS) and is responsible for collecting, storing, maintaining and distributing soil survey information for privately owned lands in the United States. A soil map in a soil survey is a representation of soil patterns in a landscape. Soil maps for STATSGO are compiled by generalizing more detailed (SSURGO) soil survey maps. The following information is based on Soil Conservation Service STATSGO data.

Soil Component Name: FULLERTON

Soil Surface Texture: cherty - silt loam

Hydrologic Group: Class B - Moderate infiltration rates. Deep and moderately deep,

moderately well and well drained soils with moderately coarse

textures.

Soil Drainage Class: Well drained. Soils have intermediate water holding capacity. Depth to

water table is more than 6 feet.

Hydric Status: Soil does not meet the requirements for a hydric soil.

Corrosion Potential - Uncoated Steel: HIGH

Depth to Bedrock Min: > 60 inches

Depth to Bedrock Max: > 60 inches

	Soil Layer Information								
	Bou	ındary		Classi	fication				
Layer	Upper Lower		Soil Texture Class	AASHTO Group Unified Soil		Permeability Rate (in/hr)	Soil Reaction (pH)		
1	0 inches	15 inches	cherty - silt loam	Granular materials (35 pct. or less passing No. 200), Silty, or Clayey Gravel and Sand.	COARSE-GRAINED SOILS, Gravels, Gravels with fines, Silty Gravel. COARSE-GRAINED SOILS, Gravels, Gravels with fines, Clayey Gravel.	Max: 2.00 Min: 0.60	Max: 5.50 Min: 4.50		
2	15 inches	19 inches	cherty - silty clay loam	Granular materials (35 pct. or less passing No. 200), Silty, or Clayey Gravel and Sand.	FINE-GRAINED SOILS, Silts and Clays (liquid limit less than 50%), Lean Clay	Max: 2.00 Min: 0.60	Max: 5.50 Min: 4.50		
3	19 inches	90 inches	cherty - clay	Granular materials (35 pct. or less passing No. 200), Silty, or Clayey Gravel and Sand.	FINE-GRAINED SOILS, Silts and Clays (liquid limit 50% or more), Elastic silt.	Max: 2.00 Min: 0.60	Max: 5.50 Min: 4.50		

OTHER SOIL TYPES IN AREA

Based on Soil Conservation Service STATSGO data, the following additional subordinant soil types may appear within the general area of target property.

Soil Surface Textures: silt loam

cherty - loam

Surficial Soil Types: silt loam

cherty - loam

Shallow Soil Types: No Other Soil Types

Deeper Soil Types: cherty - silty clay loam

very cherty - silty clay

clay

cherty - silt loam silty clay loam silt loam

LOCAL / REGIONAL WATER AGENCY RECORDS

EDR Local/Regional Water Agency records provide water well information to assist the environmental professional in assessing sources that may impact ground water flow direction, and in forming an opinion about the impact of contaminant migration on nearby drinking water wells.

WELL SEARCH DISTANCE INFORMATION

DATABASE SEARCH DISTANCE (miles)

Federal USGS 1.000

Federal FRDS PWS Nearest PWS within 1 mile

State Database 1.000

FEDERAL USGS WELL INFORMATION

LOCATION

MAP ID WELL ID FROM TP

No Wells Found

FEDERAL FRDS PUBLIC WATER SUPPLY SYSTEM INFORMATION

 MAP ID
 WELL ID
 FROM TP

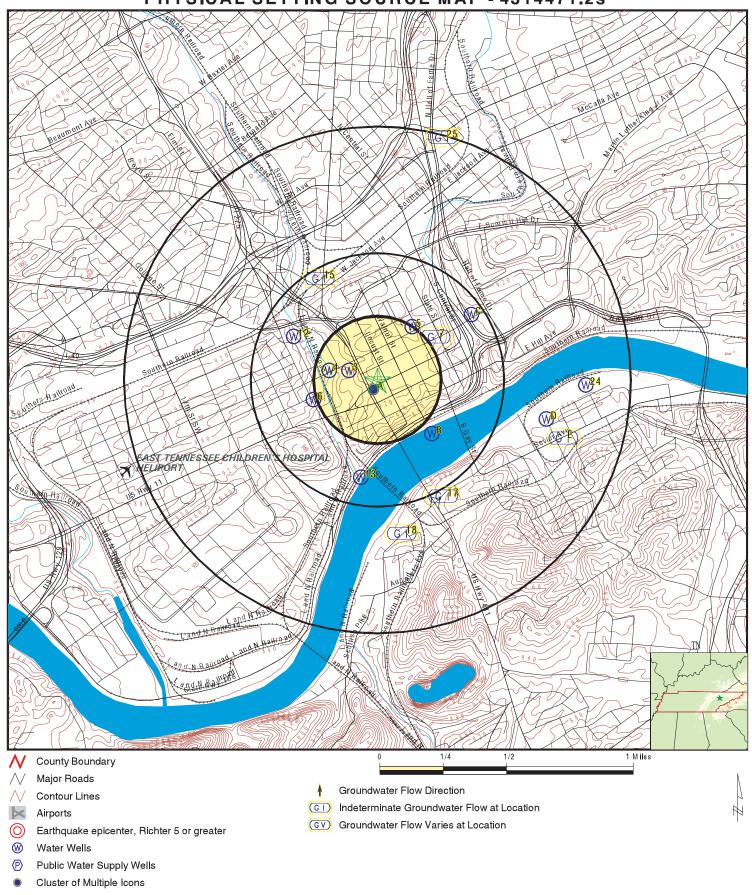
 A2
 TN0003148
 0 - 1/8 Mile South

Note: PWS System location is not always the same as well location.

STATE DATABASE WELL INFORMATION

MAP ID	WELL ID	LOCATION FROM TP
3	TN6000000070807	0 - 1/8 Mile WNW
4	TN600000072439	1/8 - 1/4 Mile West
5	TN600000072983	1/4 - 1/2 Mile NNE
6	TN600000072957	1/4 - 1/2 Mile WSW
B8	TN600000072487	1/4 - 1/2 Mile SE
B9	TN600000024162	1/4 - 1/2 Mile SE
B10	TN600000072731	1/4 - 1/2 Mile SE
B11	TN600000072648	1/4 - 1/2 Mile SE
12	TN600000072442	1/4 - 1/2 Mile WNW
13	TN6000000185428	1/4 - 1/2 Mile South
C14	TN6000000186880	1/4 - 1/2 Mile ENE
C16	TN6000000181564	1/4 - 1/2 Mile NE
D19	TN600000072976	1/2 - 1 Mile ESE
D20	TN600000072977	1/2 - 1 Mile ESE
D21	TN600000072978	1/2 - 1 Mile ESE
24	TN600000072975	1/2 - 1 Mile East

PHYSICAL SETTING SOURCE MAP - 4314471.2s



SITE NAME: Old Supreme Court Building ADDRESS: 617 Cumberland Avenue

Knoxville TN 37902 LAT/LONG: 35.9614 / 83.9205

Quantum Env. & Eng. Svcs., LLC

CLIENT: Quantum Env. & CONTACT: Alison Campbell INQUIRY#: 4314471.2s June 03, 2015 4:25 pm

DATE:

Copyright © 2015 EDR, Inc. © 2010 Tele Atlas Rel. 07/2009.

Map ID Direction Distance

Elevation Database EDR ID Number

A1 WSW 0 - 1/8 Mile

Lower

Shallow Water Depth: 5.71

Groundwater Flow: NOT REPORTED

Deep Water Depth: 46.25 Average Water Depth: Not Reported Date: 4/12/93

A2 South FRDS PWS TN0003148 0 - 1/8 Mile

Lower

Epa region: 04 State: TN

Pwsid: TN0003148

Pwsname: TVA SINGLETON STATION

City served:Not ReportedState served:TNZip served:Not ReportedFips county:47009Status:ClosedPop srvd:40

 Pwssvcconn:
 0
 Source:
 Groundwater

 Pws type:
 TNCWS
 Owner:
 Fed_Govt

Contact: TVA SINGLETON STATION

Contactor gname: Not Reported

Contact phone:Not ReportedContact address1:Not ReportedContact address2:TVA MAIL ROOMContact city:KNOXVILLEContact state:TNContact zip:37919

Activity code:

Location Information:

Name: TVA SINGLETON STATION

Pwstypcd: TNCWS Primsrccd: GW

Popserved: 40

Add1: Not Reported Add2: TVA MAIL ROOM

City: KNOXVILLE State: TN

Zip:37919Phone:Not ReportedCityserv:Not ReportedCntyserv:Not ReportedStateserv:TNZipserv:Not Reported

PWS ID: TN0003148

Date Initiated: 7706 Date Deactivated: Not Reported

PWS Name: TVA SINGLETON STATION

TVA MAIL ROOM KNOXVILLE, TN 37919

Addressee / Facility: Not Reported

Facility Latitude: 35 57 38 Facility Longitude: 083 55 14

City Served: Not Reported

Treatment Class Not Reported Population: Not Reported

Violations information not reported.

AQUIFLOW

17578

Map ID Direction Distance

Elevation Database EDR ID Number

3 WNW **TN WELLS** TN6000000070807

0 - 1/8 Mile Lower

> County nam: KNOX Well numbr: 09300015

Driller na: STANLES KNITTING MIL

Addr line1: Not Reported

License co: 152

Cmpltn dat: 17-OCT-63 Latitude: 355743 Cmpltn tot: 500 Cmpltn est: 130 0147NW2 WIts quad: Driller ta: Not Reported Longitude: 835521 Accuracy: S Casing fee: 19 Wbz: 200 Descriptio: Industrial Driller re: 1391471

TN6000000070807 Site id:

West 1/8 - 1/4 Mile **TN WELLS** TN6000000072439

Lower

Higher

KNOX County nam: Well numbr: 09301679

Driller na: WALKER TRUCKING Addr line1: WORLDS FAIR SITE

License co: 383

Cmpltn dat: 17-DEC-81 Latitude: 355743 Cmpltn tot: 197 Cmpltn est: 0 0147NW2 Wlts quad:

Driller ta: Not Reported Longitude: 835526 Accuracy: F Casing fee: 72

Wbz: 85 Descriptio: Commercial Driller re: 1393103

TN6000000072439 Site id:

NNE **TN WELLS** TN600000072983 1/4 - 1/2 Mile

TC4314471.2s Page A-9

County nam: KNOX Well numbr: 09309059

Driller na: HOTEL FARRAGUT 0-171

Addr line1: Not Reported

License co: 740

Cmpltn dat: Not Reported
Latitude: 355752
Cmpltn tot: 765
Cmpltn est: 80
Wlts quad: 0147NW3

Wits quad: 0147NW3
Driller ta: Not Reported
Longitude: 835505
Accuracy: S
Casing fee: 110
Wbz: 0
Descriptio: Industrial

Descriptio: Industrial Driller re: 1393647

Site id: TN600000072983

6 WSW TN WELLS TN600000072957

1/4 - 1/2 Mile Lower

Lower

County nam: KNOX Well numbr: 09309032

Driller na: ATLANTIC CO 0-38-38

Addr line1: Not Reported

License co: 740

Cmpltn dat: Not Reported Latitude: 355737 365 Cmpltn tot: Cmpltn est: 460 WIts quad: 0147NW2 Driller ta: Not Reported Longitude: 835530 Accuracy: S Casing fee: 100

Wbz: 0
Descriptio: Residential

Driller re: 1393621 Site id: TN600000072957

7 Shallow Water Depth: 29.95

NE Groundwater Flow: 1/4 - 1/2 Mile

Higher

Deep Water Depth: 66.02

Average Water Depth: Not Reported

Date: 5/13/94

B8
SE TN WELLS TN600000072487
1/4 - 1/2 Mile

NOT REPORTED

TC4314471.2s Page A-10

AQUIFLOW

17497

County nam: KNOX Well numbr: 09301727

Driller na: **GRISBY CONST CO** Addr line1: 3421SOUTHERLAND

License co: 264 Cmpltn dat: 05-JAN-84 Latitude: 355730 Cmpltn tot: 205 Cmpltn est: 20 Wits quad: 0147NW2

Driller ta: Not Reported Longitude: 835500 Accuracy: Not Reported Casing fee: 42 Wbz: 150

Descriptio: Other Driller re: 1393151

Site id: TN6000000072487

TN6000000024162 **TN WELLS**

1/4 - 1/2 Mile Lower

> County nam: COCKE 02901424 Well numbr: DUNHAM, PAT Driller na: Addr line1: OAK HILL License co: 115 Cmpltn dat: 28-MAY-83 Latitude: 355730 Cmpltn tot: 125 Cmpltn est: 30 WIts quad: 0182NW2 Driller ta: Not Reported Longitude: 835500 Accuracy: Not Reported Casing fee: 69

Wbz: 110 Descriptio: Residential 1340727 Driller re:

TN6000000024162 Site id:

B10 TN6000000072731

SE 1/4 - 1/2 Mile **TN WELLS** Lower

County nam: **KNOX** 09301973 Well numbr: Driller na: RULE, JACK Addr line1: **COVE POINT**

License co: 152 Cmpltn dat: 26-MAR-87 Latitude: 355730 Cmpltn tot: 350 Cmpltn est: 0147NW2 Wlts quad:

Driller ta: Not Reported Longitude: 835500 Accuracy: Not Reported

Casing fee: 0
Wbz: 135
Descriptio: Residential
Driller re: 1393395

Site id: TN600000072731

B11 SE TN WELLS TN600000072648

1/4 - 1/2 Mile Lower

County nam: KNOX Well numbr: 09301890

Driller na: SALVAGE LUMBER Addr line1: WESTERN AVE 271

 License co:
 152

 Cmpltn dat:
 16-JUN-86

 Latitude:
 355730

 Cmpltn tot:
 205

 Cmpltn est:
 0

Wits quad: 0147NW2
Driller ta: Not Reported
Longitude: 835500
Accuracy: Not Reported

Casing fee: 70
Wbz: 0
Descriptio: Monitor
Driller re: 1393312

Site id: TN600000072648

12 WNW TN WELLS TN600000072442 1/4 - 1/2 Mile

Lower

County nam: KNOX Well numbr: 09301682

Driller na: CONERGY MARKETI Addr line1: WORLD FAIR SITE

 License co:
 383

 Cmpltn dat:
 15-APR-82

 Latitude:
 355750

 Cmpltn tot:
 270

 Cmpltn est:
 0

 Wits quad :
 0147NW2

 Wits quad :
 01471W2

 Driller ta:
 Not Reported

 Longitude:
 835535

 Accuracy:
 S

 Casing fee:
 40

 Wbz:
 205

 Descriptio:
 Commercial

 Driller re:
 1393106

Site id: TN600000072442

Map ID Direction Distance

Elevation Database EDR ID Number

13 South TN WELLS TN6000000185428

1/4 - 1/2 Mile Lower

County nam: KNOX Well numbr: 20090557

Driller na: UNIVERSITY OF TENNESSEE/SORORITY SITE

Addr line1: 931 NEYLAND DR

License co: 883

 Cmpltn dat:
 22-DEC-08

 Latitude:
 355721

 Cmpltn tot:
 300

 Cmpltn est:
 0

 Wits quad :
 0147NW5

Driller ta: GEO1051 Longitude: 835518 Accuracy: Not Reported

Casing fee: 0
Wbz: 117
Descriptio: Commercial
Driller re: 1515989

Site id: TN6000000185428

C14
ENE TN WELLS TN6000000186880
1/4 - 1/2 Mile

Lower

County nam: KNOX Well numbr: 20092009

Driller na: CITY OF KNOXVILLE Addr line1: 301 E CHURCH AVE

License co: 658 31-AUG-09 Cmpltn dat: Latitude: 355753 Cmpltn tot: 42 Cmpltn est: 0 Wlts quad: 105NE3 Driller ta: GEO1225 Longitude: 835450 Accuracy: Not Reported

Casing fee: 0 Wbz: 0

Descriptio: Heat Pump Driller re: 1517119

Site id: TN6000000186880

15 Shallow Water Depth: NNW
1/4 - 1/2 Mile Groundwater Flow: Deep Water Depth:

Lower

Groundwater Flow: NOT REPORTED

Deep Water Depth: 47.66
Average Water Depth: Not Reported
Date: 12/92

TC4314471.2s Page A-13

AQUIFLOW

17485

Map ID Direction Distance

Elevation Database EDR ID Number

C16
NE
TN WELLS
TN6000000181564

1/4 - 1/2 Mile Lower

County nam: KNOX Well numbr: 20080982

Driller na: KNOXVILLE TRANSIT AUTHORITY
Addr line1: 301 EAST CHURCH STREET

License co: 581

 Cmpltn dat:
 28-FEB-08

 Latitude:
 355756

 Cmpltn tot:
 300

 Cmpltn est:
 0

 Wlts quad :
 0147NW3

Driller ta: GEO814
Longitude: 835450
Accuracy: Not Reported

Casing fee: 0 Wbz: 0

Descriptio: Commercial Driller re: 1511800

Site id: TN6000000181564

17 Shallow Water Depth: 33.31

SSE 1/2 - 1 Mile Lower

Groundwater Flow: NOT REPORTED
Deep Water Depth: 68.86

Average Water Depth: Not Reported Date: 9/11/97

18 Shallow Water Depth: 5.96

South Groundwater Flow: NOT REPORTED

1/2 - 1 Mile Lower Deep Water Depth: 11.10 Average Water Depth: Not Reported

Average Water Depth: Not Reported 3/21/95

1/2 - 1 Mile Lower

County nam: KNOX Well numbr: 09309051

Driller na: EAST TENN PACKING CO

Addr line1: Not Reported

License co: 740

Cmpltn dat: Not Reported Latitude: 355733
Cmpltn tot: 100
Cmpltn est: 0
Wlts quad: 0147NW3

AQUIFLOW

AQUIFLOW

17445

17476

Driller ta: Not Reported Longitude: 835431 S Accuracy: 0 Casing fee:

0 Wbz: Descriptio: Industrial Driller re: 1393640

Site id: TN6000000072976

D20 ESE TN6000000072977 **TN WELLS**

1/2 - 1 Mile Lower

> KNOX County nam: Well numbr: 09309052

Driller na: EAST TENN PACKING CO

Addr line1: Not Reported

License co: 740

Cmpltn dat: Not Reported Latitude: 355733 Cmpltn tot: 300 Cmpltn est: 300 Wlts quad: 0147NW3 Driller ta: Not Reported Longitude: 835431 Accuracy: S Casing fee: 44 Wbz: 200 Descriptio: Industrial Driller re: 1393641

TN6000000072977 Site id:

D21 ESE **TN WELLS** TN6000000072978

1/2 - 1 Mile Lower

> County nam: KNOX 09309053 Well numbr:

Driller na: EAST TENN PACKING CO

Addr line1: Not Reported

License co: 740

Cmpltn dat: Not Reported Latitude: 355733 Cmpltn tot: 213 Cmpltn est: 300 0147NW3 WIts quad: Driller ta: Not Reported 835431 Longitude: Accuracy: S Casing fee: 40 200

Wbz: Descriptio: Industrial Driller re: 1393642

TN6000000072978 Site id:

Map ID Direction Distance

Lower

Elevation Database EDR ID Number

Shallow Water Depth: 14.07

E22 ESE 1/2 - 1 Mile Groundwater Flow: NOT REPORTED **AQUIFLOW** 17636

Deep Water Depth: 31.32 Average Water Depth: Not Reported

Date: 3/12/98

E23 ESE Shallow Water Depth: 20.01 **AQUIFLOW** 17624 Groundwater Flow: ΝE

1/2 - 1 Mile Deep Water Depth: 45.64 Lower

Not Reported Average Water Depth: 5/98 Date:

TN WELLS TN6000000072975 East

1/2 - 1 Mile Lower

KNOX County nam:

Well numbr: Driller na: DIXIE LAUNDRY COMPANY

09309050

Addr line1: Not Reported

License co: 740

Cmpltn dat: Not Reported Latitude: 355740 Cmpltn tot: 201 Cmpltn est: 350 WIts quad: 0147NW3 Not Reported Driller ta: Longitude: 835421 Accuracy: S 22 Casing fee:

Wbz: 0 Industrial Descriptio: Driller re: 1393639

Site id: TN6000000072975

Shallow Water Depth: 29.73 NNE 1/2 - 1 Mile Higher Groundwater Flow: **NOT REPORTED** Deep Water Depth: 41.15

Average Water Depth: Not Reported Date: 3/28/96

AQUIFLOW

20671

AREA RADON INFORMATION

State Database: TN Radon

Radon Test Results

County	Total Sites	Avg	Max <4 pCi/L	4-10 pCi/L	10-20 pCi/L	20-50 pCi/L	50-100 pCi/L	>100 pCi/L
		_						
KNOX	133	4.9	87.0 87	31	13	1	1	0

Federal EPA Radon Zone for KNOX County: 1

Note: Zone 1 indoor average level > 4 pCi/L.

: Zone 2 indoor average level >= 2 pCi/L and <= 4 pCi/L.

: Zone 3 indoor average level < 2 pCi/L.

Federal Area Radon Information for KNOX COUNTY, TN

Number of sites tested: 81

Area	Average Activity	% <4 pCi/L	% 4-20 pCi/L	% >20 pCi/L
Living Area - 1st Floor Living Area - 2nd Floor	2.168 pCi/L Not Reported	86% Not Reported	14% Not Reported	0% Not Reported
Basement	3.650 pCi/L	72%	25%	2%

PHYSICAL SETTING SOURCE RECORDS SEARCHED

TOPOGRAPHIC INFORMATION

USGS 7.5' Digital Elevation Model (DEM)

Source: United States Geologic Survey

EDR acquired the USGS 7.5' Digital Elevation Model in 2002 and updated it in 2006. The 7.5 minute DEM corresponds to the USGS 1:24,000- and 1:25,000-scale topographic quadrangle maps. The DEM provides elevation data with consistent elevation units and projection.

Scanned Digital USGS 7.5' Topographic Map (DRG)

Source: United States Geologic Survey

A digital raster graphic (DRG) is a scanned image of a U.S. Geological Survey topographic map. The map images are made by scanning published paper maps on high-resolution scanners. The raster image is georeferenced and fit to the Universal Transverse Mercator (UTM) projection.

HYDROLOGIC INFORMATION

Flood Zone Data: This data, available in select counties across the country, was obtained by EDR in 2003 & 2011 from the Federal Emergency Management Agency (FEMA). Data depicts 100-year and 500-year flood zones as defined by FEMA.

NWI: National Wetlands Inventory. This data, available in select counties across the country, was obtained by EDR in 2002, 2005 and 2010 from the U.S. Fish and Wildlife Service.

State Wetlands Data: Wetlands Inventory Source: Tennessee Spatial Data Server

Telephone: 931-528-6481

HYDROGEOLOGIC INFORMATION

AQUIFLOW^R Information System

Source: EDR proprietary database of groundwater flow information

EDR has developed the AQUIFLOW Information System (AIS) to provide data on the general direction of groundwater flow at specific points. EDR has reviewed reports submitted to regulatory authorities at select sites and has extracted the date of the report, hydrogeologically determined groundwater flow direction and depth to water table information.

GEOLOGIC INFORMATION

Geologic Age and Rock Stratigraphic Unit

Source: P.G. Schruben, R.E. Arndt and W.J. Bawiec, Geology of the Conterminous U.S. at 1:2,500,000 Scale - A digital representation of the 1974 P.B. King and H.M. Beikman Map, USGS Digital Data Series DDS - 11 (1994).

STATSGO: State Soil Geographic Database

Source: Department of Agriculture, Natural Resources Conservation Services

The U.S. Department of Agriculture's (USDA) Natural Resources Conservation Service (NRCS) leads the national Conservation Soil Survey (NCSS) and is responsible for collecting, storing, maintaining and distributing soil survey information for privately owned lands in the United States. A soil map in a soil survey is a representation of soil patterns in a landscape. Soil maps for STATSGO are compiled by generalizing more detailed (SSURGO) soil survey maps.

SSURGO: Soil Survey Geographic Database

Source: Department of Agriculture, Natural Resources Conservation Services (NRCS)

Telephone: 800-672-5559

SSURGO is the most detailed level of mapping done by the Natural Resources Conservation Services, mapping scales generally range from 1:12,000 to 1:63,360. Field mapping methods using national standards are used to construct the soil maps in the Soil Survey Geographic (SSURGO) database. SSURGO digitizing duplicates the original soil survey maps. This level of mapping is designed for use by landowners, townships and county natural resource planning and management.

PHYSICAL SETTING SOURCE RECORDS SEARCHED

LOCAL / REGIONAL WATER AGENCY RECORDS

FEDERAL WATER WELLS

PWS: Public Water Systems

Source: EPA/Office of Drinking Water

Telephone: 202-564-3750

Public Water System data from the Federal Reporting Data System. A PWS is any water system which provides water to at least 25 people for at least 60 days annually. PWSs provide water from wells, rivers and other sources.

PWS ENF: Public Water Systems Violation and Enforcement Data

Source: EPA/Office of Drinking Water

Telephone: 202-564-3750

Violation and Enforcement data for Public Water Systems from the Safe Drinking Water Information System (SDWIS) after August 1995. Prior to August 1995, the data came from the Federal Reporting Data System (FRDS).

USGS Water Wells: USGS National Water Inventory System (NWIS)

This database contains descriptive information on sites where the USGS collects or has collected data on surface water and/or groundwater. The groundwater data includes information on wells, springs, and other sources of groundwater.

STATE RECORDS

County Water Wells in Tennessee

Source: Department of Environment and Conservation

Telephone: 615-532-0191

Water well locations for the entire state.

OTHER STATE DATABASE INFORMATION

RADON

State Database: TN Radon

Source: Department of Environment & Conservation

Telephone: 615-299-9725 Radon Test Results

Area Radon Information Source: USGS

Telephone: 703-356-4020

The National Radon Database has been developed by the U.S. Environmental Protection Agency

(USEPA) and is a compilation of the EPA/State Residential Radon Survey and the National Residential Radon Survey. The study covers the years 1986 - 1992. Where necessary data has been supplemented by information collected at private sources such as universities and research institutions.

EPA Radon Zones Source: EPA

Telephone: 703-356-4020

Sections 307 & 309 of IRAA directed EPA to list and identify areas of U.S. with the potential for elevated indoor

radon levels.

OTHER

Airport Landing Facilities: Private and public use landing facilities

Source: Federal Aviation Administration, 800-457-6656

Epicenters: World earthquake epicenters, Richter 5 or greater

Source: Department of Commerce, National Oceanic and Atmospheric Administration

Earthquake Fault Lines: The fault lines displayed on EDR's Topographic map are digitized quaternary faultlines, prepared in 1975 by the United State Geological Survey

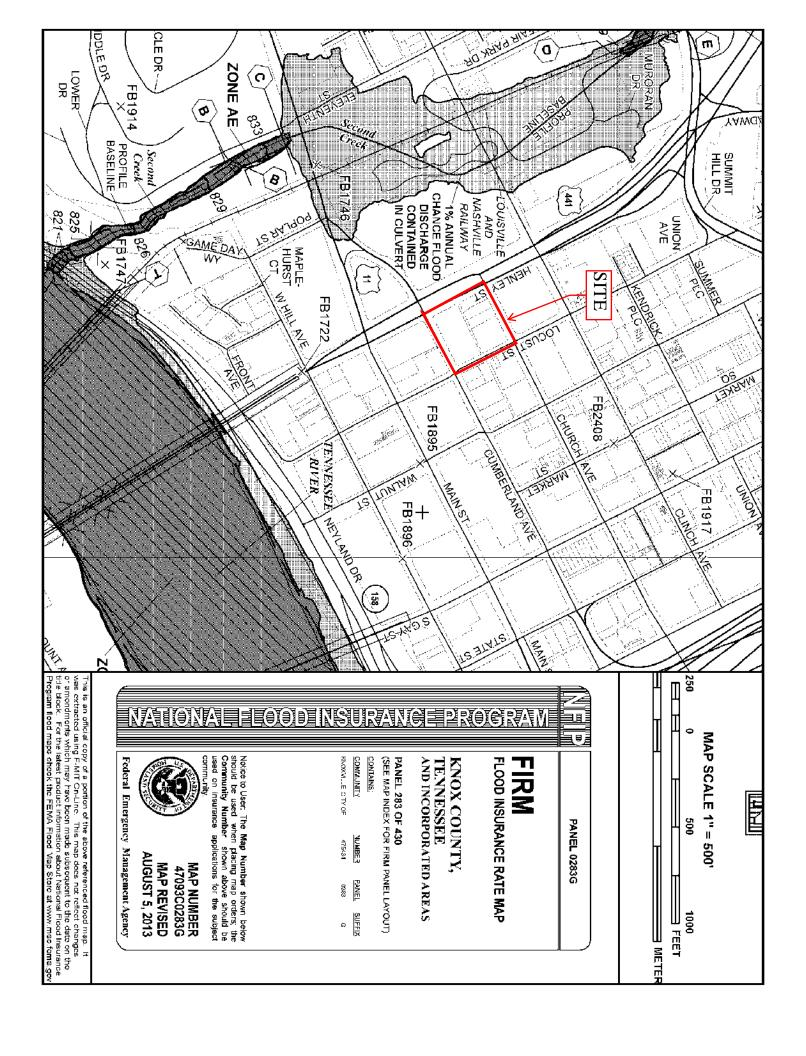
PHYSICAL SETTING SOURCE RECORDS SEARCHED

STREET AND ADDRESS INFORMATION

© 2010 Tele Atlas North America, Inc. All rights reserved. This material is proprietary and the subject of copyright protection and other intellectual property rights owned by or licensed to Tele Atlas North America, Inc. The use of this material is subject to the terms of a license agreement. You will be held liable for any unauthorized copying or disclosure of this material.

APPENDIX 14.6

FEMA FLOOD MAP AND NRCS WEB SOIL SURVEY





Web Soil Survey National Cooperative Soil Survey

MAP LEGEND



MAP INFORMATION

The soil surveys that comprise your AOI were mapped at 1:12,000.

Warning: Soil Map may not be valid at this scale.

Enlargement of maps beyond the scale of mapping can cause misunderstanding of the detail of mapping and accuracy of soil line placement. The maps do not show the small areas of contrasting

Please rely on the bar scale on each map sheet for map measurements.

soils that could have been shown at a more detailed scale.

Source of Map: Natural Resources Conservation Service Web Soil Survey URL: http://websoilsurvey.nrcs.usda.gov Coordinate System: Web Mercator (EPSG:3857)

Maps from the Web Soil Survey are based on the Web Mercator projection, which preserves direction and shape but distorts distance and area. A projection that preserves area, such as the Albers equal-area conic projection, should be used if more accurate calculations of distance or area are required.

This product is generated from the USDA-NRCS certified data as of the version date(s) listed below.

Soil Survey Area: Knox County, Tennessee Survey Area Data: Version 11, Sep 12, 2014

Soil map units are labeled (as space allows) for map scales 1:50,000 or larger.

Date(s) aerial images were photographed: Data not available.

The orthophoto or other base map on which the soil lines were compiled and digitized probably differs from the background imagery displayed on these maps. As a result, some minor shifting of map unit boundaries may be evident.

Sinkhole
Slide or Slip
Sodic Spot

Perennial Water
Rock Outcrop
Saline Spot
Sandy Spot

Severely Eroded Spot

Map Unit Legend

	Knox County, Te	nnessee (TN093)	
Map Unit Symbol	Map Unit Name	Acres in AOI	Percent of AOI
Ur	Urban land	2.6	100.0%
Totals for Area of Interest		2.6	100.0%

APPENDIX 14.7

SITE RECONNAISSANCE CHECKLIST AND INTERVIEW DOCUMENTATION

QE2 Site Reconnaissance Checklist

Inspected by:	Jessica Lindbom		Date:	6/9/2015	
Property Information:					
• •	Former State Supreme Court Building				
	Ron Laws/Bryal Bathon-Jones Lang LaSalle	e Phone #:	423-268-1825		_
· · · · · · · · · · · · · · · · · · ·	617 Cumberland Avenue				
City:	Knoxville	County:	Knox	State:	TN
Donou auto Datalla					
Property Details: Size of property:	2.20	(equare feet or acre	.c)		
		(square feet or acre Nearest Surface Water:	•	and Tannaa	ana Biyar
General Site Topography.	slopes to west and south	Nearest Surface Water.	Second Creek	and rennes	see Kivei
	Structures (if yes, list below): $^{\checkmark}$ Yes $^{\frown}$ N	# of structures:	1		
Duilding #4 Name / Jacob	Main familia	0:	60,000	Vaan builte	4054/4050
	Main facility concrete block and poured concrete	Heating Source:	68,000		
Type of construction.	(wood frame, block, steel, etc.)	Healing Source.			fuel/heating oil, etc.)
Building #2 Name/Use:	<u></u>			Year built:	
Type of construction:	(wood frame, block, steel, etc.)	Heating Source:	/- I I		for the action of the text
	(Wood frame, block, steel, etc.)		(electric, g	jas, propane,	fuel/heating oil, etc.)
Building #3 Name/Use:		Size:		Year built:	
Type of construction:		Heating Source:			
, , , , , , , , , , , , , , , , , , ,	(wood frame, block, steel, etc.)	Ü	(electric, g	as, propane,	fuel/heating oil, etc.)
Building #4 Name/Use:		Size:		Year built:	
.) po o o o o o o o o o o o o o o o o o	(wood frame, block, steel, etc.)	rioumig course.	(electric, g	as, propane,	fuel/heating oil, etc.)
Current use(s) and/or					
occupants:	currently vacant. According to Site contact,	closed at least 7 years (since 2007)		
Comments:	Minor cleaning and bug spray noted in janito	orial closets. There is a p	photo cell on th	e guard shad	ck that operates
	an emergency light after hours, otherwise th	nere is no power to the Si	te.		
Site Utilities:					
Water:	KUB	Electric:	KUB		
Sewer:	KUB	Gas:	KUB		
Solid Waste:		Other:			
		Othor			

	Project Name: Former State Supreme Court Building	Date: 5/26/2015	Site Recor
--	---	------------------------	------------

Site Observations:

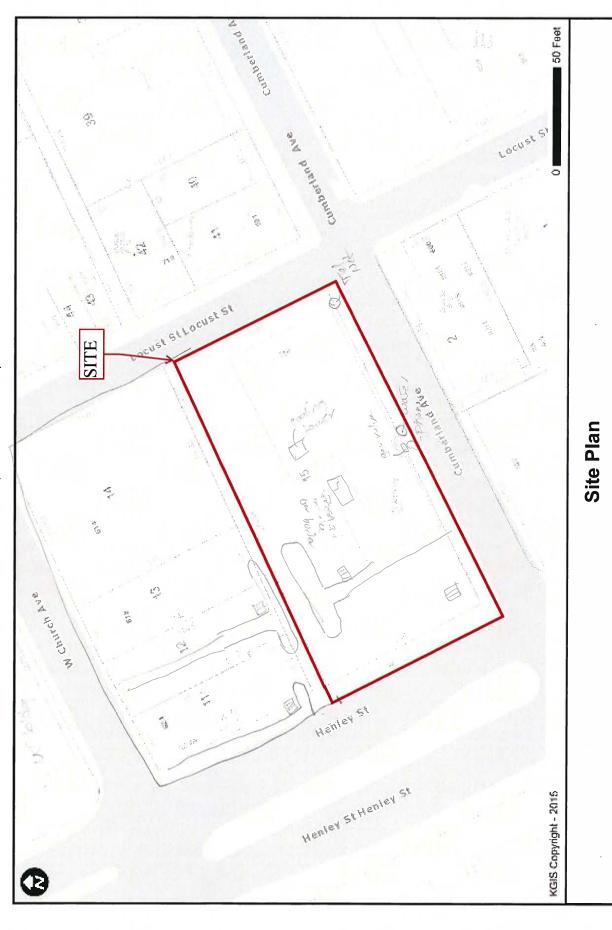
	Yes	No	N/A	Comments/Details
Interior Observations:				
Air emissions sources?	7			there is an old incinerator in the basement
Drums/UST's/AST's?	7			30-35 gallon containers of water additive
Floor drains, sumps, etc.?	7			Sump pump in the basement area
Environmentally regulated activity?		7		
Industrial/manufacturing activities?		7		
Material/ahamisal containers or starage?	7			small amounts of cleaning and bug spray. Some lubricants and freon in the
Material/chemical containers or storage? Odors?		7		elevator penthouse area
Odols?	7			
Potential PCB-containing equipment (elevator, lift, etc)?				There are elevators at the Site; but PCB containing equipment was not observed
Pools of liquid?		<u> </u>		
Potential asbestos containing materials?	<u> </u>			TSI and VFT with associated mastic stains and leaks noted on small compressors, pumps and machines in the
Stains/corrosion?	7			basement
Vent pipes, fill pipes, access ways, manholes?		7		
Visible mold?	7			
Other:				
Other:				
Other:				
Exterior Observations:				
Disturbed soil/excavation/unknown fill/mounding?		7		
Drums/UST's/AST's?	7			access port for diesel UST located adjacent to north side bay door
Environmentally regulated activity?		7		
Industrial/manufacturing activities?		7		
Material/chemical containers or storage?		7		
Odors?		7		
Pits/ponds/lagoons?		7		
Potential PCB-containing equipment (lifts, transformers [record #s], etc)?		7		
Septic system?		<u></u>		
Sinkholes or depressions?				
Solid waste disposal?		<u></u>		
Stained soil or pavement?	7			de minimus, from cars
Stressed vegetation?		7		
Surface waters? (potential wetlands?)		7		
Trash/debris/dumping?		7		
Water wells (water supply, monitoring, or other)?		7		
Water/wastewater discharges?		7		
Other:				
Other:				
Other:				
. (01)				
Comments/Other:				

Site Usage/Activities:			
one coage, touvillos.	Yes	No	Comments/Details
Agricultural/horticultural production		V	
Airport		7	
Analytical testing laboratory		V	
Asphalt or concrete plant		<u> </u>	
Chemical manufacturing		<u> </u>	
Drycleaning facility		7	
Explosives manufacturing/storage		4	
Foundry/casting operation		7	
Freight terminal		7	
Gasoline station/convenience store		7	
Hazardous waste transportation/storage/disposal			
Herbicide/pesticide manufacturing/storage		7	
Incineration furnace or other air emissions		7	
Ink/dye/paint manufacturing or use		7	
Junk/scrap yard		<u> </u>	
Landfill		7	
Livestock feed lot		7	
Machine shop		7	
Metal plating/finishing		7	
Metal fabrication/production		7	
Military base		7	
Mining		7	
Motor vehicle repair/maintenance		7	
Oil & gas exploration/production/refining		7	
Paper manufacturing		7	
Pharmaceutical production		7	
Photochemical laboratory		7	
Plastic fabrication/manufacturing		7	
Power plant		7	
Printing industry		7	
Railroad yard		7	
Recycling		4	
Textile/leather manufacturing		- V	
Vehicle/equipment degreasing/washing		7	
Waste treatment		7	
Wood preservation/finishing		7	
Other:			
Other:			
Other:			
Comments/Other:			

Date: 6/9/2015 Site Recon

Project Name: Former State Supreme Court Building

6/8/2015



KGIS - 606 Main St - Suite 150 - Knoxville, TN 37902 - www.kgis.org

Printed: 6/3/2015 at 2:07 PM

Disclaimer: KGIS makes no representation or warranty as to the accuracy of this map and its information nor to its fitness for use. Any user of this map product accepts the same AS IS,WITH ALL FAULTS, and assumes all responsibility for the use thereof, and futher covenants and agrees to hold KGIS harmless from any and all damage, loss, or liability arising from any use of this map product.

Owner Contact: Bryan Bathon Phone #: 865-617-1587	Date/Time of Contact: 6/9/2015 Method of Contact: in person			-						
Site Contact:	Date/Time of Contact:			-						
Title:	Years with Company:				_					
Phone #:						-				
Other Contact:	Date/Time of Contact:					_				
Title:	Years with Company:					_				
Phone #:	Method of Contact:					-				
Public Official: City of Knoxville Fire Department					_					
Title: David Bokenkamp	Years with Dept:					-				
Phone #:					=					
Public Official:	Date/Time of Contact:				-					
Title:Phone #:		Years w	ontact:				-			
Filone #		ietiloù oi	Contact.				-			
Known Concerns / Current or Previous Activities:	Owner Site Contact Other				Public	Official	Public Official			
	Yes	No	Yes	No	Yes	No	Yes	No	Yes	No
Drums/UST's/AST's?	V						n/a	n/a	n/a	n/a
Environmental liens?		V					n/a	n/a	n/a	n/a
Use of hazardous substances or petroleum products?		V					n/a	n/a	n/a	n/a
Environmentally regulated activity or permits?		V					n/a	n/a	n/a	n/a
Environmental concerns?		V					n/a	n/a	n/a	n/a
Floor drains, sumps, etc.?		V					n/a	n/a	n/a	n/a
Industrial/manufacturing activities?		V					n/a	n/a	n/a	n/a
Knowledge of current or previous site uses?		✓					n/a	n/a	n/a	n/a
Material/chemical containers or storage?	~						n/a	n/a	n/a	n/a
Pits/ponds/lagoons?		V					n/a	n/a	n/a	n/a
Potential asbestos containing materials?	✓						n/a	n/a	n/a	n/a
Potential PCB-containing equipment (lifts, transformers, etc)?		৲					n/a	n/a	n/a	n/a
Previous soil/water sampling or environmental reports?		V					n/a	n/a	n/a	n/a
Septic system?		V					n/a	n/a	n/a	n/a
Trash/debris/dumping?		V					n/a	n/a	n/a	n/a
Water wells (water supply, monitoring, or other)?		V					n/a	n/a	n/a	n/a
Water/wastewater discharges?		7					n/a	n/a	n/a	n/a
When was Site first developed?	7						n/a	n/a	n/a	n/a
Other:							n/a	n/a	n/a	n/a
Other:							n/a	n/a	n/a	n/a
Public Official: Public records regarding the Site?	n/a	n/a	n/a	n/a	n/a	n/a				
Public Official: Environmental concerns?	n/a n/a n/a n/a n/a n/a									

APPENDIX 14.8

SPECIAL CONTRACTUAL CONDITIONS BETWEEN USER AND ENVIRONMENTAL PROFESSIONAL

No special contractual conditions exist between the User and the Environmental Professional beyond the standard contract.

APPENDIX 14.9

QUALIFICATION(S) OF THE ENVIRONMENTAL PROFESSIONAL(S)

Jessica Lindbom QUANTUM ENVIRONMENTAL & ENGINEERING SERVICES, LLC Senior Environmental Technologist

Years in Environmental Services - 27 Years with Company - 7

EDUCATION:

B.S., Biology and Marine Science, University of Alabama, Tuscaloosa, Alabama 1988

REGISTRATIONS:

Asbestos Inspector, Tennessee, A-1-58301-8464 Lead Based Paint, Inspector - Tennessee, TNLBP2010-2277-4483I

OTHER PROFESSIONAL QUALIFICATIONS:

40 hour OSHA Hazardous Waste Operations Training, Hazardous Waste Site Sampling, Radiation Worker Training, Radiological Response Team Member, ASTM E1527-97 Standard Practice for Environmental Site Assessments, Wetland Identification and Delineation, Water Quality Standards, Habitat Assessment and Rapid Bioassessment Protocols

EMPLOYMENT HISTORY:

Quantum Environmental & Engineering Services, LLC	2009 – Present	Sr. Environmental Technologist
Terracon Consultants, Inc, Nashville, TN	1999 – 2009	Project Manager/Biologist
ATC Associates, Inc., Nashville, TN	1996 – 1999	Project Manager/Biologist
TDEC/Dept. of Energy Oversight, Oak Ridge, TN	1991 – 1986	Supervisor, Division of Environmental Monitoring
Fulton County Env. Health Dept, Atlanta, GA	1989 – 1991	Environmental Specialist
Newfound Harbor Marine Institute, Big Pine Key, FL	1989	Instructor

RELEVANT EXPERIENCE:

Ms. Lindbom has provided consulting services for a variety of clients from the private and public sectors including Fortune 500 retail corporations, petroleum distributors, local and state government, nationwide assisted living facilities, national banking, financing, communication, and mining corporations. These services included project management, and/or surveys with Phase I/Phase II ESAs, asbestos and lead inspections, air quality assessments, lead-based paint, and radon testing. Ms. Lindbom is also trained in and has provided consulting services for wetland determinations and/or delineations, threatened and endangered species surveys and NEPA Environmental Assessments and reviews.

While working for the State of Tennessee, she supervised a staff of five environmental specialists in environmental sampling and compliance monitoring on the Department of Energy (DOE), Oak Ridge Reservation. During that time she also served as a statewide technical program specialist, providing consultative or educational services in the area of sampling, methodologies, or development of programs. She supervised and participated in performing environmental risk studies of pollution and its effects; developed standards and prepared reports of findings submitted to the DOE and the public.

Helen S. Hennon, P.E. QUANTUM ENVIRONMENTAL & ENGINEERING SERVICES, LLC Senior Project Manager

Years in Environmental Services 21 Years with Company 10

EDUCATION:

M.S., Environmental Engineering, University of Tennessee, Knoxville, 1994 B.S., Civil Engineering, Tennessee Technological University, Cookeville, 1992

EMPLOYMENT HISTORY:

Quantum Environmental & Engineering Services, 2003- Present, Principal
Environmental Systems Corporation, 1993 – 2003, Director of Government Services/Senior Engineer
Environmental Engineer, State of Tennessee, TDEC, Air Pollution Control Board Member 2003
Waste Management Research & Education Institute, University of Tennessee, 1992-1993, Graduate
Research Assistant

Tysinger, Hampton & Partners Civil and Environmental Engineering, Civil/Environmental Engineer

REGISTRATIONS:

Registered Professional Engineer, Tennessee (00103423)

SPECIAL QUALIFICATIONS:

TDEC Air Pollution Control Board Member, Representing the Professional Engineering Societies 40-Hour OSHA Hazardous Waste Operations Training HUD Training for NEPA work

REVELANT EXPERIENCE:

Ms. Hennon worked her way from Engineering Intern to Principal at QE2 and its predecessor company ESC over the course of 15 years. She leads the Environmental Services group and she is an expert in many different technical areas, including the National Environmental Policy Act, hazardous materials assessments and abatement, permitting (air, water, natural resources impacts, and waste permitting) demolition design, fueling system design and regulatory criteria.

Ms. Hennon is a member of the State of Tennessee Air Pollution Control Board and has served in that capacity since 2006. Important regulatory decisions and laws related to air pollution control are made by that Board. Ms. Hennon oversees the environmental staff and provides final review for most environmental documents, including all NEPA driven documents. She interacts with clients, and represents them at public meetings and forums. Ms. Hennon also conducts project work, and her technical expertise encompasses areas such as environmental assessments and categorical exclusions for NEPA driven projects; Phase I Environmental Site Assessments; hazardous materials such as asbestos lead, ozone depleting substances, lead, mercury, and others; hazardous chemical storage management; USTs and ASTs; corrective action plan design and implementation; environmental regulatory compliance audits; SPCC planning; air permitting; Aquatic Resource Alteration Permitting and USACE 401 Water Quality Certifications; landfill leachate and environmental investigations; public relations related to environmental issues, NPDES permitting, and environmental related design and construction.

APPENDIX 14.10 USER QUESTIONNAIRE

USER QUESTIONNAIRE

In order to qualify for one of the Landowner Liability Protections (LLPs) offered by the Small Business Liability Relief and Brownfields Revitalization Act of 2001 (the "Brownfields Amendments"), the USER must provide the following information (if available) to the environmental professional. Failure to provide this information could result in a determination that "all appropriate inquiry" is not complete.

Com	(please print)	Date: <u>June 11, 2015</u>
	lain your relation/involvement in this transaction	: <u>Purchaser's representative</u> (Example: purchaser, owner, etc.)
	E INFORMATION Name: <u>Former State Supreme Court Site</u> Current	t Uras Wasant
Site	trame. Former State Supreme Court Site Current	t Ose. <u>vacant</u>
Addı	ress: 719 Locust St, 617 Cumberland Avenue, xville State: TN	0 W. Church, 614, 618, 624 W. Church, City:
	ude map, if available, showing property boundaries -	- See attached maps)
Size <u>build</u>	of property: <u>1.97 AC</u> Structures: <u>Office and coulling; buildings were constructed in 1952-5953; the</u>	rthouse building = 36,375' sq. and 52,776' sq. office rest of the lot, more than half, is surface parking.
	(acres)	(size, use, year built)
Site (Contact: <u>Bob Whetsel (Director of Redevelopment</u> (indicate relation to user)	t, City of Knoxville) Contact Phone #: 865-215-2543
Own	er Name: State of Tennessee (Mr. Ron Coulter)	Contact Phone #: <u>615-232-1175</u>
Occu	ipants Name: N/A	the state of the s
Occu	ipants Name:	_ Contact Phone #:
Occu	ipants Name:	_ Contact Phone #:
<u>rede</u> v	on for Phase I ESA: The City of Knoxville velopment. nples: sale, purchase, or refinance of property; purch	e is interested in purchasing the property for passe of business; lease of property, etc.)
1.	Environmental cleanup liens that are filed or real Are you aware of any environmental clean recorded under federal, tribal, state or local lands	nup liens against the property that are filed or
	Explain/comment: I am not aware of any envi	ronmental cleanup liens on the property.
2.	a registry (40 CFR 312.26). Are you aware of any AULs, such as en	

USER QUESTIONNAIRE (continued)

business.	
Explain/co	mment: I do not have any specialized knowledge or experience on the proper
Relationshij	o of the purchase price to the fair market value of the property if it we ted (40 CFR 312.29).
Does the p	urchase price being paid for this property reasonably reflect the fair market very? X YES NO
	clude that there is a difference, have you considered whether the lower purchase contamination is known or believed to be present at the property? NO
	nment: The city is negotiating with the State of Tennessee regarding the pu
Explain/con	
Explain/con	nment: The city is negotiating with the State of Tennessee regarding the pu
Explain/con price of the Commonly Are you aw that would	property given the likely presence of recognized environmental conditions. known or reasonably ascertainable information about the property (40 CFR 312) are of commonly known or reasonably ascertainable information about the property help the environmental professional to identify conditions indicative of release
Explain/con price of the Commonly Are you aw that would threatened a.	property given the likely presence of recognized environmental conditions. known or reasonably ascertainable information about the property (40 CFR 312) are of commonly known or reasonably ascertainable information about the property help the environmental professional to identify conditions indicative of releases? For example, as user, Do you know of past uses of the property?XYESNO
Explain/con price of the Commonly Are you aw that would threatened a.	property given the likely presence of recognized environmental conditions. known or reasonably ascertainable information about the property (40 CFR 312 are of commonly known or reasonably ascertainable information about the property help the environmental professional to identify conditions indicative of releases? For example, as user, Do you know of past uses of the property?XYESNO Do you know of specific chemicals that are present or once were present
Explain/con price of the Commonly Are you aw that would threatened a. b.	property given the likely presence of recognized environmental conditions. Known or reasonably ascertainable information about the property (40 CFR 312) are of commonly known or reasonably ascertainable information about the property help the environmental professional to identify conditions indicative of releases? For example, as user, Do you know of past uses of the property?XYESNO Do you know of specific chemicals that are present or once were present property?YESX_NO Do you know of spills or other chemical releases that have taken place
Explain/conprice of the Commonly Are you aw that would threatened a. b.	property given the likely presence of recognized environmental conditions. Known or reasonably ascertainable information about the property (40 CFR 312) are of commonly known or reasonably ascertainable information about the property help the environmental professional to identify conditions indicative of releases? For example, as user, Do you know of past uses of the property?XYESNO Do you know of specific chemicals that are present or once were present property?YESXNO

USER QUESTIONNAIRE (continued)

	The degree of obviousness of the presence or likely presence of contamination at the property, the ability to detect the contamination by appropriate investigation (40 CFR 312.31). As the user of this ESA, based on your knowledge and experience related to the property
	there any obvious indicators that point to the presence or likely presence of contaminatio the property? X YES NO
]	Explain/comment on any YES answer: A screening was performed by QE2 at the reques
<u>t</u>	he state to determine the presence of asbestos-containing materials, lead-based paint, and or
1	nazardous materials at this site and a copy of that screening report was provided to the City.
A	Sitle Records. As the user of this ESA, do you have any title records for the property? YESX] If yes, please submit.
I	Explain/comment: (Please list known previous owners) It is our understanding that T
<u>r</u>	
<u>r</u> -	lease provide the names of all other parties who will rely on the Phase I ESA.
<u>r</u>	lease provide the names of all other parties who will rely on the Phase I ESA.
<u>r</u> - P	lease provide the names of all other parties who will rely on the Phase I ESA.
<u>r</u> - P <u>F</u>	lease provide the names of all other parties who will rely on the Phase I ESA. Future developers/responsive applicants to the city's request for proposals or qualificationay rely on the Phase I ESA.
<u>r</u> - P <u>F</u> -	Suture developers/responsive applicants to the city's request for proposals or qualificational nay rely on the Phase I ESA. Clease provide a Scope of Services desired for the Phase I ESA (i.e. beyond the scope of the AS)

APPENDIX 14.11 ADDITIONAL INFORMATION



Envirofacts

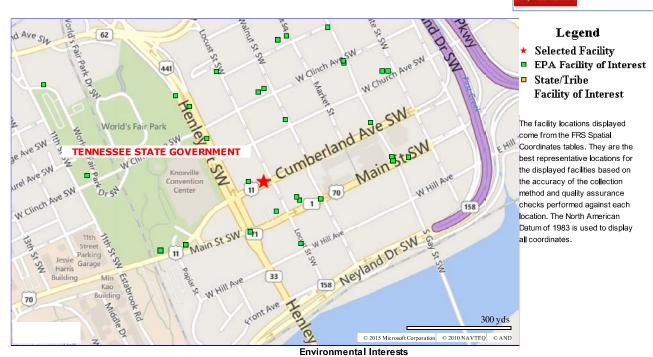
FRS Facility Detail Report



TENNESSEE STATE GOVERNMENT

617 CUMBERLAND AVENUE KNOXV LLE, TN 37902-2518 EPA Registry Id: 110020797280 Facilty Registry Service Links

- FRS Facility Query
- FRS EZ Search
- Organization Search
- FRS Physical Data Model FRS Geospatial Model
- Contact Us
- Facility Registry Service (FRS) Home



Information System	System Facility Name	Information System Id/Report Link	Environmental Interest Type	Data Source	Last Updated Date	Supplemental Environmental Interests:
AIR QUALITY SYSTEM		14696	AIR MONITORING SITE	AQS SITES TRANSACTION		

Additional EPA Reports: MyEnvironment Site Demographics Facility Coordinates Viewer Environmental Justice Map Viewer Watershed Report

Query executed on: JUN-11-2015

Standard Industrial Classification Codes (SIC)

No SIC Codes returned. **Facility Codes and Flags**

EPA Region:	04
<u>Duns Number:</u>	
Congressional District Number:	02
Legislative District Number:	
HUC Code/Watershed:	06010201 / WATTS BAR LAKE
US Mexico Border Indicator:	
Federal Facility:	
Tribal Land:	NO

Alternative Names

No Alternative Names returned.

Organizations

No Organizations returned.

National Industry Classification System Codes (NAICS)

No NAICS Codes returned.

Facility Mailing Addresses

No Facility Mailing Addresses returned.

Contacts

No Contacts returned.



Knoxville Fire Department Fire Prevention BureauAssistant Chief Danny Beeler
Fire Marshal

June 17, 2015

Jessica Lindbom QE2 126 Dante Road Knoxville, TN 37918

Via Email

RE: Site Assessment Request

Dear Ms. Lindbom,

Per your request on 6/16/15, a site assessment was conducted on 6/17/15 for the property addressed as 617 Cumberland Avenue in Knoxville TN. A search of our records resulted in the following information:

Aboveground Tank Permits: No permits on file **Underground Tank Permits:** No permits on file **Hazardous Materials Response:** None listed

Fire Response: None listed

David Bakenkanp

Outstanding Fire Code Violations: None listed – Being a Federal building, the State has the

jurisdiction to conduct inspections, not the City of Knoxville.

Should you have any questions or concerns about the results of this site assessment, please contact me at 865.215.2283.

Sincerely,

David Bokenkamp

Office Assistant II