

N. Central St. & W. Jackson Ave. Streetscape Projects

October 13, 2016



Meeting Overview



North Central Street

City of Knoxville

- History & Vision
- Plan
- Timing

KUB

- Project Area
- Overview
- Schedule
- Communications

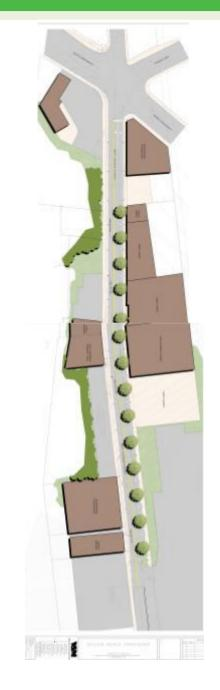
West Jackson Avenue

KUB

- Project Area
- Overview
- Schedule
- Communications
- City of Knoxville
 - History & Vision
 - Plan

Timing

Questions and answers for both projects will be conducted at the end of the meeting – please write down your thoughts on the comment cards provided.



North Central Street Project History



STATE OF TENNESSEE DEPARTMENT OF TRANSPORTATION ENVIRONMENTAL DIVISION SUITS 900 - JAMES K. POLK BULCING 505 DEADERICK STREET NASHVILLE TENNESSEE 87248-0334 (615)741-3655

D-List Categorical Exclusion

Mem oran dum

- ⁶: Ms. Leigh Ann Tribble Environmental Program Engineer Federal Highway Administration- Tennessee Division 404 BNA Drive, Sute 508 Nashville, Tennessee 37217
- From: Mrs. Ann Andrews Transportation Manager 2 Tennessee Department of Transportation Environmental Documentation Office James K. Polk Building, Suite 900 505 Deaderick Street Nastiville, Tennessee 37243-7120
- Date: 07/31/2014

Project Information Roufe: North Central Street Road Diet and Streetscape Project Project Termini: North Central Street, From Woodland Avenue to Depot Street in Knoxville City/TownCounty: City of Knoxville/Knox/County MPORPO/TPO Arear: Knoxville/Knox County TPO PE# Right-of-Way

| Federal | STP-M-9109(153) | NIA | STP-M-9109(153) |
|---------|-----------------|-----|-----------------|
| State | 47LPLM-F0-080 | NIA | 47LPLM-F 3-082 |
| | | | |

Project Planning

- The project is in an MPO/TPO—The relevant Transportation Improvement Program (TIP) page is included in the attachment.
- The project is in an RPO—The relevant State Transportation Improvement Program (STIP) page is included in the attachment.

D-List Categorical Exclusion-Ver. 3-2013

PIN# 115003.00

2008-2011

Planning studies and priorities

2011

- Submitted N. Central to Transportation
 Improvement Program
- Received approval from TDOT to start Environmental Process

2012

- Submitted Purpose & Need letter
- 2014
 - Received D-list categorical exclusion from TDOT FHWA

North Central Street Project History

2015


Completed Preliminary Engineering

2016

- Received TDOT ROW approval
- Preparing bid documents

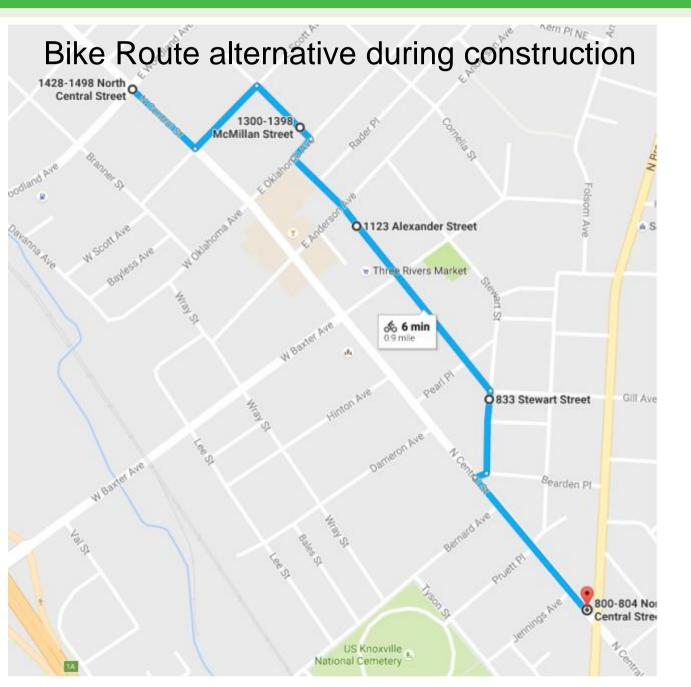
Concurrently

- Designed the 200 block of N. Central and 5th Avenue changes
- Project is currently out for bid



Intersection of 5th Avenue and N. Central Street

North Central Street Project Area



Project starts north of Old City

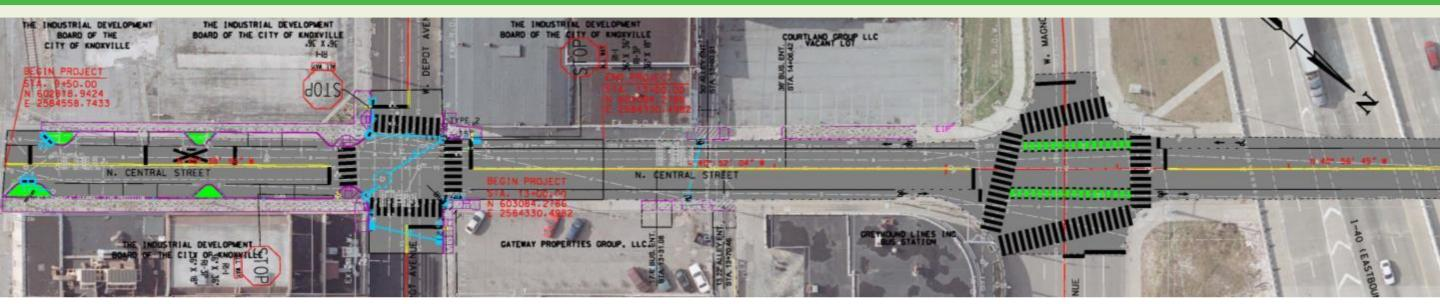
200 block – near White Lily Flats



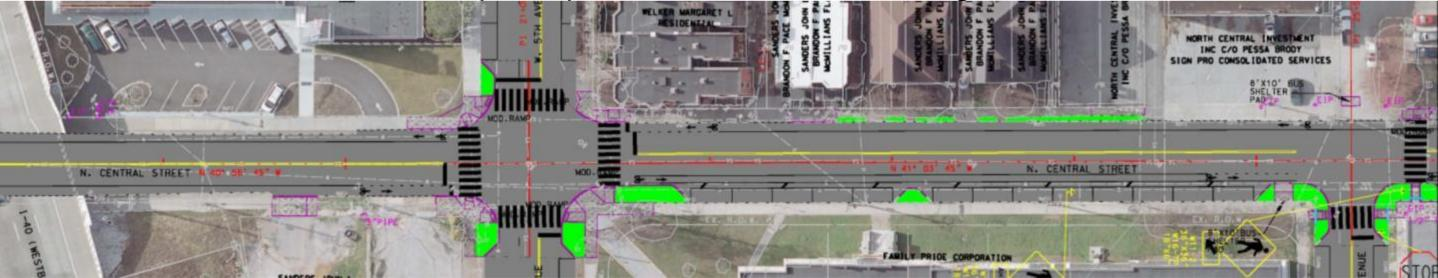
Project ends at Woodland AvenueJust north of Happy Holler



North Central Street Plan

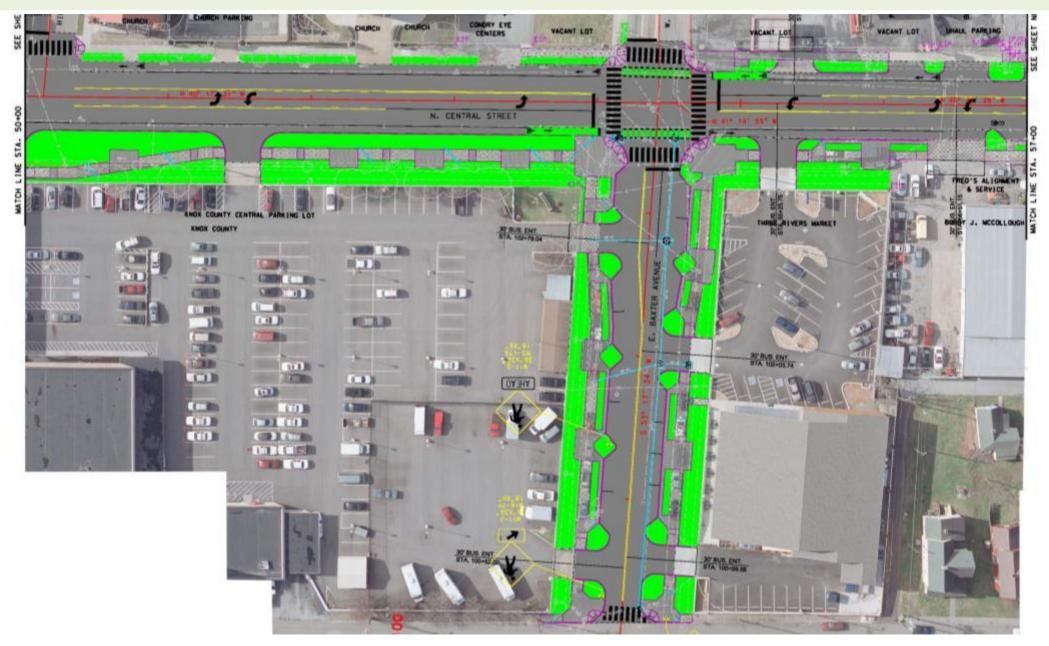


Example of plans from RR tracks to Magnolia



Example of plans from 5th Avenue to Emory Place

North Central Street Plan



Linear park space at Baxter Avenue and Central Street

North Central Street Timing





Fall 2016

200 Block and TDOT contract out for bids

Winter 2017

- Start construction
- Construction sequencing lowest areas first
- Estimated completion 15 months

Fall 2018

Landscape installation


Streetscapes Utilities Projects

October 13, 2016



North Central Street Project Area

- 12-block section of North Central Street
 - Beginning in Old City just north of railroad tracks (Depot Ave.) and progressing north to Woodland Avenue
- Short section of Fifth Avenue
 - Between Lamar Street and Williams Street



North Central Street Project Overview



8,800 feet of water main

- 26 fire hydrants
- 131 customer service line connections
- Isolated gas main relocationsKUB Cost: \$1.85 million

North Central Street Traffic Impacts

- Block-to-Block construction
- Entire length of North Central not impacted at once
- Lane and sidewalk closures in immediate work zone
- Southbound detour Depot Avenue to Fifth Avenue
- At least one lane each direction north of Fifth Avenue
- Ingress/egress maintained to businesses, offices, and parking areas


North Central Street Project Schedule

- Construction to begin in late October 2016
- Utility project completion by June 2017
- City Streetscapes project will begin early 2017



West Jackson Avenue Project Overview

- 1,000 feet of natural gas main
 - 5 service line connections
- 950 feet of water main
 - 5 fire hydrants
 - 9 service line connections
- 502 feet of sewer main
 - 3 manholes and service line connections
- KUB Cost: \$580,000



West Jackson Avenue Traffic Impacts

- KUB will coordinate maintaining ingress/egress to businesses, offices, and parking areas
- Through traffic road closure for the duration of construction
- At least one sidewalk will remain open at all times to provide customer access to businesses

West Jackson Avenue Project Schedule

- Construction to begin in early November 2016
- Utility project completion by April 2017
- City Streetscapes project will begin after completion of utility project

Project Communications

Dedicated KUB Customer Support Contacts

- Matt Reagan (North Central Street)
- Massamba Fall (West Jackson Ave.)
- Project Blog
 - www.kub.org
- Social Media
 - Facebook
 - Twitter

| | Replacement Project | | | |
|-----|---|---|--|--|
| / | Project | Project Information Sheet and Map | | |
| э.) | West Jackson Avenue Streetscapes Utility Relocation Project | | | |
| | Project Information Sheet and M | lap | al United Methodis Entrance) Third Avenue | |
| | Project Area | Last spikes on 12/5/16 | ille, TN 37917 | |
| | Floglect Artes Floglect Artes<td>Public Meeting City of Knoxville and KUB Officials Date: Thursday, October 13 Time: 5:30 p.m. Center and Standard Standard Standard Center Than Standard Standard Center Than Standard Standard Center Than Standar</td><td> Project Con Eusion Project Con Current Carrent</td> | Public Meeting City of Knoxville and KUB Officials Date: Thursday, October 13 Time: 5:30 p.m. Center and Standard Standard Standard Center Than Standard Standard Center Than Standard Standard Center Than Standar | Project Con Eusion Project Con Current Carrent | |

Projects Map


cial Media - key updates and information about the project posted on

North Central Street

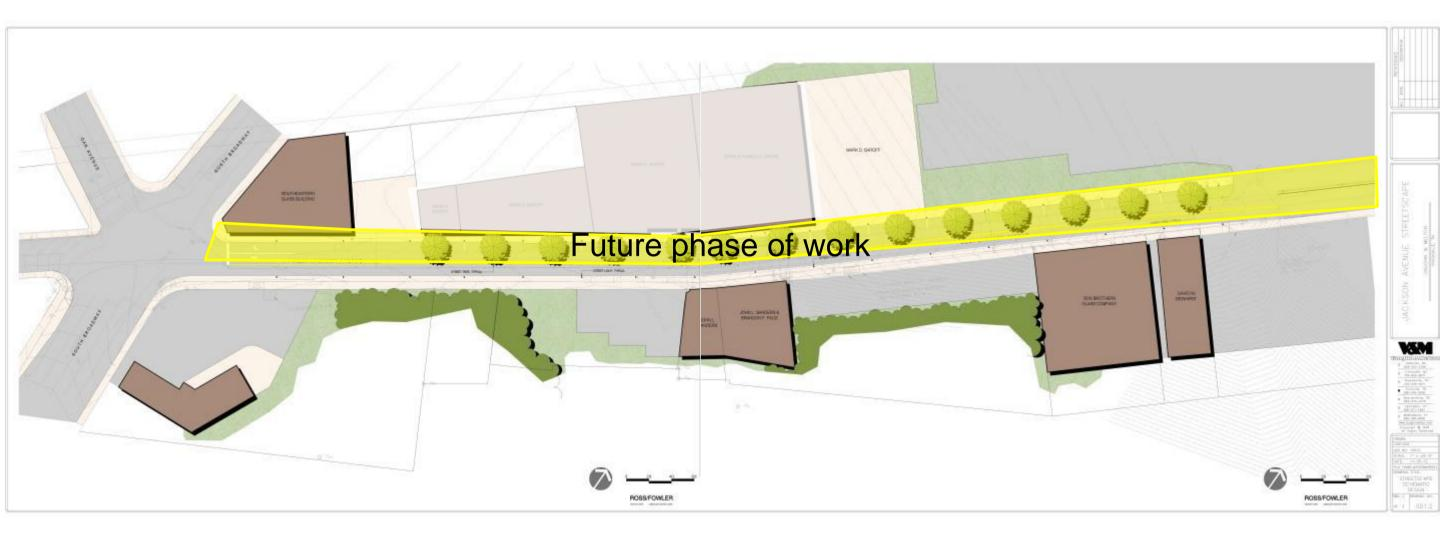
www.kub.org for more detai about the Century II program

West Jackson Avenue History

High Priority Project Funding (TDOT) over 5 years at 20%, start 2005
 Previously known as Upper Second Creek/Old City Greenway
 Goal: provide pedestrian connectivity and encourage redevelopment



West Jackson Avenue Vision



West Jackson Avenue Plan

Section facing east

Work to be conducted on the south side of the street

 North side of the street to be addressed in the future



WEST JACKSON AVENUE STREETSCAPE SECTION

West Jackson Avenue Timing

Fall 2016

- Bid Streetscape Project
- Spring 2017
 - Start construction
 - Estimated completion early 2018



Questions & Answers

For more information, please visit our websites: <u>www.knoxvilletn.gov/redevelopment</u> <u>www.knoxvilletn.gov/engineering</u> <u>www.kub.org</u>

